12.1	INFORMATION BULLETIN	
12.1		

Attachments:

- s: 1. Unconfirmed Minutes Children and Young People Advisory Group (CYPAG) 8 February 2023
  - 2. Unconfirmed Minutes Arts Advisory Group 22 February 2023
  - 3. Statistics for Development Services Applications as at the end of March 2023 will be uploaded for the Council Meeting
  - 4. Register of Legal Action and Prosecutions Monthly Confidential
  - 5. Register of State Administrative Tribunal (SAT) Appeals Progress report as at 17 March 2023
  - 6. Register of Applications Referred to the Metro Inner-North Joint Development Assessment Panel - Current
  - 7. Register of Applications Referred to the Design Review Panel Current
  - 8. Register of Petitions Progress Report March 2023
  - 9. Register of Notices of Motion Progress Report March 2023
  - 10. Register of Reports to be Actioned Progress Report March 2023
  - 11. Council Workshop Items since 1 March 2023
  - 12. Council Meeting Statistics
  - 13. Council Briefing Notes 7 March 2023

#### **RECOMMENDATION:**

That Council RECEIVES the Information Bulletin dated March 2023.

CITY OF VINCENT

## MINUTES CHILDREN AND YOUNG PEOPLE ADVISORY GROUP

#### Wednesday 8 February 2023 at 6pm

#### Venue: City of Vincent Administration (Committee Room)

City of Vincent Councillors: Cr Alex Castle (Chair) (AC) Cr Ron Alexander (RA)

Community Representatives: Nicci Salley (NS) Shari Stockdale (SS)

City of Vincent Officers: Lisa Williams - Manager Marketing and Partnerships (LW) Courtney Aylett - Community Development Advisor (CA)

Guests Sal Cleveray – Freedom Centre Harry Clark - YMCA HQ

#### Welcome / Declaration of Opening 1.

The Chairperson opened the meeting at 6.04pm and delivered the Acknowledgment of Country.

#### 2. Apologies

Daniel Langlands Fiona Buswell-Smith Maria Daniele Suzanne Lawrence Sal Cleveray arrived late (6:30pm due to YACWA Board Meeting) Shari Stockdale left early (6:45pm)

HC provided introduction to the group as the new Youth Services Manager at The Y. Harry worked for the City of Gosnells Youth Services for 10 years and worked for Skateboarding Australia and Skateboarding WA.

#### 3. **Confirmation of Previous Minutes**

AC confirmed the minutes from the 12 October 2022 meeting.

#### Business 4.

#### 4.1 Youth Action Plan 2023 - 2026 Consultation

CA advised that consultation of the YAP actions and deliverables commenced on January 26. Posters, postcards, and corflutes had been placed around the community with discussions held at the Youth at Risk Network meeting with youth service providers taking marketing collateral for display in their spaces. Information has been distributed to 32 key youth stakeholders and pop-up community information sessions were scheduled throughout the month of February. Further information on the consultation and pop-up opportunities can be found here. CA advised that there hasn't been much feedback received yet. Consultation closes February 27.

NS asked whether copies of the YAP are being provided to young people and whether there has been any engagement with students from North Metro TAFE. CA advised that copies of the revised actions and deliverables are being taken to pop ups and community workshops and that signage had been put up at North





Metro TAFE and a pop-up stand was scheduled for February 23. Boom Radio has promoted the YAP and has also placed information on their social media accounts.

CA advised that the next stage of the process will be presenting the outcomes of the consultation to Council which is anticipated to be in March.

## ACTION: CA to meet with Boom Radio and get information on their reach and potential to assist with promotion of events and opportunities for young people.

#### 4.2 Update of Recent Youth Programs and Initiatives

#### December CYPAG Update

CA commented that she had sent a newsletter update in December to the group and checked if there were any questions / comments regarding items from the newsletter.

NS asked about the figures from the Young Makers Christmas Market. CA advised that there were 68 stalls, 53% of which were City of Vincent residents, and the majority of stallholders were aged 8-15. AC and CA commented that the new location of the market was very successful catering for additional stalls and a more accessible location.

NS asked if information from youth service providers was available at the event. CA advised that there were not brochures from at risk youth service organisations as the target cohort for the event was young. CA did advise that the Y attended the event, delivering activities for young people to participate in including badge making and pot plant painting / potting. The Y's presence was a great success. NS recognised that events provided a good opportunity to promote services available for young people across the City.

## ACTION: CA to investigate incorporating youth service information into events that target young people 15-25.

## ACTION: CA to continue to prioritise local youth organisations in delivering activities at youth targeted events.

#### January Barista Courses

HC advised that The Y HQ ran three barista courses over the school holidays. The courses were run at Leaf Bean Machine in Bibra Lake with most participants transported from HQ. 30 young people registered for the workshop, however only 20 participants attended. There was a waitlist for the course. HC advised that the facilitators and facility were great and the feedback from participants was positive.

AC recognised that as these courses are free it is easy for participants to book and not attend. AC asked if there was any potential for a nominal workshop fee to be applicable to ascertain a level of commitment from participants and suggested a low-cost fee of around \$10. HC recognised that we could be flexible with this, taking individual circumstances into consideration should the fee be a barrier to participating. Members made recommendations on other workshops that could be considered including RSA, financial literacy, and resume writing.

The group suggested that HC could investigate applying a low-grade cost for future workshops run by the Y.

#### Edinboro Pop Up Play

CA advised that the Ninja Wall has been installed at Edinboro Reserve and the softball will be installed week commencing 11 Feb.

Page 2 of 5





Foyer Oxford Swimming Lesson Collaboration

CA advised that the City has commenced a collaboration with Foyer Oxford, providing subsidised swimming lessons at Beatty Park for residents. Participants will be incorporated into the regular adult learn to swim program, building not only swim skills but community connections.

AC asked if there was any opportunity to extend this this program to gym memberships at Beatty Park or approach local sporting clubs to see if they have the potential to waive fees for young people experiencing financial barriers to participation. RA commented that there is the Kidsport program available for young people up to the age of 18.

SS requested a year overview of what is coming up over the year ahead.

#### ACTION: CA to investigate potential for community clubs to waive fees for at risk young people. ACTION: CA to develop a summary of upcoming activities

Formal Induction of new CYPAG Members

CA advised that it is not possible to have an organisation appointed to the working group. This could be reviewed as part of the Policy review in March. Membership of the group expires in October 2023. In the interim, Sal and Harry can be included in meetings using clause 3.3 of the Terms of Reference *Invited Guests*.

#### ACTION: CA to explore membership options.

4.3 Upcoming Opportunities and Priorities

#### Youth Week 2023

CA advised that we are currently finalising events / opportunities for youth week 2023 from 14 - 21 April. Events include a mindfulness yoga session and a City After Dark Tour. Collaborative opportunities include a partnership with Propel Youth Arts in hosting a social event for multicultural young people, a Youth Week event with the Y, a Youth Week event with YARN and a youth week event with Freedom Centre.

HC advised that on 15 April3pm-10pm, the Youth Squad are hosting a 'skate and gig' event for Youth Week. It includes a skate park activation with Beyond Skate running a skate clinic. The bands playing are young people and the entire event is being planned by the Youth Squad.

SC advised that Freedom Centre will run an event on Thursday the 20 April at HQ. They will have arts, crafts, and mindfulness activities.

CA advised that the YARN Youth Week event was scheduled for Tuesday 18 April. This will include service stalls information, food trucks and a music competition. The City will be hosting an activity during this event and creating a mural on the basketball backboard that is currently located between the Y and the Leederville skatepark.

#### Mother's Day Market

CA advised that the City has commenced planning the Young Makers Mother's Day Market which will be held on Sunday 30 April from 8.30– 11.30am at North Perth Town Hall. Promotion of stallholder/busker callout information will commence from 22 February. Priority allocation to City of Vincent residents will occur with the remaining spaces allocated to non-residents.

ACTION: CA to distribute stallholder callout information to CYPAG members.

Page 3 of 5





#### 4.3 Other Business

FIFA World Cup

CA advised five matches of the 2023 FIFA Women's World Cup are being held at Perth Rectangular Stadium over July and August. The City will look to engage schools and clubs in the build up to this event.

#### 5. Close / Next Meeting

Meeting days

SL has requested change of day / week which CYPAG is hosted. SL sits on the *St John of God Healthcare* (*Australia*) *Human Research Ethics Committee* which sits every 2<sup>nd</sup> Wednesday evening of the month however would like to maintain her space on CYPAG.

LW commented that meetings would be based on the agenda. AC agreed and advised meetings will be scheduled around particular milestones coming up as needed.

Signed

Councillor (Chairperson)

Dated this \_\_\_\_\_\_ day of \_\_\_\_\_\_ 20\_\_\_

Page 4 of 5

## MINUTES



#### ACTIONS

Summary of Actions	Date	Status
CA to reach out to North Metro TAFE for potential partnership or collaboration opportunities.	October	In progress
CA to try and schedule the next meeting at The Y or at Foyer Oxford.	October	Not Complete
CA to meet with Boom Radio and get information on their reach and potential to assist with promotion of events and opportunities for young people.	February	Not Complete
CA to investigate incorporating youth service information into events that target young people 15-25.	February	Not Complete
CA to investigate potential for community clubs to waive fees for at risk young people.	February	Not Complete
CA to distribute a summary of activities coming up over the year ahead.	February	Not Complete
CA further explore membership options.	February	Not Complete
CA to distribute stallholder callout information to CYPAG members	February	Complete

Page 5 of 5





#### ARTS ADVISORY GROUP

Wednesday, 22 February 2023 at 5.30pm

Venue: Committee Room City of Vincent Administration and Civic Centre 244 Vincent Street Leederville

Attendees:

City of Vincent Councillors Cr Alex Castle (AC)

Community Representatives Chakris Srisuwan (CS) Elaine Hanlon (EH) Kate Rae (KR)

Claudia Alessi (CA) Marisa Santosa (MS) Leah Robbie (LR)

<u>City of Vincent Officers</u> Madison Rea A/Coordinator Policy & Place (MR) Lauren Formentin, Place Planner – Arts (LF) Holly Mason, Strategic Planner (HM) Eamonn Lourey, Place Planner – Place Performance (EL) Bessie Lemann, Place Planner – Urban Desig (BL)

Special Guests Jon Denaro, Artist/Founding Director at Voxlab (JD) Hayley Partington, Design/Project Manager at Voxlab (HP)

<u>Apologies</u> Helen Turner (HT) Iwan Isnin (II) Sue-Lyn Moyle (SM)

Cr Suzanne Worner (SW) Paula Hart (PH) Carolyn Karnovsky (CK)

#### 1. Welcome/Declaration of Opening

MR opened the meeting at 5.31pm and delivered the Acknowledgement of Country.

#### 2. Apologies

Cr Suzanne Worner Iwan Isnan Paula Hart Sue-Lyn Moyle Helen Turner Carolyn Karnovsky

#### 3. Confirmation of the Minutes

The Minutes from the 2 November 2022 were noted and accepted.

#### 4. Business

#### 4.1. Car Park to Great Place - View Street North Perth – Arts Grants (presented by Eamonn Lourey)

EL presented a summary of the City's upcoming Car Park to Great Place at View Street, North Perth and the desire to embed Art into the project:

- The project received \$80,000 in grant funding through RAC Reconnect Program 22/23. The City will contribute an additional \$20,000.
- It will see a formalised pedestrian path from View Street to Angove Street using the City's View Street car park and the Rosemount car park.
- Trialling a shared space (similar to Electric Lane in Leederville) has limitations with a \$100K budget
- Discussed activation possibilities and artistic intervention options such as catenary lighting or road murals to make a section of the street one-way.
- The Rosemount Hotel have expressed interest in pop-up alfresco at certain times during the week
- Traffic calming ideas, activation concepts and entry statement ideas discussed.
   The Recomment Hetel experies a concept a grad encoder to a characteristic for a characte
- The Rosemount Hotel carparks present a good opportunity for a shared space as a long-term strategic plan.
- A current study shows the carpark is used more than street fronts, with more people walking through the carpark than driving.
- RAC is excited by next steps, Stakeholder Reference Group, and the co-design elements of the project.
- The project will run for 2 to 4 consecutive weeks between April and June 2023.

Three opportunities for the art within the project were discussed:

- 1. Temporal and ephemeral art (focus on emerging artists)
  - EL the dead pockets of space from the areas regained through road narrowing offer opportunities for temporal and ephemeral art.
  - This will be managed through an EOI process.
  - North Perth local history could be referenced.
  - This will use a significant chunk of the budget.
  - Potential to outline non-negotiables.
  - LF all the artworks will be temporary and there's a preference to keep the brief loose.
- 2. Surface treatment (e.g., road mural)
  - Limited budget and timeframe for delivery.
  - Cited the Trevor Mitchell mural in Fremantle as an example.
  - LF noted community participation is an option.
  - EL previous use of MTN chalk spray found that it was long-lasting.
  - Decals could spill onto walls/pot plants.
  - This will also be through an EOI process.
  - LF we will keep the EOI open, encourage emerging artists.

Discussion:

- CA Bold Park Community College did a similar community project.
- EL there will be the activation of car bays and the potential for food trucks on Thursdays as a family friendly event.
- EH consider local music, a temporary stage space.
- EL more space can be gained through Rosemount's ownership of carparks.
- AC is the occupancy of the carparks greater in evening? EL the Rosemount have been one of their greatest supports and would prefer less carparking space.
- CA they should consider an Uber bay.
- EL opening the overflow parking is another potential.
- CA the cul-de-sac often empty (between the Church and the side of the school).
- CS consider having markets. Plastic Jungle Markets is a great example of the collaboration of art and music, with local underground DJs.
- AC queried the reasoning for trial duration, also questioning whether it would be long enough to measure success?

Page 2 of 4

- EL the 4-week length was proposed to obtain the grant. Will determine with the stakeholder reference group whether it is appropriate.
- AC noted it's a trickier time of year with events.
- EL suggested that dedicated project managers may be required for a longer trial.
- EH consider quieter nights of week for locals when restaurants are closed, and the area is less busy.
- CS the Strange Festival runs in April and presents as a potential clash with traffic from the northern suburbs coming into the City for a 2 to 3-week period from April into June.

Action: LF to follow up on Strange Festival Dates.

- 3. Performance art, ephemeral art, and lighting
  - CS we should think about both art-specific markets and non-art markets.
  - Potential for artist-in-residence
    - The City of Stirling's 'artist-in-situ' exists as a possible case study.
    - Potential for an artist-in-residence to write a poem, for example, which could then be installed permanently.
  - LF the View St house (City owned) is currently tenanted by Rainbow Community House, could be potential for artist-in-residence to use a small space within.
  - LR are there any vacant buildings that could be utilised?
    - The former Post Office was suggested.
    - Consider using a vacant building to have a pop-up installation.
    - CA suggested a bookstore would be great.
    - AC asked about opportunities for permanent activation into the carpark as a long-term plan?
    - EL the City would need to remove carparking minimums to achieve this.
    - AC entries to premises could be reconfigured so tenancies have dual frontages. The Rosemount is an example of this. The group agreed this should also be considered at North Perth Common
    - CA it would be nice to have the activation entrance visible on View and Angove Street (similar to James Street during Fringe World) – There is potential for this to be collocated in North perth Common.
  - Consider illuminating one of the View Street trees to draw attention to the area.
    - CA: illumination presents massive cost.
    - Illumination could be temporary.
    - AC: it would act to draw people in.
  - EL one of the challenges with visibility is that it's tucked behind the bottle shop on Angove Street
  - LF raised the possibility of road/footpath murals flowing through into the shared space.
  - CA it would be nice to include Indigenous artists.
    - CS highlighted EOI process should also encourage Indigenous artists and the suggestion of North Perth's cultural history being told in the artworks.
    - LF confirmed the AAG will be involved in the EOI process, as well as the Elders Group and/or RAP Working Group as required.
    - EL discussed the local Indigenous history.
    - CA Smith's Lake is a significant area there are definite links to the primary school.

Action: LF ensure that information on local Indigenous history is available to artists.

#### 4.2. Public Art for artlets in the Pickle District

(a) Introduction and overview of project Pickle District Group discussed with plans for art installations throughout.

#### (b) Vox lab to present concept design

JD presented the concept design for Vox lab's art installation poles for the artlets in the Pickle District (PD), West Perth.

- JD discussed Vox lab who work as a collective, employing as many artists as they can.
  - Vox labs drive the Pickle District group (PDG) as pro-bono work.
  - PDG also drive festivals (JD invited AAG to the Pickle Lit Fesitaval).
  - Idea behind the PDG is to promote the idea of a single consolidated arts district in Perth.
  - It has been going for 18-years and is trying to keep the Pickle District alive (despite the recent Bunnings development being approved).
  - East Perth Power Station (EPPS) was also revealed to be another opportunity for the Pickle District.

Page 3 of 4

- JD discussed the idea behind the project.
  - Materiality was where the project began.
  - Vox labs obtained signage which was salvaged from City of Vincent and had the opportunity to use the engineered poles in Pickle Park as structural pole.
  - Barbara Binder (PhD student) was engaged to explore the Indigenous story through the lakes.
     Vox labs put lighting on top collecting lights from cars to draw on the street sign/car theme. Working with genre of cars/signage.
  - JD introduced HP and the concept drawing, noting that Main Roads would be happy as the poles are engineered to withstand car impact.

Discussion:

- JD discussed the issues with the PSP cycle way and underpass, and opportunity to humanise this area. It is City of Vincent owned land, with remnant trees and nice lakes, but the rest uncared for and weird. It has a high volume of traffic and activation of this area would signify that there's still life in PD.
- JD discussed the need for more space. Lots of artist want to be involved but there is not enough space. There's the potential with more comm support that Vox can still roll this out.
- JD doesn't want people to be informed by these poles they're fictitious poles signifying that the PD is still alive, it hasn't died.
- JD concluded the presentation, reiterating the open invite to the Pickle Lit Festival on 5 May where they would be reinventing the pickle queens.
- JD we want to signify that the Pickle District is not dead and we're fighting
- EH asked if they had considered the use of poles as activation to get people in, like puzzle pieces, spread throughout the Pickle District for wayfinding.
- JD discussed wanting to put the cluster of poles as the PD entry statement.
- LF noted there is a plan for entry statement, the southern point and northern point have been earmarked for entry statements.
- JD discussed the potential purchase of a pink rabbit which they would like to locate in the PD.
- EH suggested the opportunity for gamification.
- Sydney Pyrmont did a similar activation project with rabbit.
- LF noted the potential to use a town team grant for the rabbit idea.
- JD discussed the future plans for Voxlab. We have expanding philosophy, to include as many people
  as possible. Still looking for idea to get a head lease, get a lot of artists in, and Vox labs can cover
  some of cost.
- Group discussed the possibility of the state-owned TAFE acquisition, formerly used by WAAPA and PVI Collective.
- Developer incentives will be introduced with the town centre planning frameworks which are currently being developed.

#### ACTIONS:

LF to follow up on Strange Festival dates

LF to ensure local Indigenous history is made available for all artists involved in the View Street Project

#### 5. Close/Next Meeting

MR closed the meeting at 6:34pm. The next meeting will be on the 7 June 2023

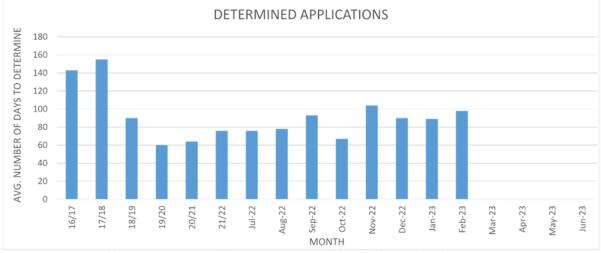
RSVP/Apologies to <a href="https://www.gov.au">louise.hood@vincent.wa.gov.au</a> by 5 June 2023.

Madison Rea A/Coordinator Place (Chairperson)

Dated this \_\_\_\_\_17\_\_\_\_ day of March 2023

Page 4 of 4

Signed



#### Statistics for Development Applications As at the end of February 2023

 
 Table 1: Minimum, Average and Maximum Processing Timeframes for determined applications in each financial year since 2016/17 and each month since July 2021.

Processing	16/	17/	18/	19/	20/	21/	Jul-	Aug-	Sept	Oc	t-   N	ov-	Dec-	Jan-	Feb-	Mar-	Apr-	May-	Jun-
Days	17	18	19	20	21	22	22	22	22	22	2   2	22	22	23	23	23	23	23	23
Minimum	7	1	0	0	0	1	9	15	51	6	4	49	9	21	45				
Average	143	155	85	60	64	76	76	78	101	6	7 1	.04	90	89	98				
Maximum	924	1008	787	499	268	298	155	136	212	11	1 1	.68	205	167	173				
						Jul	- Au	g- Se	pt-	Oct-	Nov-	D	ec-	Jan-	Feb-	Mar-	Apr-	May-	Jun-
						22	22	2 2	2	22	22		22	23	23	23	23	23	23
	DA's Determined				31	27	/ 3	1	19	12		31	11	22					

	22	22	22	22	22	22	23	23	23	23	23	23
DA's Determined	31	27	31	19	12	31	11	22				
Value of Determined DA's (in millions)	4.28	31	69.8	3.01	53.4	145.4	2.25	5.5				

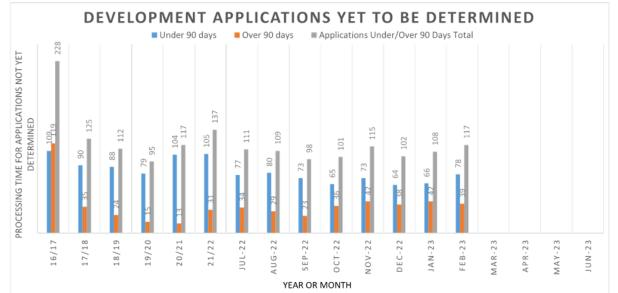


Table 2: No. of DA's to be determined

	Jul-	Aug-	Sept-	Oct-	Nov-	Dec-	Jan-	Feb-	Mar-	Apr-	May-	Jun-
	22	22	22	22	22	22	23	23	23	23	23	23
DA's lodged	27	25	23	27	25	18	17	31				
DA's to be Determined	111	109	96	101	115	102	108	117				
Value of DA's to be Determined (in millions)	238.59	305.59	244.36	287.49	273.64	106.44	108.49	110.80				

NO.	ADDRESS & SAT REVIEW NO.	DATE RECEIVED	APPLICANT	REVIEW MATTER & COMMENTS
1.	Nos. 212-214 Lake Street, Perth (DR 223 of 2021)	19 October 2021	Hanoze Park Pty Ltd	Application for review of notice issued in accordance with the <i>Health (Miscellaneous Provisions) Act 1911</i> to address odour nuisance at 7 Grams Chicken Café. Hanoze Park Pty Ltd believes the notice to be invalid.
				SAT Directions Hearings were held on 5 and 11 November 2021, and a further directions hearing held 1 March 2022. The presiding member heard submissions from the City and from the Applicant. On 20 April 2022, the Tribunal handed down their decision, affirming the decision of the City that a Notice can be given under S.184 of the <i>Health</i> ( <i>Miscellaneous Provisions</i> ) Act 1911 (for a nuisance not specifically mentioned in Section 182 of that Act). The matter proceeded to confidential mediation on 5 July 2022. The session centred on a practical solution proposed by the business. The business agreed to present plans for this solution to the City to review by 2 August 2022 with a further mediation hearing scheduled for 9 August 2022. SAT agreed to further adjournment to 21 September 2022. The applicant is required to submit mechanical drawings prior to the next SAT Hearing. The matter has been further adjourned to 17 November 2022 as the consultant contracted by Hanoze Park Pty Ltd passed away. Mechanical drawings have been submitted and it has been identified that a development application and building application would be required. Mediation listed for 17 November 2022 was vacated, and matter is listed for hearing on 3 March 2023. A development approval has been issued for external fixtures, and the City is awaiting submission of a building application for solution. The SAT mediation hearing that was schedule for 3 March 2023, was adjourned, with the matter relisted for a Directions Hearing on 14 April 2023. The City is advised the installation by: <i>McLeods</i>
2.	Nos. 596-598 Newcastle Street, West Perth (DR 92 of 2022)	8 June 2022	Lateral Planning	<ul> <li>Application for review of Council decision to refuse an application for Proposed Amendment to Previous Approval: Billboard Signs (Unlisted Use) on 17 May 2022.</li> <li>Directions Hearing held on 17 June 2022. The mediation listed on 1 August 2022 was vacated and the matter is now listed for mediation on 1 September 2022. Following mediation the matter has been listed for a full hearing. Key dates for this are as follows:</li> <li>14 October 2022 – City Statement of Issues, Facts and Contentions due to SAT.</li> <li>28 October 2022 – Applicant Statements and draft conditions due to SAT.</li> <li>3 and 24 February 2023 – SAT Hearing.</li> <li>Subsequent to this the applicant confirmed withdrawal of matter on 19 October 2022. The applicant has since requested the matter be reopened and a Directions Hearing was held on 25 November 2022 and a further Directions Hearing on 16 December 2022 to consider this.</li> </ul>

#### REGISTER OF STATE ADMINISTRATIVE TRIBUNAL (SAT) APPEALS AS AT 17 MARCH 2023

NO.	ADDRESS & SAT REVIEW NO.	DATE RECEIVED	APPLICANT	REVIEW MATTER & COMMENTS
				<ul> <li>At the 16 December 2022 Directions Hearing, the SAT allowed for the appeal to be reinstated following the previous withdrawal, with the matter to be listed for full hearing. Directions Hearing scheduled for 13 January 2023 was vacated. The SAT issued Orders on 13 January 2023 with the following key dates associated with full hearing: <ul> <li>3 February 2023 – City's Statement of Issues, Facts and Contentions due to SAT.</li> <li>24 February 2023 – Applicant Statement of Issues, Facts &amp; Contentions due to SAT.</li> <li>17 March 2023 – Witness statements due to SAT.</li> <li>24 March 2023 – City's draft conditions if approved due to SAT</li> <li>31 March 2023 – Applicant's draft conditions if approved due to SAT</li> <li>25 and 26 May 2023 – SAT Hearing.</li> </ul> </li> <li>On 10 March 2023 – Witness statements due to SAT and the City's draft conditions if approved due to SAT.</li> <li>7 April 2023 – Witness statements due to SAT and the City's draft conditions if approved due to SAT.</li> <li>14 April 2023 – Applicant's draft conditions if approved due to SAT.</li> <li>25 and 26 May 2023 – SAT Hearing.</li> <li>7 April 2023 – Witness statements due to SAT and the City's draft conditions if approved due to SAT.</li> <li>14 April 2023 – Applicant's draft conditions if approved due to SAT.</li> <li>25 and 26 May 2023 – SAT Hearing.</li> </ul>
3.	No. 391 Lord Street, Mount Lawley (DR 192 of 2022)	31 October 2022	Urbanista Town Planning	Application for review of a Joint Development Assessment Panel decision to refuse an application for a mixed-use development on 19 October 2022. Directions hearing was vacated and mediation was listed for 30 November 2022. Mediation held on 30 November 2022. A second mediation was held on 1 February 2023 to discuss modifications to the proposal. Matter listed for third mediation on 3 April 2023 to discuss further modifications to the proposal, with further information provided to the Respondent on 7 March 2023. <i>Representation by: JDAP Presiding Member</i>
4.	No. 103 Alma Road and 367-373 Fitzgerald Street, North Perth (DR 14 of 2023)	2 February 2023	Element Advisory	Application for review of a Joint Development Assessment Panel decision to refuse an application for a mixed-use development on 18 December 2022. Directions hearing was vacated and mediation is listed for 29 March 2023. <i>Representation by: JDAP Presiding Member</i>

#### REGISTER OF STATE ADMINISTRATIVE TRIBUNAL (SAT) APPEALS AS AT 17 MARCH 2023

Page 2 of 3

NO.	ADDRESS & SAT REVIEW NO.	DATE RECEIVED	APPLICANT	REVIEW MATTER & COMMENTS
5.	No. 109 Palmerston Street, Perth (DR 28 of 2023)	14 February 2023	Urbanista Town Planning	Application for review of a Deemed Refusal for Four Grouped Dwellings. The development application was lodged 29 July 2022 and was deferred by Council on 15 November 2022 for a period of 90 days to allow applicant to consider Council's reasons for deferral and changes to the proposal. Application to be presented to the 14 March 2023 Ordinary Council Meeting. Directions Hearing scheduled for 17 March 2023 to allow consideration of outcome of determination of the application by Council. Application approved by Council at its 14 March 2023 Meeting. SAT application withdrawn on 15 March 2023. <b>Completed</b> . <i>Representation by: Administration</i>

#### REGISTER OF STATE ADMINISTRATIVE TRIBUNAL (SAT) APPEALS AS AT 17 MARCH 2023

Page 3 of 3

No.	ADDRESS	APPLICANT	PROPOSAL	DATE APPLICATION RECEIVED	DAP MEETING DATE	DAP DECISION
1.	No. 129 Loftus Street, Leederville	Harley Dykstra Planning & Survey Solutions	Form 1 – Child Care Premises	12 May 2022	Not yet scheduled	Currently under assessment. The application is currently on 'stop-the- clock' and a new due date for the Responsible Authority Report has not yet been confirmed.
2.	Nos. 41-45 Angove Street, North Perth	Hidding Urban Planning	Form 1 – Service Station	7 September 2022	Not yet scheduled	Currently under assessment. Responsible Authority Report is currently due by 23 April 2023.
3.	No. 141 West Parade, Mount Lawley	Planning Solutions	Form 1 – Mixed Use Development	27 October 2022	Not yet scheduled	Currently under assessment. Responsible Authority Report is currently due by 29 March 2023.
4.	Nos. 194-200 Carr Place, Leederville	Taylor Burrell Barnett	Form 1 – Multiple Dwelling Development	3 January 2023	Not yet scheduled	The application is currently on 'stop-the- clock' and a new due date for the Responsible Authority Report has not yet been confirmed.
5.	Nos. 139 and 141 Lake Street, Perth	Planning Solutions	Form 1 – Mixed Use Development	17 January 2023	Not yet scheduled	The application is currently on 'stop-the- clock' and a new due date for the Responsible Authority Report has not yet been confirmed.
6.	No. 554 Newcastle Street, West Perth	Tomaria Construction	Form 1 – Mixed Use Development	20 January 2023	Not yet scheduled	Currently under assessment. Responsible Authority Report is currently due by 26 April 2023.

#### METRO INNER-NORTH JOINT DEVELOPMENT ASSESSMENT PANEL (DAP) REGISTER OF APPLICATIONS RELATING TO THE CITY OF VINCENT AS AT 17 MARCH 2023

#### DAP Process Improvements:

The City's Administration has changed the process for DAP matters. This will include early confirmation of the availability of Elected Members that are DAP Members to attend DAP meetings. This will also include the circulation of the Responsible Authority Report to all Elected Members on contentious DAP items.

#### CITY OF VINCENT DESIGN REVIEW PANEL REGISTER OF APPLICATIONS CONSIDERED BY DESIGN REVIEW PANEL AS AT 17 MARCH 2023

ADDRESS	APPLICANT	PROPOSAL	DRP MEETING DATE	REASON FOR REFERRAL
No. 554 Newcastle	Tomaria	Mixed Use	1 March 2023	DA Lodged.
Street, West Perth	Construction	Development		To consider amendments to the proposal made in response to the comments of the Design Review Panel (DRP) on 20 October 2021 and 17 August 2022.
Nos. 49-67 Smith	Housing Choices	Multiple Dwellings	1 March 2023	No DA Lodged.
Street, Highgate	WA			The applicant is seeking preliminary comment from the DRP regarding a
				development concept and its appropriateness within the surrounding context.





TITLE:	Register of Petitions – Progress Report – March 2023
DIRECTORATE:	Chief Executive Officer

#### DETAILS:

Petitions received by the City of Vincent are read out at the Council Meeting and are referred to the appropriate Director for investigation and report. This normally takes 6-8 weeks and the purpose of this report is to keep the Council informed on the progress of the petitions which have been reported to the Council.

A status report is submitted to Council as an Information Bulletin item on a monthly basis.

The following petitions still require action or are in the process of being actioned.

Key Ind	Key Index:						
CEO:	Chief Executive Officer						
EDCBS:	Executive Director Community & Business Services						
EDIE:	Executive Director Infrastructure & Environment						
EDSD:	Executive Director Strategy & Development						

Date Rcd	Subject	Action Officer	Action Taken
22/02/2023	Petition with 110 signatures requesting that Council erect large signs at all entrances to the bitumen paths in Britannia Reserve stating "Pedestrians Only".	EDIE	<b>Completed</b> The petition was dealt with as part of the AGM motions, as the same issue had been raised there.
15/3/2022	Petition with four (4) signatures requesting residents only parking on Prospect Place, West Perth	EDIE	The Rangers have recently completed the necessary occupancy survey for this street, and are now in the process of going through all of the data to ascertain what the best outcome is.
			Once we have analysed the data, we can then make a decision whether it is viable or necessary to make this resident only parking.

[TRIM ID: D18/35574]



# **INFORMATION BULLETIN**

TITLE:	Register of Notices of Motion – Progress Report – March 2023
DIRECTORATE:	Chief Executive Officer

#### DETAILS:

A status report is submitted to Council as an Information Bulletin item on a monthly basis.

The following Notices of Motion still require action or are in the process of being actioned.

Key Index:					
CEO:	Office of the CEO				
EDCBS:	Executive Director Community & Business Services				
EDIE:	Executive Director Infrastructure & Environment				
EDSD:	Executive Director Strategy & Development				

Details	Action Officer	Comment			
13 December 2022 – Submitted by Cr Wallace					
Local Planning Scheme No. 2 Amendment Regarding Service Stations	EDSD	Scheme Amendment documents prepared and submitted to EPA for assessment. Mid 2023.			
13 December 2022 – Submitted by Cr Loden	13 December 2022 – Submitted by Cr Loden				
Leederville Oval Master Plan	EDSD	The Leederville Oval Working group has formed with an inception meeting on 21 December 2022. An update on the progress is to be presented to the May 2023 OCM.			

[TRIM ID: D17/43059]



# **INFORMATION BULLETIN**

TITLE:	Register of Reports to be Actioned – Progress Report – March 2023
DIRECTORATE:	Chief Executive Officer

#### DETAILS:

A status report is submitted to Council as an Information Bulletin item on a monthly basis.

The following reports still require action or are in the process of being actioned.

CEO: Office of the CEO
EDSD: Executive Director Strategy & Development
EDIE: Executive Director Infrastructure & Environment

Item	Report Details	Action Officer	Comments	Due Date / Timeframe for Completion / Completed
Council N	leeting 14 March 2023			
9.4	Advertising of Amended Policy No. 7.7.1 - Non-Residential Development Parking Requirements and Payment in Lieu of Parking Plan	EDSD	Council approved advertising of the Policy. Significantly amended policies must be provided for a period exceeding 21 days.	The revised policy will be presented to Council in 2023.
9.5	Minor Amendment to Metropolitan Region Scheme - Leederville Parade Primary Regional Road Reserve	EDSD	Council requested that the WAPC proceed with a Minor Amendment to the Metropolitan Region Scheme to remove the Primary Regional Road reservation.	Advertising will be undertaken by the WAPC, with results presented back to Administration in 2023.
10.1	Harold Street – Response to Petition	EDIE	Council requested that a report be prepared on the conclusion of the consultation around the proposed Harold Street/Beaufort Street Blackspot design prior to (or at the same time as) considering the outcomes of the warrant check of the intersection.	A report will be prepared at the end of the consultation period.
10.3	Waste Strategy Project – Verge Valet Vincent Trial Update	EDIE	Extend trial 12 months (July 2023- June 2024).	Further report (inclusive of community consultation feedback) to Council on progress of trial in March 2024.
12.2	Advertising Of Amended Policy - Legal Representation For Council Members And Employees (Policy No. 4.2.01)	EMCSG	Council approved the amendments to the policy for community consultation.	To be reported to Council after the community consultation
12.4 RES 2023	PONSES TO MOTIONS CARRIED AT T	HE ANNUA	L GENERAL MEETING OF ELECT	ORS HELD ON 2 FEBRUARY
4.1	Renaming Mount Hawthorn Community Centre Lesser Hall - That Council REQUESTS the CEO investigate the cost and location options of a flag pole at the Mount Hawthorn Community Centre Lesser Hall entry and signage on the Mount Hawthorn Community Centre Lesser Hall to bring	EDIE	Investigate and cost signage.	Information to be prepared for 23/24 budget process. Budget Workshop #4

Item	Report Details	Action Officer	Comments	Due Date / Timeframe for Completion / Completed
	awareness and promotion to where the local RSL meetings occur and provides this information to Council as part of its 2023/24 Budget process.			
4.2(1)	Development Green Space - That Council REQUEST the CEO to present a review of the landscaping requirements in the City's Built Form Policy to Council by December 2023.	EDIE	Administration is completing a review of the City's Built Form Policy against the State's Medium Density Codes and will present this review and the impact to the Built Form Policy to Council in 2023.	2023
4.8	<u>Chemical Sprays</u> – That Council REQUESTS that Administration provide a report to Council by June 2023 on options and costs for further reduction in the use of glyphosate.	EDIE	Report by June 2023 Inc. soil sample analysis.	June 2023
4.16(3)	<ul> <li><u>E-Waste</u> - That Council NOTES the various e-waste disposal options already available to residents and REQUESTS Administration to advertise these disposal options to increase community awareness; and REQUESTS:</li> <li>a six-month trial of E-waste drop-off points;</li> <li>that a report be presented to Council at the end of the trial detailing the findings from the trial; and</li> <li>that the Administration promote the trial in the media, social</li> </ul>	EDIE	Investigation to be commenced. Proposal to Council Workshop for information.	To be presented to Council at the end of the trial.
12.7 Repo	media, and other normal channels. rt and Minutes of the Audit Committe	e Meeting h	eld on 2 March 2023	
5.1	5.1 Managing Risk through the Procurement, Contract Management and the Project Management Framework		Amendment requested that the CEO report to Council any risks identified as extreme and/or high in the monthly register	Will be included in register
5.10	5.10 Cyber Security Controls Review – CONFIDENTIAL		Report to be updated to include inadequate key controls and updates for orange adequate controls	To go to May 2023 Audit Committee meeting
5.5	5.5 Fraud and Corruption Prevention Plan – Annual Review		Amendment requested that the report be updated to include further information.	Will be presented August 2023 Audit Committee Meeting
Council M	eeting 14 February 2023			I
10.1	Update on Expanding 40KM/H Speed Zones Within City of Vincent	EDIE	Submission of 40kph application to MRWA to progress	June 2023
			Consultation to be prepared for Vincent St (Beaufort to William).	
Council M	eeting 13 December 2022			
9.6	Draft Strategic Community Plan 2022 - 2032	EDSD	The draft Strategic Community Plan was authorised for advertising for 28 days. Following advertising, the revised draft will be presented to Council in mid 2023.	Mid 2023

Page 2 of 6

Item	Report Details	Action Officer	Comments	Due Date / Timeframe for Completion / Completed
9.8	Mount Hawthorn Youth Skate Space	EDSD	Results from advertising and the updated concept plan was approved by Council. The tendering and construction process will be completed in 2023.	Mid 2023
9.9	Redevelopment Proposals, Leederville	EDSD	Council approved the Stage 2 Request for Detailed Proposals. These have been distributed to the three shortlisted proponents. Following the evaluation process and due diligence, this will be presented to Council in mid 2023.	Mid 2023
10.1	Stormwater Drainage	EDIE	Commencing within the Mount Hawthorn precinct; Hydraulic modelling to be undertaken in 2023 – 2024 financial year (estimated cost of \$80,000 - \$160,000)	Anticipated be undertaken during the 2023 - 2024 financial year (funded through the above modelling project); and 2023 - 2024 Annual Budget preparations.
10.4	Full Median Strip for Angove Street and Woodville Street Intersection	EDIE	Administration to finalise the concept design drawings of the Angove Street and Woodville Street median strip proposal. Community consultation based on the finalised concept design drawings proposing a 12 month. trial of the traffic management treatment. Report back to Council on the outcome of the community consultation and advice whether the traffic management treatment trial should proceed.	Late 2023
12.3	Vincent Underground Power Project – Five Additional project areas	CFO	For inclusion on the Business Plan, to reflect the ongoing nature of the VUPP	Will be included when the process starts
Council N	leeting 15 November 2022			
9.1	No. 109 (Lot: 100, D/P: 43470) Palmerston Street, Perth - Proposed Four Grouped Dwellings	EDSD	Application deferred for a period of 90 days to allow applicant to consider Council's reasons for deferral and changes to the proposal. Applicant is working with Administration to address Council reasons for deferral, with the intention of providing modified plans to a future Council Meeting.	By February 2023 OMC Mid 2023 Completed March 2023
			Application has been made to the State Administrative Tribunal (SAT) to review the Deemed Refusal of this application. SAT Directions Hearing scheduled for 17 March 2023	
10.2	EOI for E-Scooter Shared Scheme in the City of Vincent	EDIE	Council approved the CEO inviting Expressions of Interest for and e-Scooter Share Scheme to operate within the City of Vincent. EOI to go out Early 2023	EOI preparation progressing based on feedback from City of Perth.

Page 3 of 6

Item	Report Details	Action Officer	Comments	Due Date / Timeframe for Completion / Completed
	Co	uncil Meeti	ng 18 October 2022	
9.5	Local Planning Scheme Amendment No. 11	EDSD	Special Control Area drafted for inclusion in Local Planning Scheme No. 2 to protect the Royal Perth Hospital Emergency Helicopter Flight Path. Scheme amendment approved for advertising. Results from advertising and the updated scheme amendment will be presented to Council for consideration in early 2023.	Early 2023.
9.10	Place Plan Annual Review		Final review of Volume 1: Vincent Town Centre Place Plan and Volume 2: North Perth Town Centre Place Plan. Annual review of Volume 3: Mount Hawthorn Town Centre Place Plan, Volume 4: Leederville Town Centre Place Plan, Volume 5: Beaufort Street Town Centre Place Plan and Volume 7: Pickle District Place Plan.	Council will receive this update annually with the next update scheduled for October 2023.
	Co	ouncil Meeti	ng 23 August 2022	
9.5	Advertising of Amended Character and Heritage Areas Policy - Orange Avenue and Hope Street	EDSD	Guidelines and updated Policy approved for advertising. Results from advertising and the updated Guidelines and Policy will be presented to Council for consideration in early 2023.	Early 2023.
9.6	Advertising of Amended Policy - Local Planning Policy No. 7.5.1 - Minor Nature Development	EDSD	Policy amendments drafted to update exemptions proposed to be applicable in the City of Vincent. Amended policy approved for advertising. Results from advertising and the updated Policy will be presented to Council for consideration in late-2022 early 2023.	Early 2023.
10.4	Outcome Of Consultation: 12 Month Diagonal Diversion Trial/Proposed Reduction Of Speed Limit Within Area Bounded By Charles, Fitzgerald, Angove And Vincent Streets	EDIE	To come back to Council after completion of the trial. Construction of diversion complete Feb 2023. Assessment ongoing.	2023
	. (	Council Mee	eting 26 July 2022	
9.7	Beaufort Street and Grosvenor Road Pedestrian Improvement Projects	EDSD	Following the trial, concept plan options for a flexible public plaza are being developed, including investigating the feasibility of reconfiguring or integrating the car parks with key consideration given to the key movement issues identified during the trial. A road safety audit would be completed on these plans.	To be presented to Council in 2023.
9.8	Creation of Mall Reserve - Washing Lane, Perth	EDSD	Formal application through Section 59 process will be sent through to the Minister for Lands	Late 2022/Early Mid 2023

Page 4 of 6

Item	Report Details	Action Officer	Comments	Due Date / Timeframe for Completion / Completed
9.9	New Lease to Jigsaw Search & Contact Inc - Portion of Robertson Park, No. 176 (Lot 1) Fitzgerald Street, Perth Lee Hops Cottage)	EDSD	Tenant's position has changed, reviewing options. They will inform the City later part of 2023.	Late 2022. Early 2023 Late 2023
11.7	Extension Of Lease And Deed Of Contract To Belgravia Health & Leisure Group Pty Ltd - Loftus Recreation Centre - Portion Lot 501 (99) Loftus Street, Leederville	EDCBS	Draft Extension of Lease and Contract sent to Belgravia for Execution. Awaiting executed documents.	<del>15 September</del> Late 2022. Early 2023
	Spe	cial Council	Meeting 5 July 2022	1
5.1	Adoption of the Annual Budget 2022/23	EDCBS	REQUESTS Administration monitor the impact to number of transactions and revenue following the change to \$1 for first hour to ascertain any detrimental impact on occupancy or use in City car parks and provide a report back to Council by April 2023 in time for setting fees and charges for the 2023/24 Annual Budget; and REQUESTS Administration monitor and review the usage of time limited 15 minute and 30 minute only on street bays in Town Centres following the introduction of \$1 for the first hour in City car parks to ensure short term visitor parking availability.	OCM April 2023
	C	Council Mee	eting 17 May 2022	
9.3	Accessible City Strategy - Implementation Update	EDSD	Council received the first implementation progress update relating to the actions within the Accessible City Strategy. These actions will continue to be progressed. Council will receive this update annually with the next update scheduled for May 2023.	May 2023
9.4	Sale of No. 25 (Lot 93) Sydney Street, North Perth	EDSD	Draft surrender of licence prepared. Communications required with Licensee.	November Late 2022. Early 2023
	. (	Council Mee	eting 5 April 2022	
9.3	Proposed Amendment No. 9 to Local Planning Scheme No. 2 - No. 21 (Lot: 373; D/P: 1939) Eucla Street, Mount Hawthorn	EDSD	Amendment advertised and determined by Council at the 22 October Council Meeting. Amendment has been forwarded to the WAPC for consideration before being presented to Minister for determination.	Response from Minister expected in mid-2023.
12.5	Responses to motions carried at th	e Annual M	eeting of Electors held on 2 Febru	lary 2022
Motion 2	DIRECTS the CEO to provide the Tree Selection Tool publicly on the City website. Council RECEIVE a further report on the review of the Street Tree and other relevant policies to reflect the requirement for at least 75% of	EDIE	Tree Selection Tool published on website – Feb 2023.	Street Tree Policy to go to April 2023 Workshop.

Page 5 of 6

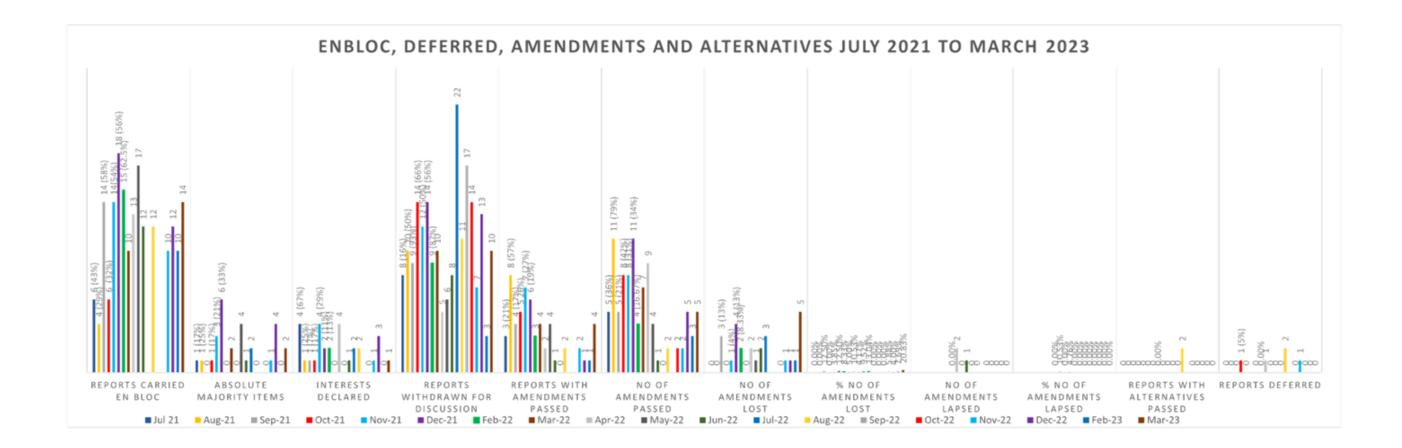
Item	Report Details	Action Officer	Comments	Due Date / Timeframe for Completion / Completed
	street trees planting going forward being native.			
	(	Council Mee	ting 8 March 2022	1
9.4	Sale of No. 26 Brentham Street, Leederville	EDSD	Scheme Amendment considered by SPC awaiting Minister's determination. Follow up required with adjoining landowners to confirm interest in sale.	Early 2023
	Cou	incil Meetin	g 14 September 2021	-
9.7	Outcomes of Advertising: Draft Precinct Structure Plan and Draft Place Plan - Leederville; and Preparation of Amendment 7 to Local Planning Scheme No. 2	EDSD	LPSP referred to WAPC for comment and endorsement.	Final comments not expected until mid late 2022.early 2023
		ouncil Meet	ting 23 March 2021	
10.2	Waste Strategy Project - 2 Bulk Hard Waste Options Appraisal	EDIE	Carry out one final scheduled collection in July 2021. Implement an 18 month trial of	Completed Carry out one final scheduled collection in July 2021.
			the WMRC Verge Valet from January 2022. Further report will be provide to	Implement an 18 month trial of the WMRC Verge Valet from January 2022.
			council on the progress and the community feedback.	Report was presented to Council in March 2023
	Co	ouncil Meeti	ng 20 October 2020	
12.2	Request to the Minister for Lands to Acquire Six Rights of Way as Crown Land and Reserve as Public Rights of Way - Perth Precinct	CEO	Request submitted to the Minister for Lands in February 2021 Assessment expected to take 6 – 12 months. Five RoWs completed. One pending.	Expected completion 31 December 2021. End of 2021/22 financial year. September 2021 Late 2021 During Late 2022 Early 2023
	C	ouncil Mee	ting – 23 July 2019	
9.8	Beaufort Street Change of Use Exemption and Amendment to Policy No. 7.5.1 - Minor Nature Development	EDSD	The trial has been implemented along with a number of additional exemptions implemented through the State Government in response to COVID.	The revised draft Policy will be was presented to Council for consideration in 2022 at its 23 August Meeting, where it was adopted for the purposes of community consultation. The results of consultation and a final policy scheduled to be presented to Council in late 2022 early 2023.
Council M	leeting – 30 April 2019			
11.4	Transfer and dedication of lots as road - Charles Street, North Perth	CEO	Main Roads to organise State Solicitors Office to prepare have prepared transfer documents. Awaiting signing by both parties. Acquisition of Lot 66 on hold due to adverse possession claim. Resolution of adverse possession claim waiting on Landgate decision.	To be signed by 30 October 2020. Waiting on Landgate decision
Council M	Neeting – 30 May 2017			
12.5	Perth Parking Levy	EDIE	State Government yet to release results of consultation.	Update scheduled to be provided in-late 2021. 2022 Early 2023

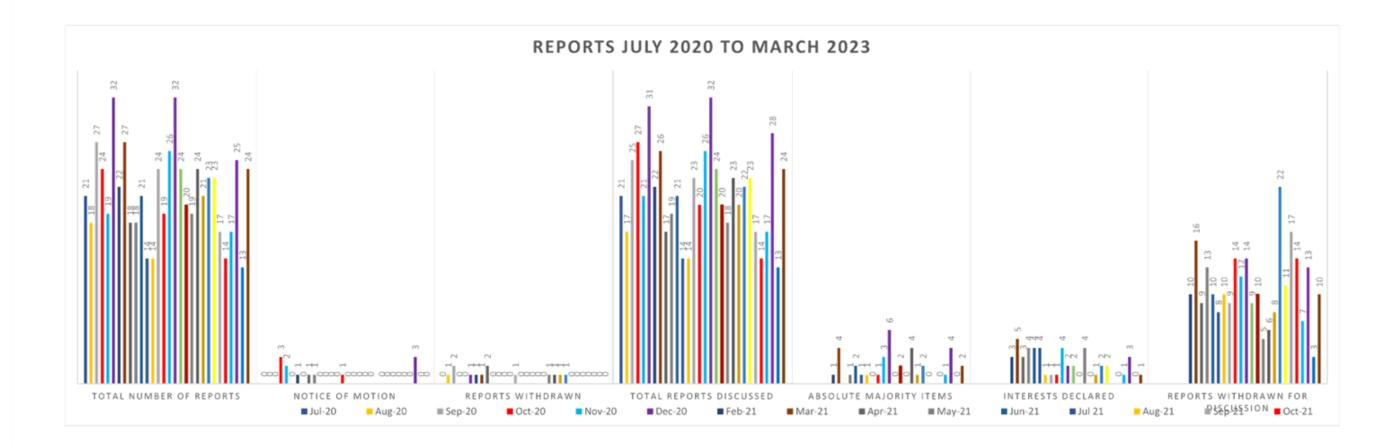
Page 6 of 6

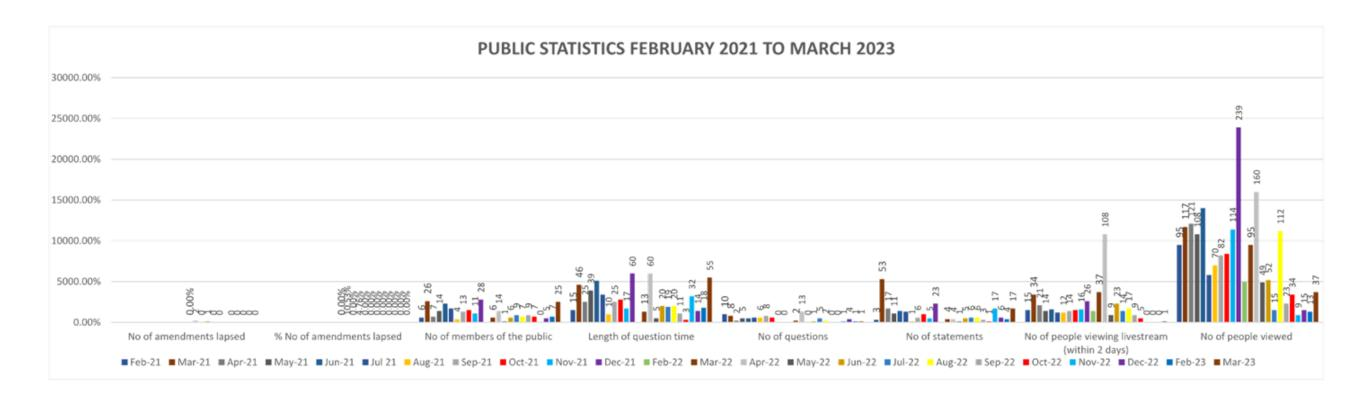
COUNCIL WORKSHOPS

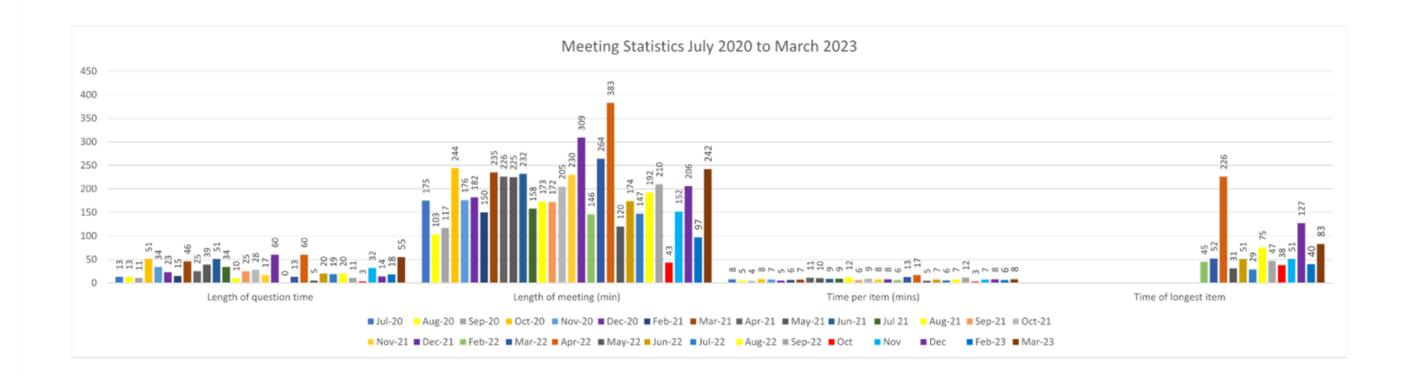
No workshops have been held since 1 March 2023

## **Council Meeting Statistics – March 2023**











# NOTES

# **Council Briefing**

# 7 March 2023

### **Table of Contents**

1	Declarat	Declaration of Opening / Acknowledgement of Country4			
2	Apologie	Apologies / Members on Approved Leave of Absence5			
3	Public Q	Public Question Time and Receiving of Public Statements5			
4	Declarations of Interest				
	5.1	No. 109 (Lot: 100; D/P: 43470) Palmerston Street, Perth - Proposed Four Grouped Dwellings	.13		
	6.1	Harold Street - Response to Petition	.17		
	8.4	Responses to motions carried at the Annual General Meeting of Electors held on 2 February 2023	.19		
	5.3	No. 209 Oxford Street (Lot: 4; P:1239), Leederville - Proposed Change of Use from Eating House to Restaurant/Cafe and Unlisted Use (Shisha Bar) and Associated Alterations and Additions (Existing Unauthorised Development)	.23		
	5.2	Nos. 103-105 (Lot: 38; D/P: 28) Summers Street, Perth and No. 34 (Lot: 1; D/P: 62743) Cheriton Street, Perth - Proposed Change of Use to Child Care Premises (Amendment to Approved) to Incorperate a Change of Use from Single House to Child Care Premises including Alterations and Additions	.27		
	7.5	Outcome of Advertising - Youth Action Plan 2023-2026	.29		
	8.6	Information Bulletin	.30		
	6.3	Waste Strategy Project - Two Bulk Hard Waste Options Appraisal – Update Verge Valet Vincent trial	.31		
	5.4	Advertising of Amended Policy No. 7.7.1 - Non-Residential Development Parking Requirements and Payment in Lieu of Parking Plan	.32		
	5.5	Minor Amendment to Metropolitan Region Scheme - Leederville Parade Primary Regional Road Reserve	.33		
	5.6	Amendment to the Trees of Significance Inventory to include the Jacaranda tree at No. 59 Ellesmere Street, Mount Hawthorn	.34		
	5.7	Community Sporting and Recreation Facilities Fund and Club Nights Lights Program - February Small Grants Round Application	.35		
	6.2	RFT IE190/2022 North Perth Town Hall Toilet and Kitchen Renewal	.36		
	7.1	Financial Statements as at 31 January 2023	.37		
	7.2	Authorisation of Expenditure for the Period 1 January 2023 to 31 January 2023	.38		
	7.3	Investment Report as at 31 January 2023	.39		
	7.4	Mid Year Budget Review 2022/23 [ABSOLUTE MAJORITY DECISION REQUIRED]	.40		
	8.1	City of Vincent Ordinary Election 21 October 2023 - appointment of Electoral Commissioner to conduct the election by postal vote [ABSOLUTE MAJORITY DECISION REQUIRED]	.41		
	8.2	Advertising of amended policy - Legal Representation for Council Members and Employees (Policy No. 4.2.01)	.42		
	8.3	Local Government Statutory Compliance Audit Return 2022	.44		
	8.5	FY22 Australasian Local Government Performance Excellence Program - Key Findings of Benchmarking Report	.45		
9	Motions	of Which Previous Notice Has Been Given	.46		
10	Represe	Representation on Committees and Public Bodies46			
11	Confide	Confidential Items/Matters For Which the Meeting May be Closed46			
12	Closure				

COUNCIL DIVIELING NOTES

/ INFAILOTT 2023

#### NOTES OF CITY OF VINCENT COUNCIL BRIEFING HELD AS E-MEETING AND AT THE ADMINISTRATION AND CIVIC CENTRE, 244 VINCENT STREET, LEEDERVILLE ON TUESDAY, 7 MARCH 2023 AT 6.00PM

PRESENT:	Mayor Emma Cole	Presiding Member
	Cr Susan Gontaszewski	South Ward
	Cr Alex Castle	North Ward
	Cr Jonathan Hallett	South Ward
	Cr Suzanne Worner	North Ward (left at 8.12pm during Item
		5.7)
	Cr Dan Loden	North Ward
	Cr Ashley Wallace	South Ward
	Cr Ron Alexander	North Ward
	Cr Ross loppolo	South Ward
IN ATTENDANCE:	David MacLennan	Chief Executive Officer
	Jay Naidoo	Manager Development & Design
		(electronically) (left at 7.40pm after Item
		5.2)
	John Corbellini	Executive Director Strategy &
		Development
	Tara Gloster	Manager Policy and Place (left at 8.14pm
		after Item 5.7)
	Peter Varris	A/Executive Director Infrastructure &
		Environment (electronically) (left at
		7.52pm after Item 11.2)
	Rhys Taylor	Chief Financial Officer
	Luke McGuirk	Manager Engineering (left at 7.52pm after
		Item 11.2)
	Sarah Hill	Manager Parks (electronically) (joined at
		6.29pm during Item 4 and left at 7.23pm
		during Item 5.3)
	Karen Balm	Coordinator Community Development
		(left at 7.34pm after Item 7.5)
	Jayde Robbins	Manager City Buildings & Asset
		Management (electronically) (left at
		8.18pm after Item 6.2)
	Yvette Plimbley	Manager Waste & Recycling (left at
		8.00pm after Item 11.2)
	Paul Morrice	Manager Ranger Services (electronically)
		(left at 6.55pm after Item 6.1)
	Aaron Griffiths	Manager Projects and Procurement
		Mindarie Regional Council (Item 11.1
	We at Barriel	only)
	Wendy Barnard	Council Liaison Officer
Public:	Approximately 18 members of the public.	

Public:

Approximately 18 members of the public.

#### 1 DECLARATION OF OPENING / ACKNOWLEDGEMENT OF COUNTRY

The Presiding Member, Emma Cole, declared the meeting open at 6.00pm and read the following Acknowledgement of Country statement:

"The City of Vincent would like to acknowledge the Traditional Owners of the land, the Whadjuk people of the Noongar nation and pay our respects to Elders past and present."

D--- 4

/ INICITATION 2023

SOUNCE DIVIELING NOTES

#### 2 APOLOGIES / MEMBERS ON APPROVED LEAVE OF ABSENCE

Cr Suzanne Worner is on approved leave of absence from 15 February 2023 to 28 March 2023, but attended the meeting electronically.

#### 3 PUBLIC QUESTION TIME AND RECEIVING OF PUBLIC STATEMENTS

The following is a summary of questions and submissions received and responses provided at the meeting. This is not a verbatim record of comments made at the meeting.

#### 3.1 John Viska of North Perth – Item 8.4

- Spoke about the Hyde Park Conservation Plan AGM motion that is in this agenda.
- Mentioned that the conservation plan is important because it maintains and conserves the significance of Hyde Park, which has cultural significance as listed in the current conservation plan.
- Stated that the current management of Hyde Park is not according to the conservation plan.
- Stated that when the new document is commissioned people who have experience should be consulted, for example the Heritage Council WA, professional historical researchers, horticulturists and arboriculturists with heritage experience, heritage architects and input from community groups such as the WA Horticultural Council, WA Garden History Society and the local history centre.
- Mentioned that there are problems in the park with diseases and pests, so the conservation plan should be used as a working document to guide how the park is managed and the cultural significance is maintained.

The Presiding Member, Emma Cole, thanked Mr Viska for his comments.

#### 3.2 Marie Slyth of West Perth – Item 8.4

Marie submitted the below comments in writing, which she spoke to.

#### Marie Slyth of West Perth - Item 8.4

#### Motion 4.13(1) Creation of Cul-de-Sac - Local Traffic Impact

Following receipt of COV Administration's response to our request for protection of our Cleaver Character Area Streets, i.e. Florence Street, Carr Street, Strathcona Street and Hammond from the impact of unavoidable, inevitable further increased Rat running through our Streets, (together with timber carrying trucks), which will occur due to the approval of a Bunnings store on the corner of Cleaver and Newcastle Streets, we find it hard to believe that Council's review of our recommendation that a Cul de Sac be installed near the bottom of Strathcona Street, would have no material impact. We consider it would be the most effective way to protect our streets for the future.

We local people live here and know what is happening on a daily basis. We are already suffering (as stated in the original Motion) from daily increased Rat running from jam packed Vincent Street – with vehicles turning left into Florence Street, then left into Carr Street and then right into Strathcona Street - sometimes at speeds of up to 50 kph in their hurry to get to Newcastle Street, to avoid the Loftus and Vincent Street lights which at both morning and late afternoon to evening peak hours are getting worse all the time, (noisy vehicles, Motor bikes and large trucks in both directions now hurtle at over 60 kph along Carr Streets between Charles and Cleaver Streets) (added into that now are road using e-scooters (at least these are dangerously silent) - at the state DAP meeting all this information was spelled out but ignored by the Board. (I would point out that Carr Street is not a main road) Safe Active 30 km has just become a joke in Strathcona Street, and 40 km in Carr Street is rarely observed. 30km in Florence Street seems to be more frequently observed. I have spoken to a number of neighbours who can't understand why Council is not going to help protect us from the Rat running through out streets. If only Council staff and councilors would come especially at peak hours and observe what we are saying they might wake up.

We wonder why Council has not put speeding lines across these streets to be able to believe what we local residents are trying to say.

D---- 5

Once Bunnings is completed, just what does Council intend to do to provide local residents with parking facilities - since there is bound to be an overflow into our local streets from Bunnings customers? At the outset of the Bunnings takeover, Council did state that the adjoining local area (i.e. Cleaver Character Area) would be looked after.

Admin's review statement re number of crashes in our area being other reason for denying our recommendation is not applicable - only a miracle that have been none in our area. Point to raise if number of accidents is to be considered is with the blocking off of Alma Road North Perth, how many accidents took place there?

#### Motion 4.13(2) - Removal of tree

This is my fourth attempt to have Council remove this huge Jacaranda tree the almost monthly increasing height of which branches, will now most certainly cause damage to my house as the north west powerful winds make the top branches of the trees lean over my front lawn far enough to reach and hit my front verandah.

My insurance company will not cover such damage when this happens as the tree stands on City of Vincent street verge. In Council's decision in failing to support my requested recommendation (as was approved at the Electors AGM) be aware that Council HAS NOT PRUNED THIS TREE IN MANY YEARS WHICH IS WHY IT IS CONTINUING TO GROW TO SUCH A RIDICIULOUS HEIGHT. My request is that the tree be removed and replaced by a tree that can be pruned in accordance with Council's policy. Accordingly I ask that my request be supported. Thank you in anticipation – Please help me to protect my Cat. B Heritage listed house.

#### Motion 4.4 Britannia Reserve Pathway

electric (e scooters) ebikes eskateboards e roller-skates one-wheel escooters and hoverboards using PEDESTRIAN PATHWAYS Given the high risk erideables now create for ordinary pedestrians and especially disabled people and elderly people - surely all must now be required to register, pay the reg. fee as vehicle drivers on our roads must do, so that when such erideable users crash into a pedestrian on a regular footway – pathway, they must be held liable for the injuries they cause - as applies in all road vehicles accidents.

We all have to pay our rates for out footpaths so why if erideables are taking away the safety of walking on our footpaths should such users escape registration.

So far I have just missed (by a whisker) being hit by e scooter riders on my local Carr Street footpath when stepping on the footpath outside my gate. Why should Council support dangerous e-rideable users when footpaths were not created for such users, which now seek to claim free benefits?

The Presiding Member, Emma Cole, thanked Ms Slyth for her comments.

#### 3.3 Penny Hutchison of West Perth – Item 8.4

- Anxious about the rat running down Florence street onto Carr street and onto Strathcona street.
- It would inconvenience residents to have a cul-de-sac, but it is a necessity before Bunnings is built and the traffic increases.
- Implores Council to listen to the residents.

The Presiding Member, Emma Cole, thanked Ms Hutchison for her comments. Mayor Cole asked Manager Policy & Place if she could investigate if the transport study that is to be undertaken for the Pickle District Local Panning Framework will take into consideration the residential streets on the other side of Newcastle Street?

Manager Policy & Place has provided the below response:

D---- 0

COUNCIL DIVIELING NOTES

The West Perth traffic study will give the City a better understanding of traffic in the area. However specific investigations into these residential streets cannot be requested to be included in the scope at this stage as it is outside the Perth Parking Management Area (PPMA). Until the legislation is revised monies cannot be spent on areas outside of the PPMA.

#### 3.4 Joshua Carmody of Perth– Item 5.1

From Planning Solutions representing the neighbours of the development.

- They are concerned about the overshadowing that will be caused if approved, three of the units will be overshadowed by greater than 70 per cent, with one of them overshadowed by 92 per cent, the north facing living rooms throughout winter will be dark and they will need to have internal lighting on during the day.
- Overshadowing is only acceptable if the solar access to adjoining properties is protected, it is clear that the access to outdoor areas will not be protected, particularly during winter.
- The only one asked to compromise are the neighbours.
- Requests that Council refuse this application, or defer so that applicant can achieve meaningful compromise to protect their amenity.

The Presiding Member, Emma Cole, thanked Mr Carmody for his comments.

#### 3.5 Louise Schneider of Mt Lawley – Item 6.1

- Spoke to the petition submitted and requests that Council approve the suggested changes to resident parking, implementation of resident parking on the south of the street.
- Main Roads have identified the intersections with Harold and Beaufort Streets as blackspots and funding is available this financial year to implement measures to mitigate traffic events, but the residents are concerned that even with these measures it will not alleviate the traffic management concerns raised in the petition, with the anticipated increase in traffic volume expected from the imminent opening of Challis development, and the continued use of the roads as a rat run.
- Requests a traffic calming warrant check after the opening of the Challis development to assess if any other measures, such as the request of making the street one way, need to be investigated.

The Presiding Member, Emma Cole, thanked Ms Schneider for her comments.

#### 3.6 Peter Mrdja of Perth – Item 5.1

- Stated he is with Urbanista Town Planning representing the applicants.
- The application process comenced in December 2021, since then there have been three design reviews and several rounds of advertising and requests for infromation.
- Stated that this is way longer than the required 90 day determination period.
- The assessment process for grouped dwellings is very slow.

The Presiding Member, Emma Cole, interrupted Mr Mrdja to ask him to restrict his comments to the specifics of the application in question.

- With respect to overshadowing, the fig tree overshadows the existing development for more than the 50 per cent that is proposed, this cannot be changed.
- The application is supported by the DRP.

The Presiding Member, Emma Cole, interrupted Mr Mrdja to advise him that his allocated time was up, and invited him to speak to the Council Meeting next week, or to send through an email.

#### 3.7 Ashlee La Fontaine of North Perth - Item 8.4 (Item 4.12)

At the AGM I proposed, on behalf of my community, that ratepayers within the previous Highgate East underground power project area be refunded or credited towards their rates next year. This motion was carried but Administration's response here does not support it on the reasoning that all funds that remain in

D----

#### 

1 111/11/011 2020

the underground power reserve at the completion of the project will be able to be used to support other projects at the City, subject to a decision from Council.

I'd like to ask, firstly, how much money is the City expecting to accrue in the underground power reserve at the completion of the project, and secondly, given the cost of living pressures ratepayers are currently under, lifting rates should have been a last resort. Why was this funding model selected instead of the previous loan model which charged interest only to those who chose to defer payments to cover their underground power?

A response to this query has been provided in Item 8.4, later in these notes.

The Presiding Member, Emma Cole, thanked Ms La Fontaine for her comments.

#### 3.8 Dudley Maier of Highgate – Items 8.4 and 7.4

#### Item 8.4 (Item 4.16(3))

I am disappointed but not surprised with the response about the suggestion about making it easier for residents to deal with eWaste. It is unrealistic to suggest that people are going to drive all the way to Tamala Park or Balcatta or use the Verge Valet service at \$200.00 a pop, to dispose of a computer screen or laptop or some computer equipment, it is just unrealistic. It is not about setting up your own recycling centre as suggested by the staff, it is more about providing a big box somewhere that people could drop off stuff, somewhere that is convenient and just having a staff member take it somewhere to Osborne Park near the City's depot and deal with it. It's no big deal.

A response to this query has been provided in Item 8.4, later in these notes.

#### Item 8.4 (4.16(4)

In relation to clarifying who can speak on behalf of Council the Administration response was that "*It is also available to non-DAP Elected Members to attend and speak at DAP meetings in either their private capacity as residents and ratepayers, or as a Council Member representing the interests of electors, ratepayers and residents of the district.*"

It is not about speaking, it is about purporting to speak on behalf of the City or Council without the Council first having taken a formal position. As an example, the Mayor recently spoke on the Bunnings proposal on behalf of the City, without first formally consulting the rest of Council. She was against the proposal, so what happens if another councillor had gone along and said they were speaking on behalf of the Council and they thought the development was good and should be supported, particularly if the Mayor had not been at that meeting.

#### Item 8.4 (4.15(2))

In the Commercial Waste motion response there is a statement that "... the rate in the dollar for Commercial rates now sitting at 19% lower than Residential rates."

This either demonstrates a lack of understanding of how rates work or is intended to incorrectly suggest that businesses have been treated favourably. The different rates in the dollar simply reflect the inconsistent changes to the relative GRVs about 3 years ago. It's like trying to imply that the rates in Claremont are cheaper than in Vincent because the rate on the dollar is 6.86c, whereas Vincent is 25 per cnt higher at 8.5c on the dollar. The reality is the average rate in Claremont is \$2370, Vincent is \$1720.

#### Item 7.4

The CEO's commitment that the \$20.5M capital works would be spent this year has been blown out of the water. Attachment 5 shows that just under \$1M of ratepayers money was not needed this financial year. There is also an acknowledgement in the report about the \$1M mistake in the opening surplus but there is no explanation, it is almost as if it is of no real concern, so my questions are:

How did the \$1M variance come about and when were the staff first aware of it?

There is also the fact that the surplus is not transparently carried forward to reduce next year's rates. This about accounting practices that nobody can follow.

There is also a recommendation to put \$1.5M in underground power reserve, effectively obtaining bridging finance for the project before you have even decided on a funding model, so it looks like it is far too early and the surplus should have been carried forward until the decision has been made.

A response to this query has been provided in Item 7.4, later in these notes.

D--- 0

CONVICE DIVIELING NOTES

The Presiding Member, Emma Cole, thanked Mr Maier for his comments.

#### 3.9 Marco Vittino of Perth – Item 8.6

- Stated he is the director of a small architectural business.
- Refers to Attachment 7 of the Infobulletin, Register of Applications Referred to the Metro Inner-North Joint Development Assessment Panel.
- Item 5 of that report, 139 141 Lake Street, Perth he represents over 100 local residents and users
  of adjacent Stuart Reserve, who do not support this application. Details of the objections have been
  submitted in writing but in summary they relate to scale, amenity, safety and sustainability.
- Does the City think it is appropriate to recommend the approval of a scheme which is not compliant with or respectful of the long term vision for the area and will result in overdevelopment of the site beyond what the City's own policy is deemed to be allowable and acceptable in this location?
- Would Elected Members be willing to undertake a collective site visit to consider their concerns?

#### The Presiding Member, Emma Cole, thanked Mr Vittino for his comments.

Executive Director Strategy & Development advised that the application has been out for community consultation and has now closed. The responsible authority report is due the start of April, at this stage. The Executive Director stated that he is happy to facilitate a meeting between Council Members, Administration and residents to discuss the proposal, answer any questions and help residents understand the process around the JDAP consideration of the proposal. Mayor Cole queried how many submissions had been received, but that information was not immediately at hand.

The following questions and statements were submitted in writing prior to the meeting:

#### Chandra Woodley of Leederville – Item 5.3

I'd just like to raise a concern about how the business will maintain the peace/noise at the venue please? It's been good lately but in the not so distant past, there has been a lot of anti-social behaviour outside the front and back of the restaurant causing a lot of noise.

#### James Penman of Mt Lawley – Item 6.1

I am a resident of Harold Street that is affected by the current traffic situation. I would like to thank the councillors and council staff who attended a meeting with representatives of Harold Street. I have reviewed the briefing note and I would like the councillors to consider the following feedback when assessing next steps:

- I support the suggestions for reallocation of loading and taxi zones along Beaufort St which can be implemented in a short timeframe.
- The traffic survey dated 4 August 2021 referenced in the response is likely to significantly
  misrepresent the current (and future) state of traffic flows along Harold Street. The survey was
  undertaken: 1) on a weekday only and before "The Beaufort" venue was operational, 2) without the
  additional flows from the Challis apartment block using Harold St, and 3) during the COVID-19
  pandemic when restrictions are likely to have reduced general activity in the area. Basing decisions on
  this outdated data risks a compromised solution being delivered. I support an updated traffic survey
  being conducted before additional treatments are proposed.

## The Manager Engineering has clarified the duration of the traffic survey in the report, being 28 July to 4 August 2021.

 It is not clear from the proposed blackspot treatment if right hand turns will be prohibited from Beaufort St into Harold St; however, from the geometry of the proposed traffic island extension shown on the plan, it appears that right hand turns into Harold St would still be allowed. If this is the case, it is likely to exacerbate issues as all traffic travelling along Harold St (Lord to Beaufort) trying to reach Vincent St would be directed to travel via Harold St (Beaufort to Vincent) as opposed to the current arrangement where a portion of the traffic is able to turn right onto Beaufort St and then left into Vincent St.

D---- 0

-

The Manager Engineering has clarified that preventing southbound right hand turns from Beaufort Street into Harold Street will be considered as part of the proposed Traffic Calming Warrant investigations.

## Anthony Dowling of Leederville - Item 5.3 (with attachments, not included)

- 1. We are the owners and residents of 105 Richmond Street Leederville, which is located directly behind 209 Oxford Street Leederville, separated only by a 3 metre wide right-of-way (ROW).
- 2. We have been for the past 3 and ¼ years and are continuing to be directly and adversely impacted by the shisha lounge use being carried out at the rear of 209 Oxford Street Leederville.
- These adverse impacts and our associated concerns with the proposed development are set out in our letter and submission dated 16 August 2022 to the advertised development application, copies of which are attached.
- 4. We are very strongly supportive of the City's administration recommendation for Council to refuse to approve the development application, and concur with the recommended grounds of refusal. However, we also consider the failure by the applicant to propose any onsite car parking ought to be added as a ground of refusal.
- 5. We strongly urge Council to refuse to approve the development application, and to take steps for the unauthorised shisha bar use to immediately cease and any associated unauthorised structures be promptly removed.
- 6. Notwithstanding statement 4 above we do **take issue** with the administration's comment in the report on the application that 'while it is expected that those abutting a Regional Centre zone would be afforded a reduced level of amenity compared to a property that is centrally located within a Residential zone ...' and as also asserted by the applicant in response to the submissions made on the proposal.

The City's planning scheme does not make any distinction nor contain any provision or requirement about the level or degree of amenity to be enjoyed by residents in a residential zone. People residing in one part of a residential zone ought to be able to enjoy an equitable level of amenity afforded to people living in another part of the same zone.

We note the City's planning scheme has a **Residential** zone objective 'To enhance the amenity and character of the residential neighbourhood by encouraging the retention of existing housing stock and <u>ensuring new development is compatible within these established areas</u> (our emphasis)'.

Whilst we understand that the part of the objective 'to ensure new development is compatible within these established areas' may specifically refer to new development within the Residential zone itself, we consider it incumbent upon a proponent of development fringing an existing residential zone - and the City itself in assessing and determining whether to grant approval to such development - to ensure that the development will be compatible with residential living being carried out from within lawfully established housing in an adjoining residential zone.

We contend that the expectation of a lesser residential amenity would only apply to new residents occupying a housing component that forms part of say, a mixed use development under a Regional Centre type zoning.

Please be aware that we have been permanently residing at 105 Richmond Street since 2016, long before Shesh Besh established its shisha lounge in late 2019, and prior to that had no issue with or suffered any adverse amenity impacts from previous uses carried out upon 209 Oxford Street.

- 7. We have many times contacted the proprietor of Shesh Besh requesting the noise levels and the 'din' associated with the shisha lounge use to be toned down but to date this has been ignored and been to no avail.
- Regardless of the views held by the applicant (proprietor) about shisha smoking, the odour from smoking shisha is pungent and unpleasant to us, and can be smelt from inside our house when our windows nearest to the shisha lounge are open, and from within our front carport.

## We should not have to put up with or tolerate this.

9. Whilst we support the recommendation to refuse to approve the shisha lounge use, we have **no objection to the restaurant use continuing as per presently carried out**. However, we would object to any proposed expansion or intensification of this use towards the rear of 209 Oxford Street where this will result in continuing unacceptable adverse amenity impacts being suffered by us.

10. Notwithstanding the administration's report on the development proposal, there are a number of questions we still have about the proposal that hopefully the City can satisfactorily address.

These are as follows:

#### Questions

- 1. Can the City please explain how the unauthorised shisha lounge use is able to continue to operate and carry on whilst it has no development approval from the City to do so? If it is currently an unauthorised use surely it cannot continue until such time as the City has determined the development application, or the State Administrative Tribunal (SAT) has determined the application in the event that the applicant applies to the SAT to review a decision by Council to refuse to approve the development application?
- 2. If Council on the other hand decides to ultimately approve the development application against the recommendation to refuse to approve it, will Council provide reasons and/or the basis upon which approval is granted?
- 3. We note from the administration's report on the application that the shisha lounge holds a retail tobacco licence to sell shisha. How can this be when the shisha lounge has no development approval to carry out the smoking of shisha within its premises?

Whilst this might be a question for the **Tobacco Compliance Branch** of the WA Department of Health **to specifically answer** has the City's administration queried or questioned the Tobacco Compliance Branch about this situation, and if so, what was its response?

4. Based on the information provided on the WA Department of Health's 'Shisha and the Law' publication (copy attached), and given the shisha lounge's current set-up, we consider that the shisha lounge falls within the meaning of an 'enclosed public place' and thus would not be permitted.

Has the City sought advice/confirmation from the WA Department of Health as to whether the proposed shisha bar is deemed an 'enclosed public place' pursuant to the *Tobacco Products Control Act (2006)* and/or the *Tobacco Products Control Act Regulations 2006*?

With reference to the definition of an 'enclosed public place' in the attached WA Department of Health publication is **more than 50%** of the current shisha lounge enclosed by walls or other structures or coverings?

In any event, would not the applicant's proposal to provide a 2.4 metre high barrier wall along the northern and western walls of the shisha lounge **constitute** the lounge being determined as an 'enclosed public place'?

5. In assessing the development application against relevant local planning scheme/policy provisions why has the administration determined that **no additional onsite car bays are warranted**, and thus **have not been included as a ground of refusal**?

Whilst we can perhaps entertain some parking supply concession being applied to the proposed development surely the accommodation of **50 additional patrons** (additional to the current restaurant use) upon the premises **seriously warrants the provision of some additional onsite parking bays**?

After all, premises contiguous with 209 Oxford Street (between Richmond and Melrose Streets) have provided some onsite parking bays – why is the shisha lounge any different in this respect?

We note too that the administration's report states that under the City's draft *Leederville Precinct Structure Plan* (LPSP) that **up to 2 onsite car bays can be provided onsite**. If these can't be provided onsite (and the applicant is **unwilling to make an alternative cash-in-lieu payment**) then the **non-provision of at least 2 onsite car bays** should be included as **a ground of refusal**.

We wish to add that prior to the development of the shisha lounge commencing there was **space available at the rear of 209 Oxford Street for onsite car parking**, notwithstanding that the current eating house approval required no onsite car parking.

The Fiore family – the owner and operator of a café that was being carried out upon 209 Oxford Street and which preceded the Shesh Besh development used to park at **least 2 cars at the rear of 209 Oxford Street when the café was operational**.

As City ratepayers we consider the granting of any **substantial onsite car parking provision concession** (especially up to **100%**), for **both** the restaurant use and the shisha lounge will be **unfair and inequitable** to City ratepayers, and other approved uses/businesses that have had to provide

onsite car parking bays. We contend that this will also be an **unreasonable and unacceptable** subsidisation of a private 'for profit' business/enterprise.

- 6. Notwithstanding that the City does not accept the acoustic report accompanying the development application, wouldn't the City require the applicant to provide specific details as to the type of material the proposed extended barrier walls will be constructed of in order to assess whether noise generated from the shisha lounge use will accord with the assigned outdoor noise target level?
- 7. Similarly too, wouldn't the City **assess the fire risk** to both patrons of the shisha lounge, occupants of other adjoining and adjacent uses, and adjoining and adjacent properties from the **flammable materials currently used in the ceiling and along the walls of the shisha lounge**?
- 8. Surely these assessments (in Q's 6 and 7) are required to inform Council as to whether the proposal is able to comply with clause 67(2)(r) of the *Planning and Development (Local Planning Schemes) 2015* which concerns the 'suitability of the land for the development taking into account the possible risk to human health or safety'?

A response to this query has been provided in Item 5.3, later in these notes.

There being no further speakers, Public Question Time closed at approximately 6.28pm.

Responses to the questions asked are in the relevant item below.

## 4 DECLARATIONS OF INTEREST

Cr Dan Loden declared an impartiality interest in Item 5.6 Amendment to the Trees of Significance Inventory to include the Jacaranda tree at No. 59 Ellesmere Street, Mount Hawthorn. The extent of his interest is that he is a resident of the street and friends with adjoining neighbours.

Cr Ross loppolo declared a proximity interest in item 7.1 Financial Statements as at 31 January 2023 and Item 7.2 Authorisation of Expenditure for the Period 1 January 2023 to 31 January 2023. The extent of his interest is related to any expenditure on City of Vincent Administration Building and Leederville Early Childhood Centre at 244 Vincent Street, Leederville, as his residential property is in direct proximity to those locations.

- -
- 5.1 NO. 109 (LOT: 100; D/P: 43470) PALMERSTON STREET, PERTH PROPOSED FOUR GROUPED DWELLINGS

Ward:	South
Attachments:	<ol> <li>Consultation and Location Plan</li> <li>Development Plans</li> <li>Applicant Justification</li> <li>Environmentally Sustainable Design Assessment</li> <li>Context Analysis</li> <li>Development Perspectives</li> <li>Arboricultural Report</li> <li>Minutes of 15 November 2022 Ordinary Council Meeting - Item 9.1</li> <li>Previously Considered Development Plans</li> <li>Objection to Proposal from Planning Consultant</li> <li>Applicant Response to Objection from Planning Consultant</li> <li>Summary of Submissions - Administration Response</li> <li>Overshadowing Analysis</li> <li>Visual Privacy Analysis</li> </ol>
	15. Determination Advice Notes

#### **RECOMMENDATION:**

That Council, in accordance with the provisions of the City of Vincent Local Planning Scheme No. 2 and the Metropolitan Region Scheme, APPROVES the development application for Four Grouped Dwellings at No. 109 (Lot: 100; D/P: 43470) Palmerston Street, Perth in accordance with the plans in Attachment 2, subject to the following conditions, with the associated determination advice notes in Attachment 15:

1. Development Plans

This approval is for Four Grouped Dwellings as shown on the approved plans dated 16 December 2022 No other development forms part of this approval;

2. Boundary Walls

The surface finish of boundary walls facing No. 107 Palmerston Street, Perth shall be of a good and clean condition, prior to the occupation or use of the development, and thereafter maintained, to the satisfaction of the City. The finish of boundary walls is to be fully rendered or face brick, or material as otherwise approved, to the satisfaction of the City;

3. External Fixtures

All external fixtures, such as television antennas (of a non-standard type), radio and other antennae, satellite dishes, solar panels, external hot water heaters, air conditioners, and the like, shall not be visible from the street(s), are designed integrally with the building, and be located so as not to be visually obtrusive to the satisfaction of the City;

- 4. Colours and Materials
  - 4.1 Prior to the issue of a building permit, a schedule detailing the colours, materials and finishes of the development must be submitted to and approved by the City.

The schedule is to include the use of 'San Selmo Reclaimed Bricks' or similar colour for the face brick portions of the development as indicated on the approved plans, to the satisfaction of the City.

The development must be finished and thereafter maintained in accordance with the approved schedule of colours and materials, prior to occupation of the development and to the satisfaction of the City; and

4.2 The meter boxes are to be painted the same colour as the wall they are attached so as to

D---- 40

1 10/11/011 2020

not be visually obtrusive, to the satisfaction of the City;

- 5. Landscaping
  - 5.1 Prior to the issue of a Building Permit, a detailed landscape and reticulation plan for the development site and adjoining road verge, to the satisfaction of the City, shall be lodged with and approved by the City. The plan shall be drawn to a scale of 1:100, be generally in accordance with the landscaping plan dated 16 December 2022 and show the following:
    - 5.1.1 The location and type of existing and proposed trees and plants;
    - 5.1.2 Areas to be irrigated or reticulated; and
    - 5.1.3 The provision of an additional landscaping area containing two trees as marked in red on the approved plans. The tree species are to be consistent with the City's Tree Selection Tool so as to maximise the provision of canopy coverage and to the satisfaction of the City;
  - 5.2 All landscaping works shall be undertaken in accordance with the approved plans dated 16 December 2022, as modified in Condition 5.1.3, prior to the occupancy or use of the development and maintained thereafter to the satisfaction of the City; and
  - 5.3 No verge trees shall be removed without the prior written approval of the City. Verge trees shall be retained and protected from damage including unauthorised pruning to the satisfaction of the City. Prior to any pruning of verge trees, an arborist report shall be prepared by the landowner and submitted to the City;
- 6. Privacy Screening

Prior to occupancy or use of the development, all privacy screening shown on the approved plans shall be installed and shall be visually impermeable and is to comply in all respects with the visual privacy requirements of the Residential Design Codes, to the satisfaction of the City;

7. Sight Lines

Walls, fences, and other structures truncated or reduced to no higher than 0.75 metres within 1.5 metres of where walls, fences, other structures adjoin vehicle access points where a driveway meets a public street, with the exception of:

- One pier at max width of 0.4 metres x 0.4 metres and 1.8 metres height, with decorative capping permitted to a height of 2.0 metres;
- Infill that provides a clear sight line;
- If a gate is proposed:
  - When closed: a min of 50 percent unobstructed view; or
    - When open: a clear sightline;

unless otherwise approved by the City;

8. Front Fence

Fencing infill panels above the approved solid portions of fence shall be visually permeable in accordance with the Residential Design Codes Volume 1, to the satisfaction of the City;

- 9. Car Parking and Access
  - 9.1 The layout and dimensions of all driveways and parking areas shall be in accordance with AS2890.1;
  - 9.2 All driveways, car parking and manoeuvring areas which form part of this approval shall be sealed, drained, paved and line marked in accordance with the approved plans prior to the first occupation of the development and maintained thereafter by the

OUTINE BRIEFING NOTES

owner/occupier to the satisfaction of the City;

- 9.3 No goods or materials being stored, either temporarily or permanently, in the parking or landscape areas or within the access driveways. All goods and materials are to be stored within the buildings or storage areas, where provided;
- 9.4 The new crossover to Palmerston Street shall be reduced to a maximum width of 3 metres to maximise the separation from the existing verge tree; and
- 9.5 Prior to the first occupation of the development, the redundant or "blind" crossovers shall be removed, the verge area landscaped, and the kerb made good to the City's specifications and to the satisfaction of the City, at the applicant/owner's full expense;
- 10. Tree Protection

Prior to the issue of a Building Permit a Tree Protection Plan prepared in accordance with Australian Standard AS4970-2009 shall be submitted and approved by the City. The Tree Protection Plan is to include details of the construction methods for works to be undertaken on site to minimise impact on the Moreton Bay Fig situated in Robertson Park and adjacent to the northern boundary of the subject site. The Tree Protection Plan shall include the following details:

- Fencing of the Tree Protection Zone (TPZ) and Structural Root Zone, as defined in the Arboricultural Report stamp dated 8 June 2021, for the duration of works to avoid compaction and root severance;
- Methodology and construction details for site grading, retaining walls and boundary fencing within the TPZ;
- Location and construction methodology for utility trenching to minimise impact on TPZ;
- Soakwells and stormwater pipes within the TPZ to be manually excavated to avoid root severance;
- Construction methodology for footings of Units 3 and 4 within the TPZ to minimise impact on the tree roots; and
- Driveway to be manually compacted.

The recommendations of the Tree Protection Plan shall be implemented and complied with for the duration of the construction of the development, to the satisfaction of the City;

11. Construction Management Plan

A Construction Management Plan shall be lodged with and approved by the City prior to the issue of a Building Permit. This plan is to detail how construction will be managed to minimise disruption in the area and shall include:

- The delivery of and delivery times for materials and equipment to the site;
- · Storage of materials and equipment on site;
- Parking arrangements for contractors and sub-contractors;
- The impact on traffic movement;
- Dilapidation report of the nearby properties at Nos. 107 and 116 Palmerston Street, Perth;
- Notification to affected land owners; and
- Construction times.

The management plan shall be complied with for the duration of the construction of the development; and

12. Stormwater

All stormwater produced on the subject land shall be retained on site or connected to the City's drainage system at the expense of the applicant/landowner, to the satisfaction of the City.

-

## MAYOR COLE:

Could Administration please advise on the nature of the overshadowing from the fig tree. Is the overshadowing dense or dappled in nature?

## MANAGER DEVELOPMENT & DESIGN:

The canopy of the fig tree is relatively dense in nature, but does provide for some dappled sunlight as shown below. When the sun is at a lower angle during winter, the tree provides a more dense shadow. This is because the light has to pass through more of the canopy.



View from No. 107 Palmerston Street Looking North

View from Fig Tree Looking South West

#### ADDITIONAL INFORMATION:

Residential Design Codes Volume 1 – Medium Density

On 23 February 2023, the State Government publicly released amendments to State Planning Policy 7.3 – Residential Design Codes Volume 1 to incorporate Part C – Medium Density. This Part will apply to grouped dwellings in areas coded R30 and above, such as the subject site.

These amendments have not been gazetted and are not yet operational. The assessment of this application continues to be against the provisions of the current R Codes. Where deemed-to-comply provisions are not met, the assessment is required to be undertaken primarily against the design principles of the existing R Codes, with due regard given to relevant design principles of Part C – Medium Density also.

The Legal/Policy and Comments sections of the officer report have been updated to reflect this.

D---- 40

## 6.1 HAROLD STREET - RESPONSE TO PETITION

3.

- 1. Harold Street Petitions (2) Confidential
- 2. Design Drawing
  - Plan No. 3749-CD-01 Proposed loading zone Beaufort St & Harold St

#### **RECOMMENDATION:**

Attachments:

That in response to a petition received by the Council on 14 February 2023 in relation to Local Area Traffic Management and parking issues on Harold Street, Mount Lawley, Council:

- 1. NOTES the current approved Main Roads WA funded Blackspot project which has investigated and mitigates road safety issues (crashes) at the intersection of Harold Street and Beaufort Street;
- 2. REQUESTS Administration to complete a Traffic Calming Warrant check and if warranted, design a treatment to be delivered which addresses road safety issues (speeding, driver behaviour etc) on Harold Street between Vincent Street and Beaufort Street; and
- 3. CONSULT with residents about implementing a residential parking only zone on the north side of Harold Street between Vincent Street and Beaufort Street.
- 4. APPROVES the following minor parking restriction improvements and amendments:
  - 4.1 Convert the 1/4P on Beaufort Street, outside The Beaufort, to a Loading Zone during the day, 7.00am to 4.00pm, Monday to Friday and Taxi Zone at all other times, clearway times excepted, Plan No. 3749-CD-01 (Attachment 3); and
  - 4.2 Convert the Loading Zone on the south side of Harold Street, corner of Beaufort Street, to 2P at all times, Plan No. 3749-CD-01 (Attachment 3).

## MAYOR COLE:

Recommendation – consider the resident only parking on north side of the street – but residents want it on the south? What is the rationale for the side of the street? Are there more bays on the north?

#### MANAGER RANGER SERVICES:

North – 15 bays (15 Residences) South – 26 bays (6 Residences)

#### MAYOR COLE:

Recommendation talks about consulting about parking, but not under consultation section of the report?

#### MANAGER RANGER SERVICES:

Report amended to reflect consultation in implications to consider.

## MAYOR COLE:

Black spot funding - talks about inform, is that still valid in the strategy?

#### MANAGER ENGINEERING SERVICES:

Has been included in the report. While <u>specific</u> blackspot measures to mitigate risk of vehicle crashes and resultant harm to people are subject to an 'Inform' approach in the Community and Stakeholder Engagement Strategy (i.e., There is no ability to influence the decision to undertake a traffic management intervention), there is an opportunity for the Community to provide feedback on the project generally and make suggestions around the delivery and 'aesthetics' of a blackspot project.

#### CR LODEN:

When did we introduce the resident only parking on Mary Street? When was the last time the Council introduced resident only parking?

## 7 MARCH 2023

## MANAGER RANGER SERVICES:

12 Feb 2002 - Council introduced resident only parking to the south side of Mary St

12 Feb 2013 – Council approved (subject to consultation) for the north side to have 2P between William & Beaufort

14 May 2013 – Council deferred decision on 2P restriction to north side

11 June 2013 - Council approved 2P restriction on the north side, from the Church to Beaufort St

At 6.55pm Manager Ranger Services left the meeting and did not return.

7 MARCH 2023

#### 8.4 RESPONSES TO MOTIONS CARRIED AT THE ANNUAL GENERAL MEETING OF ELECTORS HELD ON 2 FEBRUARY 2023

#### Attachments: 1. Annual General Meeting of Electors Minutes 2 February 2023

**RECOMMENDATION:** 

# That Council NOTES and ENDORSES the responses provided by Administration to the General Business motions carried at the Annual Meeting of Electors held on Thursday 2 February 2023 for the reasons outlined in the report.

## MAYOR COLE:

Can the report have a list of motions with an index and recommendation?

## A/EXECUTIVE MANAGER CORPORATE STRATEGY & GOVERNANCE:

Report has been updated.

#### MAYOR COLE:

Item 4.1 - had we considered our colocation and community hubs and community notice board stating regular hirers

#### A/EXECUTIVE MANAGER CORPORATE STRATEGY & GOVERNANCE:

Administration will investigate if there is an opportunity to install a notice board outside the hall which lists all frequent hall users and has updated the report recommendation.

#### MAYOR COLE:

Item 4.2 – lots of information, doesn't clearly state what we already have could this be brought forward? Not supported or partially supported?

#### EXECUTIVE DIRECTOR STRATEGY AND DEVELOPMENT:

Response reviewed and recommendation updated.

#### MAYOR COLE:

Item 4.4 – Britannia Reserve – Has Administration considered the fact that cyclists are using the path to access the freeway – should the path be widened, or at least part of it? Motion 4.7 and 4.15 – recommendation is not supported, but reason notes that it is due to be considered by Council – does Administration think this should be updated?

#### MANAGER ENGINEERING:

Report has been updated.

#### MAYOR COLE:

Item 4.8 chemical sprays – council has sought quite a bit of information on this, complete elimination not supported because needed in eco zoning maintenance. Where is it being used for maintenance? Noted recently used at Britannia.

#### A/DIRECTOR INFRASTRUCTURE AND ENVIRONMENT:

Amendment proposed by Cr Hallett seeks further investigation and analysis of City's use of glyphosate, for report back to Council. Administration supports this Amendment.

## MANAGER PARKS:

The City's Parks Team employ integrated weed management techniques to control weeds and maintain garden areas within public open space. This includes the use of chemical control (including organic alternatives and glyphosate) as well as mechanical removal and suppression (such as mulching and dense planting).

Prior to undertaking chemical weed control, areas are assessed to determine the best method based on weed species present. Organic herbicide is the preferred option however, this is ineffective in the control of running grasses (such as those used in turfed areas) and woody perennial weeds. Therefore when these weeds are present, glyphosate is used to assist in weed control.

## CR IOPPOLO:

Item 4.12 - how much money is the City expecting to accrue in the underground power reserve at the completion of the project, secondly, given the cost of living pressures ratepayers are currently under, lifting rates should have been a last resort. Why was this funding model selected instead of the previous loan model which charged interest only to those who chose to defer payments to cover their underground power?

## CHIEF FINANCIAL OFFICER:

## How much money is the City expecting to accrue in the underground power reserve at the completion of the project?

The City is currently working with Western Power to determine a suitable rollout plan for underground power across the whole of the City of Vincent. The City is modelling various scenarios and after the preferred funding model has been chosen, we will be able to provide further guidance on the estimated future underground power reserve balances.

## Why was this funding model selected instead of the previous loan model which charged interest only to those who chose to defer payments to cover their underground power?

The City is currently exploring a number of options to be able to provide ratepayers with longer payback periods for the underground power project. All options are currently being considered including a debt funding model.

The City is reviewing its borrowing capacity in relation to the Western Australian Treasury Corporation guidelines, to determine the optimal debt levels to support the planned rollout by Western Power. Due to a large portion of the overhead network being due for replacement at a similar time, the City's ability to borrow is restricted and a level of reserves in combination with debt, will be required to support longer payback periods for ratepayers.

#### Marie Slyth of West Perth

If number of accidents is to be considered with the blocking off of Alma Road, North Perth, how many accidents took place there?

#### MANAGER ENGINEERING:

Through the Main Roads WA crash data there is one recorded accident at the corner of Alma Rd and Leake Street.

#### Marie Slyth of West Perth

Why should Council support dangerous e-rideable users when footpaths were not created for such users, which now seek to claim free benefits?

#### MANAGER ENGINEERING:

This has been included in the report.

#### MAYOR COLE:

Item 4.13 – could further information be incorporated talking to DoT traffic study. Can consideration be given to if no further investigation, then if bunnings progressed if this can be measured in this real time.

## MANAGER ENGINEERING:

This has been included in the report.

## MAYOR COLE:

Item 4.16 - verge valet can collect e-waste - clarify?

## MANAGER WASTE AND RECYCLING:

Point of clarification with respect to the City's Verge Valet system. Every residential ratepayer is entitled to one verge valet collection per financial year, as part of their annual rates. This Verge Valet™ service provides residents with year-round on-request access to a bulk collection service which is inclusive of e-waste items. To clarify, there is no additional charge for this service. If residents wish to purchase additional verge valet collections, i.e., above their annual allowance, the City's contractor offers a Verge Valet™ Extra Service – with applicable charges paid directly to the contractor. Please refer to the following link for details of the Vincent Verge Valet™ System and acceptable items.

Page 20

#### Vincent 6PP-DL.pdf (vergevalet.com.au)

With regards to the suggestion of "providing a big box somewhere that people could drop off stuff", this is not an appropriate option for the City. As previous experience with charity clothing drop-off points within the City has shown, positioning bins at unsecured locations results in antisocial behaviour, OSH issues and community complaints; hence why they have been removed for some years.

As outlined in the Council Briefing report, if the Verge Valet<sup>™</sup> system or Balcatta Recycling Centre (located 8.3km from City's administration building) is not a suitable alternative, there are also a number of local retail providers that offer drop off options for e-waste (under their Extended Producer Responsibility Programs). This e-waste return network and scope of e-waste inclusions is also likely to expand, with the National E-Waste Product Stewardship Scheme currently under review and the impending E-waste to Landfill Ban (scheduled for 2024).

## CR GONTASZEWSKI:

E-Waste – why do stations at supermarkets, etc accept and why a small e-waste point would not be appropriate?

## MANAGER WASTE AND RECYCLING:

Please refer previous response.

#### CR CASTLE:

Item 4.1 Lesser Hall - further info about proposed outdoor stage?

## A/DIRECTOR STRATEGY & DEVELOPMENT:

The Mount Hawthorn Hub Town Team have been discussing installing a stage at Braithwaite Park. This is only in the planning stage and discussions are continually being had on the feasibility. Therefore reference to the stage has been removed from Administration's response.

## CR HALLETT:

Motion 4.2.1 Development Green Space – is the admin comment correct? Has the City ever applied for funding for Hyde Park?

#### **EXECUTIVE DIRECTOR STRATEGY & DEVELOPMENT:**

This has been reviewed and updated.

#### CR HALLETT:

4.9 and 4.10 different comments - question vs statement

## A/EXECUTIVE MANAGER CORPORATE STRATEGY & GOVERNANCE:

At the AGM both motion 4.9 and 4.10 lapsed as there were no movers for the motion. the report has been updated to reflect the minutes which noted that 4.9 was a statement and no further action. 4.10 was a question and a response provided by administration.

#### CR HALLETT:

Hyde Park conservation plan? Extent of using plan in works?

### A/EXECUTIVE DIRECTOR INFRASTRUCTURE AND ENVIRONMENT:

In April 2004 Council adopted in principle the recommendations and guidelines contained within the conservation plan for the purposes of retaining and conserving the cultural heritage significance of Hyde Park, subject to consideration of other factors relating to economic, social and environmental matters.

The Plan is referred to in that context.

## MANAGER PARKS:

The City's Parks Team periodically refer to the Hyde Park Conservation Plan when undertaking parks infrastructure replacement and renewal projects to ensure selected designs and treatments are in keeping with the Plan.

Examples of infrastructure renewal projects where the Plan has been consulted include, but are not limited to, light pole renewal, pathway re-asphalting and installation of new park furniture.

## CR LODEN:

Menzies St Traffic - report spoke about vehicle movements - how many vehicles a day, which direction?

#### MANAGER ENGINEERING:

This has been added to the report.

#### CR LODEN:

Would the proximity to Angove Street make a difference to the cul-de-sac decision? If there was a high vehicle flow, around 1500, what would be the appropriate way to get an investigation for a remedy? Flag that if there are significant volumes, around 1500, will have an amendment.

#### MANAGER ENGINEERING:

Need to do more traffic modelling on stopping through flow traffic and MRWA need to be consulted as they would ultimately approve cul-de-sac's.

## CR LODEN:

Strathcona Street volume - can be provided vehicle movement data?

## MANAGER ENGINEERING:

The City has volumes for this area, and these are quite low. It has been created as a safe active street reducing the speeds to 30km/h. It would not warrant further traffic calming as it is a safe active street.

## CR WALLACE:

have we ever done any examination of residual effects on the soil from use of glysophates. Could we get some samples tested.

## MANAGER PARKS:

Parks Staff are trained in the safe handling and application of chemicals. Additional and refresher training is undertaken as required.

## At 7:21 pm, Cr Dan Loden left the meeting.

At 7:22 pm, Cr Dan Loden returned to the meeting.

	 NULLU	

1 IIIAINOIT 2023

#### 5.3 NO. 209 OXFORD STREET (LOT: 4; P:1239), LEEDERVILLE - PROPOSED CHANGE OF USE FROM EATING HOUSE TO RESTAURANT/CAFE AND UNLISTED USE (SHISHA BAR) AND ASSOCIATED ALTERATIONS AND ADDITIONS (EXISTING UNAUTHORISED DEVELOPMENT)

Ward: South

waru.	3000
Attachments:	1. Consultation and Location Plan
	2. Development Plans
	3. Cover Letter and Justification
	4. Acoustic Report
	5. Parking Management Plan
	6. Waste Management Plan
	7. Context Plan
	8. Summary of Submissions - Administration's Response
	9. Summary of Submissions - Applicant's Response

#### **RECOMMENDATION:**

That Council, in accordance with the provisions of the City of Vincent Local Planning Scheme No. 2 and the Metropolitan Region Scheme, REFUSES the application for Change of Use from Eating House to Restaurant/Café and Unlisted Use (Shisha Bar) and Associated Alterations and Additions at No. 209 (Lot: 4; P: 1239) Oxford Street, Leederville, as shown in Attachment 2, for the following reasons:

- 1. As a consequence of the location of the Unlisted Use (Shisha Bar), within an unenclosed patio at the rear of the subject site, proximity to adjoining residential and other sensitive land uses, operating hours and intensity of the Unlisted Use (Shisha Bar), the development:
  - 1.1 Would be inconsistent with the Objectives of the Regional Centre zone and subsequently Clause 18(4)(c) of the City of Vincent's Local Planning Scheme No. 2 and therefore not permitted. The development would be detrimental to the amenity of the adjoining properties because it would result in smoke, vapour and odour emissions associated with the use which would negatively impact adjoining properties;
  - 1.2 Would have an undue amenity impact on the adjoining residential and sensitive land uses, and would not be compatible with its setting in accordance with Clause 67(2)(m), (n), (r) and (x) of the *Planning and Development (Local Planning Schemes) Regulations* 2015);
  - 1.3 Would be inconsistent with the Aims of the City of Vincent's Local Planning Scheme No. 2, as the development would not protect and enhance the health, safety and general welfare of the City's inhabitants and the social, environmental and cultural environment, as the proposal has not demonstrated that the emissions associated with the use could be appropriately mitigated as outlined in reason 1.1 (Clause 67(2)(a) of the *Planning and Development (Local Planning Schemes) Regulations 2015*); and
- 2. Pursuant to Schedule 2, Part 9, Clause 67(2)(g) of the *Planning and Development (Local Planning Schemes) Regulations 2015*, the would not satisfy the Objectives of the City of Vincent Local Planning Policy: Restricted Premises Smoking for the following reasons:
  - 2.1 The development would not reduce the number of businesses whose primary purpose is the use of tobacco; and
  - 2.2 The would negatively impact on the amenity of the area, including existing sensitive land uses, by means of associated emission of harmful smoke, vapours and odour.
- At 7.25pm Manager Parks left the meeting and did not return.
- At 7.26pm A/Manager Corporate Strategy & Governance left the meeting

At 7.29pm A/Manager Corporate Strategy & Governance returned to the meeting

D---- 00

7 MARCH 2023

#### MAYOR COLE:

Request for responses to the public questions on notice please be provided in the briefing notes.

#### MANAGER DEVELOPMENT & DESIGN:

Administration's responses to public questions are provided in line below in *italics*.

1. Chandra Woodley of Leederville

I'd just like to raise a concern about how the business will maintain the peace/noise at the venue please?

#### MANAGER DEVELOPMENT & DESIGN:

Administration has recommended that the application be refused. The applicant has not provided operational details to demonstrate that the venue would not adversely impact the amenity of the adjoining residential properties. Adverse impact on the amenity of nearby properties is included as a reason for refusal.

- 2. Anthony Dowling of Leederville
- 1. Can the City please explain how the unauthorised shisha lounge use is able to continue to operate and carry on whilst it has no development approval from the City to do so? If it is currently an unauthorised use surely it cannot continue until such time as the City has determined the development application, or the State Administrative Tribunal (SAT) has determined the application in the event that the applicant applies to the SAT to review a decision by Council to refuse to approve the development application?

The City has directed the operator to cease the use and has advised the operator that continued operation of the Shisha Bar constitutes an offence under Sections 214 and 218 of the Planning and Development Act 2005. The operator has continued to operate the unauthorised use irrespective of this. The City has commenced prosecution proceedings for this offence.

2. If Council – on the other hand - decides to ultimately approve the development application against the recommendation to refuse to approve it, will Council provide reasons and/or the basis upon which approval is granted?

Yes. If Council were to approve the application, reasoning for that decision would be provided.

3. We note from the administration's report on the application that the shisha lounge holds a retail tobacco licence to sell shisha. How can this be when the shisha lounge has no development approval to carry out the smoking of shisha within its premises?

Whilst this might be a question for the **Tobacco Compliance Branch** of the WA Department of Health **to specifically answer** has the City's administration queried or questioned the Tobacco Compliance Branch about this situation, and if so, what was its response?

Development approval is not required to first be obtained for the Tobacco Control Branch of the Department of Health to issue a tobacco licence. The Department of Health's tobacco licensing process does not include a referral to local governments for confirmation as to whether a premises has the appropriate approval under the Planning and Development Act 2005.

Administration has queried this with the Tobacco Control Branch that has confirmed that the operator 'MKZD Pty Ltd' has a current tobacco licence.

4. Based on the information provided on the WA Department of Health's 'Shisha and the Law' publication (copy attached), and given the shisha lounge's current set-up, we consider that the shisha lounge falls within the meaning of an 'enclosed public place' and thus would not be permitted.

Has the City sought advice/confirmation from the WA Department of Health as to whether the proposed shisha bar is deemed an '**enclosed public place**' pursuant to the *Tobacco Products Control Act (2006)* and/or the *Tobacco Products Control Act Regulations 2006*?

With reference to the definition of an 'enclosed public place' in the attached WA Department of Health publication is **more than 50%** of the current shisha lounge enclosed by walls or other structures or

Page 24

#### 7 MARCH 2023

#### coverings?

In any event, would not the applicant's proposal to provide a 2.4 metre high barrier wall along the northern and western walls of the shisha lounge **constitute** the lounge being determined as an 'enclosed public place'?

Whether an area is an 'enclosed public space' is not an assessment under the planning framework, and is for the Tobacco Control Branch of the Department of Health to determine.

The Department has advised that they do not provide advice on development proposals. As such, Administration is unable confirm whether the Department would consider the Shisha Bar to be an enclosed public space after the installation of the acoustic barrier.

The Department has advised that they are unable to confirm if an assessment of whether the premises is an 'enclosed public space' has been undertaken.

Administration has referred the proposal and concerns about the current operations to the Tobacco Control Branch.

5. In assessing the development application against relevant local planning scheme/policy provisions why has the administration determined that **no additional onsite car bays are warranted**, and thus **have not been included as a ground of refusal**?

There would be no additional car parking demand generated as part of this application. This is because the rear alfresco area proposed to be used for smoking shisha has already previously been approved to accommodate the intended 50 patrons.

The subject site has development approval for an Eating House (Restaurant) use, including use of up to 130 square metres of the rear alfresco area. The plans approved by Council in 2000 showed seating for 64 patrons in this rear alfresco area, in addition to those within the building. Nil car parking bays being provided on site was approved as part of this.

This means that the proposal is not seeking to increase the number of patrons that would be accommodated within this area compared to what has previously been approved by Council and so no additional provision of car parking is required.

Pursuant to Clause 6 of the City's Policy 7.7.1 – Non-Residential Development Parking Requirements Policy, cash-in-lieu contributions are calculated based on the number of bays required on site, minus any previously approved car parking shortfalls. Council has previously approved a 41 car parking bay shortfall for the subject site and no cash-in-lieu contribution would be payable.

The Draft Leederville Precinct Structure Plan establishes a maximum car parking rate. There is no minimum standard prescribed. This means that it would allow for the provision of nil on site car parking bays.

6) Notwithstanding that the City does not accept the acoustic report accompanying the development application, wouldn't the City require the applicant to provide specific details as to the type of material the proposed extended barrier walls will be constructed of in order to assess whether noise generated from the shisha lounge use will accord with the assigned outdoor noise target level?

No, the City would not require specific details of the material if it was consistent with the recommendations of an acceptable acoustic report and where implementing the recommendations of that acoustic report was a condition of approval. This would ensure that noise target levels would be complied with.

The acoustic report that was submitted specified a variety of materials that would be capable of achieving the sound attenuation properties required, provided that a specific density of material was achieved. In this instance, Administration does not accept the recommendations of the acoustic report because it has not been prepared by a suitably qualified person and in the context of the subject site being located in close proximity (as near as 3 metres away) from noise sensitive residential land uses.

7) Similarly too, wouldn't the City assess the fire risk to both patrons of the shisha lounge, occupants of other adjoining and adjacent uses, and adjoining and adjacent properties from the flammable materials

Page 25

7 MARCH 2023

currently used in the ceiling and along the walls of the shisha lounge?

No, this is because the combustibility of structures is not assessed at the development application stage, and rather is a matter to be assessed under building legislation.

The application does not include details of materials to the lining the underside of ceiling and walls. Such works not affecting the external façade of a development would be exempt from the need to obtain development approval under the Planning and Development (Local Planning Schemes) Regulations 2015.

If the application were approved, an occupancy permit for the premises would be required to be obtained. Compliance with the National Construction Code would need to be demonstrated as part of this, including fire safety.

8) Surely these assessments (in Q's 6 and 7) are required to inform Council as to whether the proposal is able to comply with clause 67(2)(r) of the Planning and Development (Local Planning Schemes) 2015 which concerns the 'suitability of the land for the development taking into account the possible risk to human health or safety'?

Noise emissions from the premises has been included as a reason for refusal recommended by Administration and in the consideration of Clause 67(2)(r) of the Planning and Development (Local Planning Schemes) 2015. This is due to the acoustic report submitted not being accepted and not being able to be relied upon by Administration, including the recommended acoustic barrier materials.

Compliance with the National Construction Code for the use of materials would be required if the development was approved and would not affect the consideration of the suitability of the land for the development.

However, the potential impact of the noise on the amenity of adjoining properties has been included in the reasons for refusal. The fire risk to human health and safety would be associated with the consideration of the building works rather than the land itself.

SOUNDIE DIVIELING NOTES

	2020

5.2	NOS. 103-105 (LOT: 38; D/P: 28) SUMMERS STREET, PERTH AND NO. 34 (LOT: 1; D/P:
	62743) CHERITON STREET, PERTH - PROPOSED CHANGE OF USE TO CHILD CARE
	PREMISES (AMENDMENT TO APPROVED) TO INCORPERATE A CHANGE OF USE FROM
	SINGLE HOUSE TO CHILD CARE PREMISES INCLUDING ALTERATIONS AND ADDITIONS

Ward: South

Attachments:	1.	Location Plan & Advertising Area
	2.	Development Plans
	3.	Landscape Plan
	4.	Acoustic Report
	5.	Traffic Impact Statement
	6.	Operation Management Plan
	7.	Parking Management Plan
	8.	Waste Management Plan
	9.	Minutes of 20 September 2016 Ordinary Council Meeting - Item 9.1.1
	10.	Minutes of 17 November 2020 Ordinary Council Meeting - Item 9.3
	11.	Superseded Development Plans

#### **RECOMMENDATION:**

That Council, in accordance with the provisions of the City of Vincent Local Planning Scheme No. 2 and the Metropolitan Region Scheme, APPROVES the application for Change of Use to Child Care Premises (Amendment to Approved) at Nos. 103-105 (Lot: 38; D/P: 28) Summers Street, Perth, to incorporate a Change of Use from Single House to Child Care Premises including Alterations and Additions at No. 34 (Lot: 1; D/P: 62743) Cheriton Street, Perth in accordance with the plans shown in Attachment 2 dated 12 January 2023, subject to the following:

- 1. All conditions and advice notes detailed on development approval 5.2015.586.1 granted on 20 September 2016 and 5.2020.365.1 granted on 18 November 2020 continue to apply to this approval, except as follows:
  - 1.1 Condition 1 is to remain, except where amended to read as follows:
    - 1.1 A maximum of 90 children and 18 staff are permitted on site at any one time;
    - 1.3 The Child Care Premises subject to this approval must at all times be operated by the same proprietor on both properties, being Nos. 103-105 Summers Street, Perth and No. 34 Cheriton Street, Perth;
    - 1.4 The Child Care Premises must not operate independently of one another on the properties at Nos. 103-105 Summers Street, Perth or No. 34 Cheriton Street, Perth; and
    - 1.5 The Operation Management Plan shall be implemented at all times, to the satisfaction of the City;
  - 1.2 Condition 3 is to remain, except where amended to read as follows:
    - 3.1 A minimum of six car parking bays shall be provided on site;
    - 3.8 Prior to occupancy or use of the development on No. 34 Cheriton Street, Perth, the two on-site car parking bays shall be sealed, drained, paved and line marked in accordance with the approved plans, and completed to the satisfaction of the City. The two on-site car parking bays on No. 34 Cheriton Street, Perth, together with the existing four on-site car parking bays located on Nos. 103-105 Summers Street, Perth, as annotated on the approved plans, shall be maintained by the owner(s)/occupier(s);

- 1.3 Condition 4 is amended to read as follows:
  - 4. External Fixtures

All external fixtures shall not be visually obtrusive from Cheriton Street, Summers Street and neighbouring properties. External fixtures are such things as television antennas (of a non-standard type), radio and other antennas, satellite dishes, external hot water heaters, air conditioners, and the like;

- 1.4 Condition 6 is amended to read as follows:
  - 6. Parking Management Plan

The approved Parking Management Plan shall be implemented, and the development shall be carried out in accordance with the approved Parking Management Plan and approved plans, to the satisfaction of the City at the expense of the owners/occupiers;

- 1.5 Condition 7 is amended to include a new Condition 7.3 to read as follows:
  - 7.3 Prior to the submission of a Building Permit for No. 34 Cheriton Street, Perth, an updated acoustic report shall be submitted to the City to demonstrate compliance with the City's Policy No. 7.5.21 Sound Attenuation, and in order to assess compliance with the *Environmental Protection (Noise) Regulations 1997* for any selected plant, equipment and other potential noise sources. All recommended measures of the report shall be implemented during the operation of the subject site, to the City's satisfaction;
- 1.6 Condition 8 is amended to include new condition 8.3 to read as follows:
  - 8.3 Prior to occupancy or use of the development on No. 34 Cheriton Street, Perth, all works shown in the approved landscaping plan dated 19 January 2023 shall be undertaken in accordance with the approved plans. Landscaping on No. 34 Cheriton Street, Perth, shall be maintained in accordance with the approved plans, to the satisfaction of the City at the expense of the owners/occupiers;
- 1.7 Condition 9 is replaced with the following:
  - 9. Waste Management

The Waste Management Plan shall be implemented at all times during operation of the subject sites, to the satisfaction of the City; and

- 1.8 The following advice notes are added:
  - 1. Any external artificial lighting installations, including in carparks and common areas, are to comply with Australian Standard AS 4282-1997 'Control of the obtrusive effects of outdoor lighting' and must not be permitted to shine or reflect into other properties, creating a nuisance.

## NO QUESTIONS

D---- 00

1.

1 111/11/011 2023

## 7.5 OUTCOME OF ADVERTISING - YOUTH ACTION PLAN 2023-2026

Attachments:

- Youth Action Plan 2023-2026 Actions and Deliverables
- 2. YAP Survey Responses Report
- 3. Summary of Community Consultation Comments Received

**RECOMMENDATION:** 

That Council ENDORSES the Youth Action Plan 2023-2026 at Attachment 1

## NO QUESTIONS

Coordinator Community Development left the meeting at 7.34pm and did not return.

1 111-11011 2020

#### 8.6 INFORMATION BULLETIN

Attachments:

- 1. Minutes of the Tamala Park Regional Council Meeting held on 16 February 2023
- 2. Unconfirmed Minutes of the Mindarie Regional Council meeting held on 23 February 2023
- 3. Statistics for Development Services Applications as at the end of January 2023
- 4. Register of Legal Action and Prosecutions Monthly Confidential
- 5. Register of Legal Action Orders and Notices Quarterly Confidential
- 6. Register of State Administrative Tribunal (SAT) Appeals Progress report as at 23 February 2023
- 7. Register of Applications Referred to the Metro Inner-North Joint Development Assessment Panel - Current
- 8. Register of Applications Referred to the Design Review Panel Current
- 9. Register of Petitions Progress Report February 2023
- 10. Register of Notices of Motion Progress Report February 2023
- 11. Register of Reports to be Actioned Progress Report February 2023
- 12. Council Workshop Items since 30 November 2022
- 13. Council Meeting Statistics
- 14. Council Briefing Notes 7 February 2023

## **RECOMMENDATION:**

That Council RECEIVES the Information Bulletin dated March 2023.

## MAYOR COLE:

How many submissions had been received for the 139 – 141 Lake Street, Perth application?

## MANAGER DEVELOPMENT & DESIGN:

The City has received 49 submissions - 34 objection, 14 in support and one providing comment only.

The City has also received a petition with 118 signatures.

/ III/AIXOI 1 2023

## 6.3 WASTE STRATEGY PROJECT - TWO BULK HARD WASTE OPTIONS APPRAISAL – UPDATE VERGE VALET VINCENT TRIAL

Attachments: Nil

## **RECOMMENDATION:**

That Council:

- 1. NOTES the feedback from the Verge Valet Vincent Trial; and
- 2. APPROVES the extension of the current Verge Valet trial and contract for 12 months (July 2023- June 2024) noting that a further report will be presented to Council on the progress of the trial and associated bulk verge services in March 2024.

## NO QUESTIONS

At 7.58pm CEO left the meeting. At 8.00pm CEO returned to the meeting.

Manager Waste & Recycling left the meeting at 8.00pm and did not return.

#### 5.4 ADVERTISING OF AMENDED POLICY NO. 7.7.1 - NON-RESIDENTIAL DEVELOPMENT PARKING REQUIREMENTS AND PAYMENT IN LIEU OF PARKING PLAN

Attachments: 1. Local Planning Policy - Non-Residential Parking 2. Payment in Lieu of Parking Plan

RECOMMENDATION

That Council PREPARES:

- 1. an amendment to Local Planning Policy: Non-Residential Parking, included in Attachment 1, for the purpose of community consultation, pursuant to Schedule 2, Part 2, Clause 4(1) of the *Planning and Development (Local Planning Schemes) Regulations 2015*; and
- 2. the proposed Payment in lieu of Parking Plan, included in Attachment 2, for the purpose of community consultation, pursuant to Schedule 2, Part 9A, Clause 77K(1) of the *Planning and Development (Local Planning Schemes) Regulations 2015.*

#### CR GONTASZEWSKI:

Can the objectives be amended to include a reference to residential streets not being impacted by commercial parking demand on-streets.

#### MANAGER POLICY & PLACE:

A new Policy objective is included to clarify that commercial development should not rely on on-street parking within residential streets to satisfy the parking demand of the development.

#### CR GONTASZEWSKI:

Questions around how to consider non-residential parking where a parking study puts forward on street, non paid bays in residential streets – reason to not pay cash in lieu or not provide parking. Public parking facilities it asks if any paid parking – is it intended that these will include local streets or only paid? Foreshadow an Amendment – clear where burden of non-residential parking should fall if not on site, or seek to have a cash in lieu.

## MANAGER POLICY & PLACE:

Clause 7 of the draft Policy stipulates that payment in lieu of parking is to be in accordance with Clause 77 of the Planning and Development (Local Planning Schemes) Regulations 2015, and where the minimum on-site parking requirements are not met, a condition requiring payment in lieu of parking would be imposed.

Amendments to the policy (objective point 2, and Parking Management Plan – Public parking) stipulate that commercial development shall not rely on on-street parking within residential streets to satisfy their parking demand.

INFAILON LULU

5.5 MINOR AMENDMENT TO METROPOLITAN REGION SCHEME - LEEDERVILLE PARADE PRIMARY REGIONAL ROAD RESERVE

Attachments:1.Metropolitan Region Scheme Map - Proposed Amendment2.Aerial Map - Leederville Parade and Vincent Street

RECOMMENDATION:

That Council:

- 1. ENDORSES the current road width of Leederville Parade, adjacent to The Avenue carpark to be sufficient for future planning requirements; and
- 2. REQUESTS that the Western Australian Planning Commission proceed with a Minor Amendment to the Metropolitan Region Scheme, pursuant to s.57 of the *Planning and Development Act 2005* to remove the Primary Regional Road reservation and zone land urban as illustrated in Attachment 1.

NO QUESTIONS

D---- 00

1 100001 2020

## 5.6 AMENDMENT TO THE TREES OF SIGNIFICANCE INVENTORY TO INCLUDE THE JACARANDA TREE AT NO. 59 ELLESMERE STREET, MOUNT HAWTHORN

Attachments: 1. Nomination Letter 2. Tree Assessment

**RECOMMENDATION:** 

That Council APPROVES an amendment to the City's Trees of Significance Inventory to include the Jacaranda tree (*Jacaranda mimosifolia*) at No. 59 Ellesmere Street, Mount Hawthorn.

## NO QUESTIONS:

At 8:13 pm, Cr Dan Loden left the meeting.

## 5.7 COMMUNITY SPORTING AND RECREATION FACILITIES FUND AND CLUB NIGHTS LIGHTS PROGRAM - FEBRUARY SMALL GRANTS ROUND APPLICATION

Attachments: Nil

#### **RECOMMENDATION:**

That Council ENDORSES the:

- 1. Community Sporting and Recreation Facilities Fund 2023/24 February Small Grants Round application for consideration by the Department of Local Government, Sport and Cultural Industries, as follows:
  - 1.1 Priority 1 Robertson Park Development Plan Tennis Precinct Multi Sports Courts conversion; and
  - 1.2 Priority 2 North Perth Bowling Club Toilet Upgrade; and
- 2. Club Night Lights Program 2023/2024 February Small Grants Round application for consideration by the Department of Local Government, Sport and Cultural Industries, as follows:
  - 2.1 Priority 1 Robertson Park Development Plan Tennis Precinct Multi Sports Courts flood lighting.

At 8.12pm Cr Worner left the meeting and did not return.

## NO QUESTIONS

At 8.14pm Manager Policy and Place left the meeting and did not return

-

6.2 RFT IE190/2022 NORTH PERTH TOWN HALL TOILET AND KITCHEN RENEWAL

Attachments: 1. Evaluation Report - Confidential RECOMMENDATION:

That Council;

- 1. NOTES the outcome of the evaluation process for Tender IE190/2022 North Perth Town Hall Toilet and Kitchen Renewal; and
- 2. ACCEPTS the tender submission of Budo Group Pty Ltd for Tender IE190/2022 North Perth Town Hall Toilet and Kitchen Renewal.

## NO QUESTIONS:

At 8.14pm Manager Policy & Place left the meeting and did not return.

At 8:14 pm, Cr Dan Loden returned to the meeting.

At 8.18pm Manager City Buildings left the meeting and did not return.

/ INFAILON 2023

## 7.1 FINANCIAL STATEMENTS AS AT 31 JANUARY 2023

## Attachments: 1. Financial Statements as at 31 January 2023

## **RECOMMENDATION:**

That Council RECEIVES the Financial Statements for the month ended 31 January 2023 as shown in Attachment 1.

## NO QUESTIONS

/ 10////011 2020

COUNCIL DRIEFING NOTES

## 7.2 AUTHORISATION OF EXPENDITURE FOR THE PERIOD 1 JANUARY 2023 TO 31 JANUARY 2023

Attachments:	1.	Payments by EFT and Payroll January 23
--------------	----	--

- 2. Payments by Cheque January 23
- 3. Payments by Direct Debit January 23

## RECOMMENDATION:

That Council RECEIVES the list of accounts paid under delegated authority for the period 1 January 2023 to 31 January 2023 as detailed in Attachments 1, 2 and 3 as summarised below:

EFT payments, including payroll	\$6,333,882.22
Cheques	\$804.70
Direct debits, including credit cards	\$209,786.19
Total payments for January 2023	\$6,544,473.11

NO QUESTIONS

/ INFAILON 2023

## 7.3 INVESTMENT REPORT AS AT 31 JANUARY 2023

## Attachments: 1. Investment Statistics as at 31 January 2023

## **RECOMMENDATION:**

That Council NOTES the Investment Statistics for the month ended 31 January 2023 as detailed in Attachment 1.

## NO QUESTIONS

7 MARCH 2023

## 7.4 MID YEAR BUDGET REVIEW 2022/23

- 1. Statement of Comprehensive Income by Nature and Type
- 2. Rate Setting Statement
  - 3. Cash Backed Reserves
  - 4. Capital Budget for MYBR
  - 5. Carry Forward Souce Funding
  - 6. Operating Budget Analysis
  - 7. Project Change Request Beatty Park Leisure Centre Changeroom

#### **RECOMMENDATION:**

Attachments:

That Council BY ABSOUTE MAJORITY APPROVES the following amendments to the 2022/2023 Annual Budget:

- a) A net decrease in the Operating Budget of \$377,914 as per Attachments 1;
- b) A net increase in Cash Backed Reserves totalling \$4,599,869 as per Attachments 2 and 3;
- c) A net decrease in the Capital Expenditure Budget of \$3,097,572 as per Attachment 4 and Project Change Request as per Attachment 7; and
- d) A net increase in opening surplus of \$1,019,862, resulting in a forecasted year end surplus at 30 June 2023 of \$158,178, as per Attachment 2.

#### **Dudley Maier Of Highgate:**

How did the \$1m variance come about and when were the staff first aware of it?

#### CHIEF FINANCIAL OFFICER:

The City prepares an estimate of the closing position for the current financial year when finalising the Annual Budget. The estimated surplus position for 2021/22 of \$5,657,084 was calculated towards the end of June 2022 prior to all invoices and accounting adjustments being finalised.

A combination of a favourable operating result and accrual and prepaid adjustments resulted in the opening surplus being approximately \$1m higher than forecasted in June 2022. This variance represents approximately 1% of the City's annual operating and capital budget.

The majority of this amount was verified prior to the annual financial statements being submitted to the OAG on 30 September 2022 with some further minor adjustments posted prior to audit sign off in December 2022.

1 111/11/011 2020

COUNCIL DIVIELING NOTES

8.1 CITY OF VINCENT ORDINARY ELECTION 21 OCTOBER 2023 - APPOINTMENT OF ELECTORAL COMMISSIONER TO CONDUCT THE ELECTION BY POSTAL VOTE

Attachments: 1. Letter from WA Electoral Commissioner dated 9 February 2023 - conduct of City's 2023 ordinary election

2. Letter from Minister for Local Government

**RECOMMENDATION:** 

That Council:

- 1. APPROVES BY ABSOLUTE MAJORITY, in accordance with section 4.20(4) of the *Local Government Act 1995*, the Electoral Commissioner to be responsible for the conduct of the City of Vincent 2023 ordinary election, together with any other elections or polls which may also be required at this time;
- 2. APPROVES BY ABSOLUTE MAJORITY, in accordance with section 4.61(2) of the *Local Government Act 1995*, that the method of conducting the 2023 ordinary election will be as a postal election; and
- 3. NOTES that the estimated cost of the Electoral Commissioner conducting the City's 2023 ordinary election by postal vote is \$144,000 (including GST).

## NO QUESTIONS

1.

## 8.2 ADVERTISING OF AMENDED POLICY - LEGAL REPRESENTATION FOR COUNCIL MEMBERS AND EMPLOYEES (POLICY NO. 4.2.01)

Attachments:

Legal Representation for Council Members and Employees Policy -(marked up)

## RECOMMENDATION

That Council APPROVES the proposed amendments to the Legal Representation for Council Members and Employees Policy, at Attachment 1, for the purpose of community consultation.

## CR IOPPOLO:

Requested clarification that in the event that the City determined, by review of the code of conduct, that an employee had acted in good faith and proceedings are undertaken and found they were not in good faith that this Policy would still protect them?

#### A/EXECUTIVE MANAGER CORPORATE STRATEGY & GOVERNANCE:

Section 9.56 of the Local Government Act 1995 (the Act) provides protection from actions of tort for anything a council member or employee has, in good faith, done in the performance or purported performance of a function under the act or under any other written law. However, the legislation does not preclude people taking action against individual council members or employees if they believe that the council member or employee has not acted in good faith.

The City is obliged to indemnify employees against liabilities, losses and expenses incurred as a result of performing their duties lawfully or even unlawfully, provided it was within the instruction to do so.

There is no definition of 'good faith' in the Act or Interpretation Act 1984. Good Faith has been defined in the legal dictionary as Honesty; a sincere intention to deal fairly with others and in Wikipedia as a sincere intention to be fair, open and honest, regardless of the outcome of interaction. A definition for clarification has been added to the Policy.

A Policy is required to set the circumstances under which funding will be provided, processes to be followed by the applicant when making a request and the processes to be followed by the assessor of each application.

In practice, the assessment of an Employee application, by the CEO, would include but is not limited to:

- an investigation into whether the Employee had conducted their duties in accordance with the functions they are authorised to perform in their position description;
- whether the Employee has conducted their duties in accordance with the <u>Code of Conduct for City of</u> <u>Vincent Employees and Contractors;</u>
- an assessment under the City's insurance scheme in accordance with clause 3.4; and
- consideration of conditions and a formal agreement, including security agreements, relating to the payment, and repayment, of legal representation costs, in accordance with clause 5.3.

Clause 5.8 of the Policy permits the CEO to immediately withdraw assistance and seek repayment of any legal representation cost, should a determination, consistent with the findings of a court, tribunal, or inquiry, identify that the Employee had not acted reasonably or in good faith, or had acted unlawfully or in a way that constitutes improper conduct; or given false or misleading information in respect of the application.

## CR GONTASZEWSKI:

Is the allocated budget for legal representation adequate?

#### A/EXECUTIVE MANAGER CORPORATE STRATEGY & GOVERNANCE:

The City has various budgets for legal expenses for planning matters, property matters, land matters, human resources, and general legal advice.

#### CR GONTASZEWSKI:

Could you confirm the extent that Council have approved the waiving of legal fees in recent times?

Page 42

## COUNCIL BRIEFING NOTES

#### A/EXECUTIVE MANAGER CORPORATE STRATEGY & GOVERNANCE:

Employee applications, in respect of claims for any alleged wrongful acts arising out of official duties, would generally be covered by the City's management liability insurance.

Since its adoption in 2006 there has been one application for reimbursement of legal costs incurred by a Council Member as a consequence of receiving a summons to attend before the Court of Disputed Returns.

#### CR GONTASZEWSKI:

Is the removal of clause 7 sufficiently covered by clause 5.1 & 5.2?

#### A/EXECUTIVE MANAGER CORPORATE STRATEGY & GOVERNANCE:

Clause 5.2 of the Policy requires Council to determine any conditions and or formal agreements, including security agreements, relating to the payment, and repayment, of legal representation costs for application made by the Council Members or the CEO.

Clause 5.3 of the Policy requires the CEO to determine any conditions and or formal agreements, including security agreements, relating to the payment, and repayment, of legal representation costs for applications made by the Employees.

The Act sets out that Council Members have no direct authority over Employees with respect to the performance of their duties. The Act prescribes that the CEO is responsible for performance of Employees, determination of Employee applications (with the exception an application made by the CEO) should reside with the CEO.

## CR GONTASZEWSKI:

Should the Policy countenance the idea of repayment, consider including some of clause 7 into clauses 5.1 & 5.2 instances where costs awarded.

## A/EXECUTIVE MANAGER CORPORATE STRATEGY & GOVERNANCE:

Administration is recommending that clause 7 remains with a minor amendment to clause 7a. This clause has been updated to note that repayment of legal representation costs is to be in accordance with any formal agreement conditioning the application.

/ INFAILOTT 2023

## 8.3 LOCAL GOVERNMENT STATUTORY COMPLIANCE AUDIT RETURN 2022

Attachments: 1. Compliance Audit Return 2022

**RECOMMENDATION:** 

That Council:

- 1. NOTES that the City of Vincent's Compliance Audit Return for the period 1 January 2021 to 31 December 2021 was reviewed by the Audit Committee at its 2 March 2023 meeting;
- 2. ADOPTS the Compliance Audit Return for the period 1 January 2022 to 31 December 2022, at Attachment 1; and
- 3. AUTHORISES the Compliance Audit Return in Recommendation 1. above to be certified by the Mayor and Chief Executive Officer in accordance with Regulation 15 of the *Local Government* (Audit) Regulations 1996.

## NO QUESTIONS

#### 8.5 FY22 AUSTRALASIAN LOCAL GOVERNMENT PERFORMANCE EXCELLENCE PROGRAM -KEY FINDINGS OF BENCHMARKING REPORT

Attachments: 1. Local Government Performance Excellence Report 2022

#### **RECOMMENDATION:**

## That Council RECEIVES the City of Vincent's FY22 Australasian Local Government Performance Excellence Report at Attachment 1.

## CR HALLETT:

Queried nature of overtime undertaken by City officers.

## A/EXECUTIVE DIRECTOR INFRASTRUCTURE AND ENVIRONMENT:

The following information is provided in respect to Infrastructure and Environment overtime access -

#### Waste and Recycling

Essential Service – works all public holidays (except Good Friday, Xmas Day and Boxing Day) to ensure collection schedules are completed.

Other overtime is associated with the weekend street cleaning function (particularly around town centres), servicing of litter bins, very occasional graffiti removal, and covering short term sickness absence. Working hours are monitored by Supervisors to ensure appropriate rest breaks/fatigue mgt., etc.

#### <u>Parks</u>

Weekend rubbish collection as well as some other programmed works including streetscape maintenance requiring traffic control (lane closures), reticulation mainline cleaning and events.

All weekly overtime is carried out as a planned roster to ensure staff have weekends off.

#### Engineering

Night Works (safety reasons due to high traffic volumes during the day and MRWA approvals which don't cover closure of roads during peak periods). Call out register (planned) for emergency works/requests. Lighting inspection at night. Assisting Rangers during events. Active Transport (Bike Plan, community consultation etc) tasks at weekends and other community events.

Appropriate steps taken to manage breaks etc.

## City Buildings and Asset Mngmt

Call out for building maintenance issues at facilities over the weekend.

Beatty Park and Community Facility Operations

- Rostered staff attending mandatory training or meetings on RDO's or at end of normal shift (training sessions are planned at crossover of shifts where possible to minimise impact).
- Staff called in at last minute to cover for sick staff (every effort is made to find casual or other staff not at full hours but it is not always possible).
- Rostered staff required to stay behind after shift due to mechanical or safety issues (plant breakdown or medical emergency).
- Minor occurrences for planned cover of LSL, AL when no other options are available (minimised where possible).
- Events, Club liaison.

#### <u>Rangers</u>

Overtime is accessed in the following circumstances -

- 1. The On Call Senior Ranger needs to attend overnight for a security issue or dog attack.
- 2. When a late shift Ranger calls in sick, the other late shift Ranger has no one else to pair up with and the City cannot adjust the Roster in time.

Page 45

## 5 MOTIONS OF WHICH PREVIOUS NOTICE HAS BEEN GIVEN

Nil

## 6 REPRESENTATION ON COMMITTEES AND PUBLIC BODIES

Nil

## 7 CONFIDENTIAL ITEMS/MATTERS FOR WHICH THE MEETING MAY BE CLOSED

17.1 Waste to Energy Tender (Waste Strategy Project 5 - Research into alternative waste treatment options)

Attachments:

- 1. Draft MRC Agenda Item Waste to Energy Confidential
- 1. Waste Supply Agreement Confidential Draft
- 2. Participants Agreement Confidential Draft

## NO QUESTIONS

At 7.42 Chief Financial Officer left the meeting. At 7.46pm Chief Financial Officer returned to the meeting.

At 7.46pm Aaron Griffiths, Manager Projects and Procurement, Mindarie Regional Council left the meeting and did not return.

#### 17.2 Waste and Recycling - Container Deposit Exchange Scheme Update

Attachments: 1. City of Vincent – Contract RFQ 67.20 – CDS Revenue Share Dispute -Confidential

## NO QUESTIONS

At 7.52pm A/Executive Director Infrastructure & Environment left the meeting and did not return.

At 7.52pm Manager Engineering left the meeting and did not return.

At 7.52pm the livestream restarted after discussion of the confidential items.

## 12 CLOSURE

There being no further business the meeting closed at 8.58pm.