LOCAL PLANNING STRATEGY LOCAL PLANNING SCHEME NO. 2 REPORT OF REVIEW



CONTENTS

1.	Pur	pose of Report	1
2.	City	of Vincent Overview and History	2
	2.1	Predominant Land Uses	5
	2.2	Town Centres	5
	2.3	Demographics, Access and Transport	5
3.	Loc	al Strategic Context	. 10
	3.1	The City's Strategic Focus	. 10
	3.2	Local Strategic Planning Framework	. 10
4.	Sta	te Planning Framework	. 14
	4.1	Legislative Changes	. 14
	4.2	State Government Strategies and Plans	. 14
	4.3	State Planning Policies	. 15
5.	Dev	elopment Activity	. 17
	5.1	Development within the City	. 17
	5.2	Lot Creation	. 17
	5.3	Building approvals and value of development	. 19
	5.4	Apartments and Mixed Use	. 20
	5.5	Commercial Floor Space	. 20
6.	Cor	nsultation	. 21
7.	Cor	mments	. 22
8.	Red	commendation	. 26
Αŗ	opend	ix 1 - Summary of Scheme Amendments	. 27
Αŗ	opend	lix 2 - Summary of Local Planning Policies	. 29
Αı	opend	lix 3 - State Planning Policy Summary	. 33

1. PURPOSE OF REPORT

The purpose of this report is to review the performance and currency of the City of Vincent's Local Planning Scheme No. 2 and Local Planning Strategy, pursuant to Regulation 65 of the *Planning and Development (Local Planning Schemes)*Regulations 2015 (Regulations).

The Regulations require a report to be prepared five years after a local planning scheme has come into effect. This report is consistent with the manner and form prescribed by the Western Australian Planning Commission's (WAPC) August 2015 publication 'Review of Local Planning Schemes'.

2. CITY OF VINCENT OVERVIEW AND HISTORY

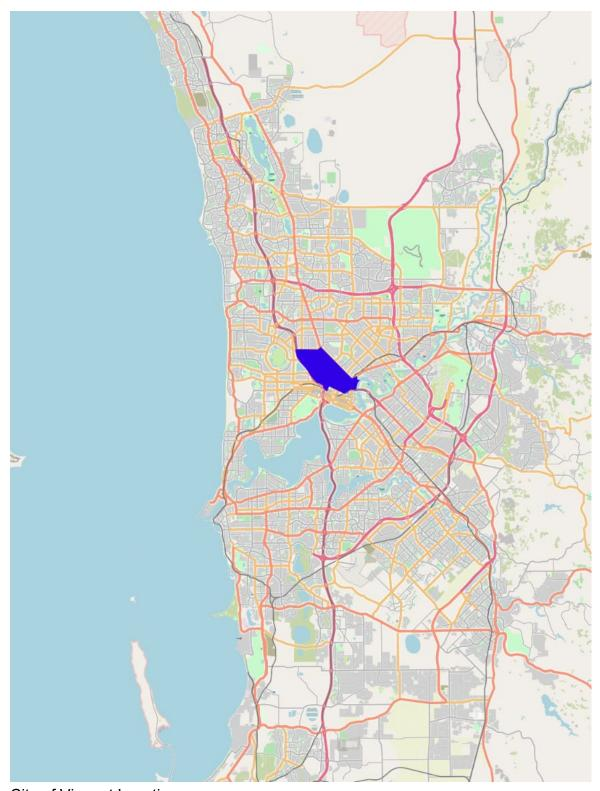
The City of Vincent (the City) encompasses an area of 11.3 square kilometres and sits immediately north of the Perth CBD. The City forms part of the central subregion of the Perth Metropolitan area and includes the suburbs of North Perth, Leederville, Highgate, Mount Lawley, Mount Hawthorn, and parts of Perth, West Perth, East Perth, Coolbinia & Osborne Park.

The City sits West of Derbal Yerrigan (Swan River), East of Galup (Lake Monger) and is on land that forms part of an area known as Mooro, frequented by Yellagonga and his band. The City is located on land which incorporates nine sites of Aboriginal significance for the Whadjuk Noongar people. The City of Vincent acknowledges the Whadjuk people as the traditional custodians of the greater Mooro/Vincent area, having inhabited the land for tens of thousands of years prior to European settlement.

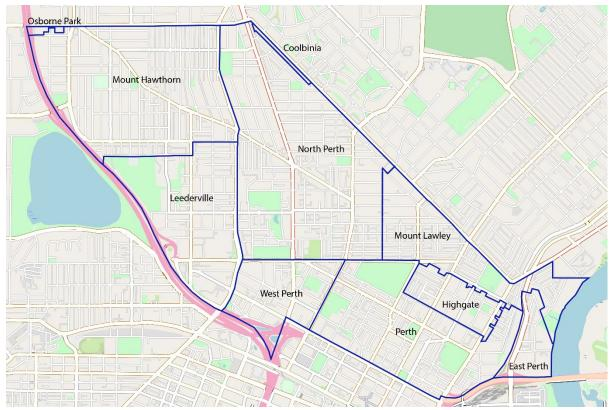
The years following European settlement in 1829 saw the widespread dispossession of land and displacement of traditional landowners, in favour of the Swan River Colony expansion. By the mid-1850s to 1883, the principal lakes in the area were drained and, following the establishment of Perth as a municipality under the 1871 Municipalities Act, Leederville, Highgate and North Perth were put under the control of the Perth Road Board District.

Infrastructure improvements in the 1880s, including the Fremantle to Guildford railway line, saw residential development progress in Highgate and North Perth, with development moving north steadily over time and seeing Mount Hawthorn experiencing subdivision and development between the late 1890s and early 1900s. The population towards the end of the 1800s was more than one thousand.

A migration peak after the First World War, then led into a decline in activity around the 1930s due to the depression. While the end of the Second World War saw relative population stagnation, the City still saw a steady increase in population into the millennium. The Town of Vincent formally came into effect in July 1994 as part of a City of Perth restructure and later in 2011 became the City of Vincent.



City of Vincent Location



City of Vincent Suburb Boundaries



Town Centres City of Vincent

2.1 Predominant Land Uses

The majority of land uses within the City, by area, is residential. Density is low to medium in traditional residential areas of Mount Hawthorn, North Perth and Mount Lawley, and medium to high within the City's five activity centres and along major traffic and transport routes such as Scarborough Beach Road, Fitzgerald Street, Beaufort Street and Oxford Street.

Guided by the community, urban growth within the City has encouraged limited redevelopment of the suburban areas in favour of greater redevelopment along transit corridors and in activity centres. This achieves the outcomes of retaining heritage characteristics in favour of high density development to support the businesses in each of the City's town centres. Within these centres, development activity is mixed commercial and residential uses typically with ground floor commercial and hospitality and upper floor offices and residential.

There are limited industrial land uses within the City. There are some significant sites, such as the Hanson and Holcim concrete batching plants in Perth which have a time limited approval to encourage mixed use development to occur once the site becomes vacant. The West Perth area known as the 'Pickle District' contains historic warehouses that have ceased industrial uses and are now mainly being used for lighter commercial activities and artistic spaces.

2.2 Town Centres

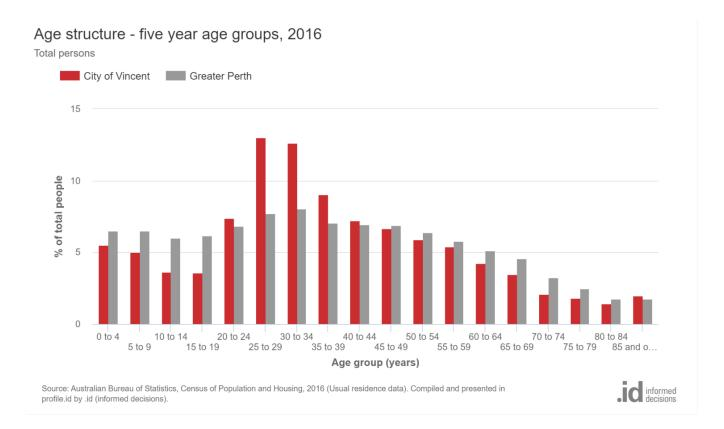
Under State Planning Policy 4.2 (Activity Centres), the City contains part of the capital City Centre (Perth), Secondary Centre (Leederville), District Centres (Highgate/Mount Lawley, Mount Hawthorn, Fitzgerald Street and Glendalough) as well as local and neighbourhood centres recognised in the local planning strategy. The Strategy focuses on high density development in planned growth areas, strategic development sites (such as these town centres) and along major roads to respond to the growing demand for high quality development in well serviced areas;

2.3 Demographics, Access and Transport

2.3.1 Population and Age

The City's population forecast for 2022 is 37,753 and is forecast to grow to 47,591 by 2041 (Population and household forecasts, 2016 to 2041, prepared by .id , February 2022).

In 2016, the dominant age groups for persons within the City was ages 25 to 29 which accounted for 13.0% of total persons and ages 30 to 34 which accounted for 12.6% of the overall population. The City forecasts that these age groups will continue to be a significant portion of the City's resident population into 2041, containing 11.8% (25 to 29) and 11.4% (30 to 34) of resident population.



2.3.2 Migration and Place of Birth

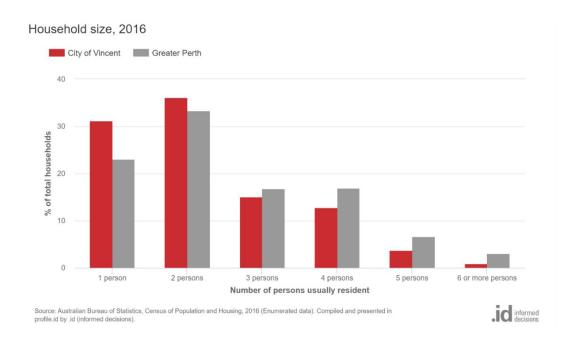
34.5% of people living in the City of Vincent were born overseas (ABS, 2016). This is slightly lower, than the greater Perth average of 36.1%. The top three places of birth, other than Australia, are the United Kingdom (7.5%), Italy (2.9%) and New Zealand (2.1%). Between 2011 and 2016, the number of people born overseas increased by 2,143 (from 31,548 to 33,691).

International and State border controls through 2020-2022 from the COVID-19 global pandemic have created uncertainty in migration forecasts. These figures would be clarified further on the release of the 2021 Census later this year.

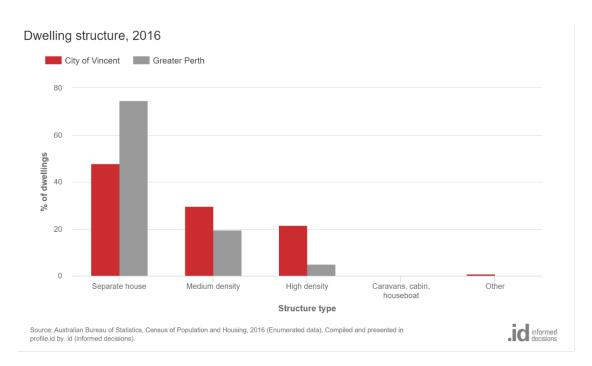
2.3.3 Household Structure and Size

There are a total of 16,953 dwellings within the City of Vincent (ABS, 2016). 31% of households in the City contained only one person, with the most dominant household size being two persons per household (36.2%).

Comparing the City to the Greater Perth region, there is a larger percentage of households with one or two people and a smaller percentage of households with between four and five people.



Household size is generally consistent with dwelling types, where 51% of dwellings are medium or high-density dwellings, compared to 25% in Greater Perth.



2.3.4 Transport and Movement

There are several major transport links through the City providing access to the Greater Perth Metropolitan Region.

The City has the advantage of substantial public transport provision. The City's boundaries include or are within a walkable catchment to five train stations: Leederville (Butler Line), Glendalough (Butler Line), Claisebrook (Midland/Thornlie Lines), McIver (Midland/Thornlie Lines) and East Perth (Midland Line and regional connections). There are also 29 Transperth bus routes, the majority of which have a north-south alignment operating within the City's road network, including four high-frequency services.

The City abuts Principal Shared Paths to the West (Perth to Joondalup) and South (Perth to Midland). Several other local bicycle friendly, Perth bicycle network and other shared paths and on-road bicycle lanes are present within the City.

The City's Accessible City Strategy 2020 – 2030 (ACS) identifies a number of trends relating to community movement patterns. Across Vincent the following observations have been made about how the community travel:

- 15% of residents travel to work using active modes of transport including walking and cycling;
- 18% of people catch public transport to work; and
- 67% of residents drive to work or are a passenger in a vehicle.

These statistics indicate that, while there is some uptake of alternative transport modes (walking, cycling, public transport), the majority of residents rely on private vehicles to get to work. The ACS aims to provide targeted changes to mode share, to help reduce the dependency on personal motor vehicle use, from 67% to 48% in 2030.



City of Vincent Bus Routes



City of Vincent Cycle and Pedestrian Links

3. LOCAL STRATEGIC CONTEXT

3.1 The City's Strategic Focus

The City's current Strategic Community Plan 2018-2028, sets out the community's vision for Vincent as:

'In 2028, the City of Vincent is a leafy and vibrant 24 hour city, which is synonymous with quality design and sustainability. Its diverse population is supported in their innovative endeavours by a council that says YES!'

The SCP is underpinned by six key priorities outlined below.



Enhanced Environment

The natural environment contributes greatly to our inner-city community. We want to protect and enhance it, making best use of our natural resources for the benefit of current and future generations.



Accessible City

We want to be a leader in making it safe, easy, environmentally friendly and enjoyable to get around Vincent.



Connected Community

We are a diverse, welcoming and engaged community. We want to celebrate what makes us unique and connect with those around us to enhance our quality of life.



Thriving Places

Our vibrant places and spaces are integral to our identity, economy and appeal. We want to create, enhance and promote great places and spaces for everyone to enjoy.



Sensitive Design

Design that 'fits in' to our neighbourhoods is important to us. We want to see unique, high quality developments that respect our character and identity and respond to specific local circumstances.



Innovative & Accountable

The City of Vincent has a significant role to play in supporting our community to realise its vision. To achieve this, we will be an innovative, honest, engaged and responsible organisation that manages resources well, communicates effectively and takes our stewardship role seriously.

3.2 Local Strategic Planning Framework

3.2.1 Local Planning Strategy

The City's Local Planning Strategy was endorsed by the WAPC on 8 November 2016. The Local Planning Strategy supports and informs the establishment of the current Local Planning Scheme No. 2 (gazetted May 2018).

The purpose of the Local Planning Strategy is to:

 Set out the framework of state and regional policies and interpreting these for Vincent;

- Provide the planning context for the zones, reserves and statutory provisions contained in the City's Planning Scheme; and
- Provide the strategic direction of future population and employment, the broad strategies for housing, employment, shopping and business activities and proposals for transport, parks regional open space and other public uses.

While the Local Planning Strategy has not been formally updated since its adoption, its principles remain sound and relevant. Many of the Strategy's actions have been completed. For those that haven't, the City will reassess, update and consolidate them to align with community expectations. The Strategy's approach to place-based development and involvement from the community is consistent with established practices at the City. Additional and supplementary policies and strategies have also been developed to help deliver the Strategy's objectives.

3.2.2 Local Planning Scheme No. 2

The City's Local Planning Scheme No. 2 was published in the Government Gazette on 16 May 2018.

There have been a total of five amendments made to the Scheme. These amendments include:

Amendment description	Gazettal date
Various provisions to bring in line with Local Planning	3 August 2018
Scheme Regulations (2015).	
Replacing clauses as they apply to a specific development	21 December 2018
area within the scheme (Cl. 26.6)	
Reclassifying a portion of land from Public Purpose -	28 February 2020
Primary school to open space and Public open space to	
Public Purpose - Primary school. In effect a land swap	
between the City and a private institution.	
Normalisation into the Scheme of areas previously under the	16 October 2020
care and control of the MRA.	
Bed and Breakfast, Holiday Accommodation and Holiday	20 August 2021
House defined in the Scheme and zoning table	

3.2.3 Structure Plans & Local Development Plans

The City has one draft Precinct Structure Plan, being for the Leederville Activity Centre Precinct. The Leederville Precinct Structure Plan (LPSP) reflects the boundaries of the Leederville Town Centre Place Plan and includes provision for significant development opportunities of up to 23 storeys, while still maintaining lower heritage building heights in the centre of Leederville. The LPSP is consistent with the State Planning Framework by achieving greater density within this recognised activity centre. The LPSP has been approved by Council, and is currently being assessed by the DPLH.

Future structure plans, local development plans, or area-specific policies will be developed for the Pickle District, for the area around the Claisebrook train station, and for the North Perth town centre. The issues and opportunities for each of these areas is currently being investigated before a decision will be made on which planning mechanism is most appropriate.

3.2.4 Local Planning Policies

The City has 42 planning policies covering topics of design guidance, land use controls and general procedural policies. A summary of these policies is provided in Appendix 2, including their date of last and upcoming review.

Acknowledging the upcoming review of State Planning Policy 7.3 Residential Design Codes (Volume 1 – Low and Medium Density) Draft Medium Density Codes in 2022, the City will be reviewing each of its affected local planning policies against these guidelines.

3.2.5 Other Local Strategic Documents

Supplementary strategic documents that are used to inform and direct the City's ongoing strategic operations include:

Accessible City Strategy (2021)

Affordable Housing Strategy (2008)

Asset Management and Sustainability Strategy (2021)

Car Parking Strategy (2010)

Community and Stakeholder Engagement Strategy (2021)

COVID-19 Relief & Recovery Strategy (2020)

Greening Plan (2018-2023)

Public Health Plan (2020-2025)

Public Open Space Strategy (2018)

Strategic Community Plan (2018-2028)
Sustainable Environment Strategy (2019-2024)
Town Centre Place Plans (Various)
Vincent Rebound Plan (2021)
Waste Strategy (2018-2023)
Water Conservation Plan (2008)

An overview of each of the strategic documents is provided within the City's Community Profile Report 2021.

4. STATE PLANNING FRAMEWORK

4.1 Legislative Changes

Upon gazettal in 2018, the City's Scheme was aligned to the *Planning and Development (Local Planning Schemes) Regulations 2015* (Regulations). There have been some amendments to the Regulations since then, specifically to the deemed provisions, which may conflict with existing Scheme provisions. The State Government's response to the COVID-19 pandemic has also resulted in a number of agile and temporary changes to the State Planning Framework such as planning exemptions.

While the City understands the DPLH are progressing Phase 2 of planning reform, the City generally supports outcomes of planning reform which will still allow equitable community involvement with decision making. The City will continue to review the Scheme in relation to this overarching goal.

4.2 State Government Strategies and Plans

In March 2018, the WAPC released the finalised *Perth and Peel* @ *3.5 Million* and sub-regional frameworks, of which the Central Sub-Regional Planning Framework is applicable to the City. The final documents strive for a compact and connected City, reducing urban sprawl and the associated impacts this has on building for healthy communities.

Perth and Peel @ 3.5 Million replaced and reassessed the Direction 2031 dwelling targets and estimates 800,000 new homes are required to accommodate the projected population growth of 3.5 million by 2050. Approximately 213,130 of new infill dwellings are expected to be delivered in Perth's Central Sub-Region, with the City of Vincent allocated 11,490.

Based on the last three years of dwelling growth, the market would deliver 6,032 new dwellings by 2050. However, the City's planning framework accommodates and supports greater than the targets set out under *Perth and Peel* @ 3.5 *Million*. More significant growth is likely to occur on large scale forecasted development areas in East Perth, Claisebrook and Leederville. A number of developments in these areas are in the early stages of the planning process. While the City is on track to largely meet its infill density target, by directing new development within its major transport corridors and close to sustainable transport links, the opportunity to undertake a detailed review of the Scheme and Strategy will ensure that this density is being

appropriately managed with community expectation. Of particular focus will be a review into the development corridors, to understand whether there could be an opportunity to expand these areas to accommodate any future growth, as well as reviewing density provisions as they relate to specific character areas within the City.

4.3 State Planning Policies

4.3.1 Design of the Built Environment, Apartment Design & Review of Volume 1 & 2 (R-Codes)

The R-Codes have been the main source of design control for residential development throughout Western Australia since 1985. While the City maintains specific development control within its Built Form Policy, there have been several significant changes to the structure and provisions within the R-Codes since 2018.

The most notable change to the R-Codes has been a split into two separate documents; Volume 1 (dealing with all single house and grouped dwelling development, and apartments in areas zoned R35 and below) and Volume 2 (dealing with R40 and above multiple dwelling development).

The R-Codes have evolved since 2018 by providing criteria to meet better design outcomes, and moving away from meeting minimum 'deemed to comply' requirements. While the City's Built Form Policy contains specific 'deemed to comply' provisions, the intent is to achieve better design outcomes to complement State Government initiatives.

4.3.2 Activity Centres for Perth and Peel (SPP 4.2)

SPP 4.2 aims to identify key centres for economic development and future growth as well as set out the framework of assessment of these community hubs providing guidance for the activity centre hierarchy, land uses, employment, urban form, movement and access. SPP 4.2 provides the framework for activity centre function and land use guidance, such as retail needs and sustainability assessment, relevant for individual development proposals or larger scale structure planning of areas and precincts, to ensure appropriate land uses are located near established activity centres.

The City has several recognised activity centres within its boundaries including:

- Leederville (Secondary Centre);
- Highgate/Mount Lawley, Mount Hawthorn, Fitzgerald Street and Glendalough (District); and
- Local and Neighbourhood Centres recognised in the current Strategy.

Owing to the City's established approach to place making and in recognition of these activity centres, the City's current Strategy and Scheme generally aligns with the intent of SPP 4.2.

4.3.3 Road and Rail Noise (SPP5.4)

SPP 5.4 provides for the assessment and guidance on development alongside state strategic freight and major traffic routes as well as other significant freight and traffic routes. Specific development guidelines exist under SPP 5.4 to ensure indoor and outdoor noise levels remain within appropriate levels according to sensitivity of use.

The City is affected by a number of significant and major transport routes including the Mitchell Freeway, Butler train line, Vincent Street, Fitzgerald Street, Beaufort Street, Lord Street, Charles Street, Loftus Street and Scarborough Beach Road. The City currently applies SPP 5.4 to all applicable development.

4.3.4 Planning for Water (Draft SPP 2.9)

Draft SPP 2.9 deals with assessment and guidance of development along sensitive water resources such as the Swan and Canning River catchment area. While the area of the City that abuts the Swan River is comparatively small, development proposals will be considered against this SPP 2.9 once it is considered seriously entertained.

4.3.5 Planning in Bushfire Prone Areas (SPP 3.7)

SPP 3.7 directs how developments should manage bushfire risk. The City is affected by a comparatively small area of remnant bushfire prone vegetation abutting the Swan River. Any development proposal located within this area is assessed in accordance with SPP 3.7.

5. DEVELOPMENT ACTIVITY

5.1 Development within the City

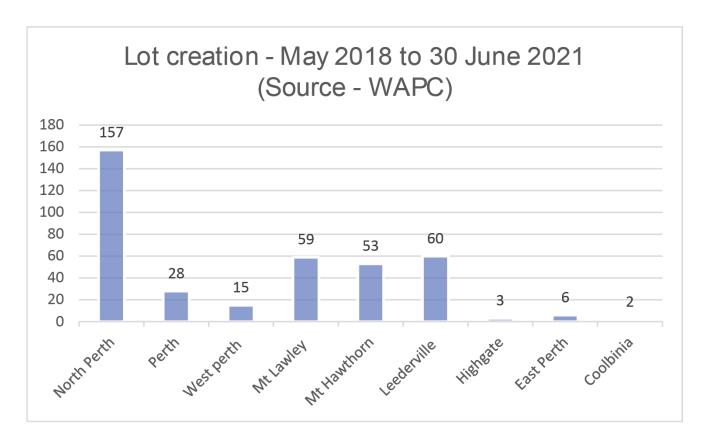
Rateable Properties by Suburb by Year				
Suburb	2018	2019	2020	2021
Perth	4,184	4,186	4,182	4,254
Highgate	1,292	1,304	1,317	1,331
East Perth	135	135	132	134
West Perth	1,423	1,435	1,453	1,451
North Perth	4,427	4,474	4,521	4,569
Leederville	1,894	1,930	1,927	2,058
Mount Hawthorn	3,419	3,437	3,466	3,505
Mount Lawley	1,912	1,942	1,995	2,009
Total	18,686	18,843	18,993	19,311
Difference	-	+157	+150	+318

^{*}Rateable properties include all single houses, grouped and multiple dwellings, commercial and industrial lots (vacant and occupied)

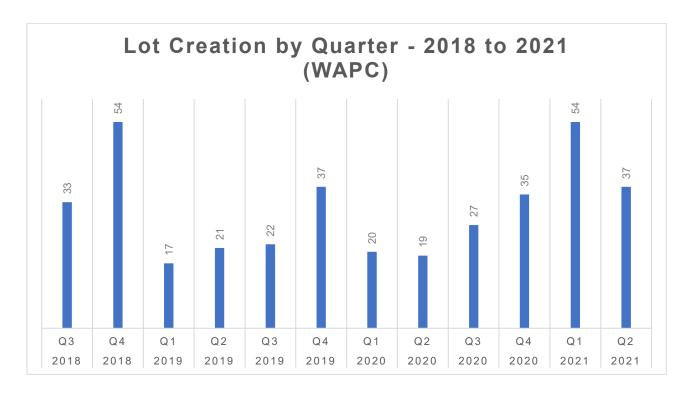
The above shows a consistent increase in rateable properties within the City, through the COVID-19 global pandemic.

5.2 Lot Creation

Since May 2018, 383 new lots have been created within the City, with significant portion of new lots being in the suburb of North Perth (40.99% of total lot creation since May 2018).



A breakdown of the quarterly changes to lot creation within the City is provided below.



While the COVID-19 global pandemic and State of Emergency was formally declared in Q1 of 2020, there has been little impact on new lot creation within the City. The number of new lots over the last three years has stayed relatively consistent, with an

increase in new lot creation occurring in the second half of 2020 exceeding the same period of the year before. This could be due to Government new building grants as well as the State being relatively resistant to the economic impacts of COVID-19.

Overall, the City has maintained consistent levels of new lot creation since Scheme gazettal with approximately 100 new lots being created each year.

5.3 Building approvals and value of development

Since Scheme gazettal, the City has seen a total of over \$205 million in new residential development (single houses, grouped and multiple dwellings) and a total of over \$267 million in commercial development approved for construction.

Year (Calendar)	Estimated value of residential development (\$)	
(May-Dec) 2018	\$34,556,500	
2019	\$43,775,845	
2020	\$63,405,469	
2021	\$63,635,638	

Year (Calendar)	Estimated value of commercial development (\$)	
(May-Dec) 2018	\$7,209,545	
2019	\$128,409,416	
2020	\$95,331,458	
2021	\$37,043,402	

While there has been a year-on-year growth, in terms of estimated value of residential development from 2018 to 2020, there is a slight increase having occurred in 2021. It is expected that recent the recent approval of the Leederville Precinct Structure Plan as well as the progression of other large residential developments will increase this number into 2022 and beyond.

Similarly, large commercial development is likely to occur from some significant developments within the City in the coming years including works at the East Perth Power Station site. The City is pursuing precinct planning for significant strategic sites within West Perth and Claisebrook.

5.4 Apartments and Mixed Use

Development description	Number of developments	Total dwellings
Multiple Dwellings	8	211
Mixed Use	12	295
Total	20	506

From 2017 to 2021, 20 mixed use and multiple dwelling developments were approved and constructed in the City. Leederville (169 new dwellings) and Perth (166 new dwellings) contained the highest development activity.

The City anticipates a greater increase in apartment and mixed use construction within Leederville over the next two to five years, noting the LPSP as well as a recently endorsed Local Development Plan (LDP) for No. 40 Frame Court. The LDP seeks to provide approximately 250 dwellings on this site, in line with the LPSP.

5.5 Commercial Floor Space

Development description	Number of developments	Total floor space
Mixed Use	12	4,180sqm
Commercial	2	12,800sqm
Total	12	16,980sqm

From 2017 to 2021, 12 large scale commercial developments were approved and constructed in the City. Two large commercial buildings in Highgate and Leederville comprise most of the new floor space.

In addition to those commercial sites already completed, there is approximately 20,404sqm of additional floor space currently under construction or anticipated to be under construction within the next two to three years at the East Perth Power Station.

6. CONSULTATION

The City's Strategic Community Plan 2018 – 2028 (SCP), informing strategies and action plans, Local Planning Strategy and Scheme, Local Structure Plan and Local Planning Policies have all involved strong community engagement.

Prioritised by the Strategic Community Plan (SCP) is the need for the community to be diverse, welcoming, and engaged.

To achieve this, the City's recently adopted Community and Stakeholder Engagement Strategy and associated Policy builds on the principles created by the International Association for Public Participation (IAP2) and reinforces the City's established approach to engagement with residents and stakeholders.

The current review of the SCP provides an opportunity for the City to align consultation of the Strategy and Scheme to the SCP. Community comments on the SCP will help guide and focus the broader strategic objectives of both the Strategy and Scheme. This will ensure that any draft documents presented for consultation are in step with community vision and expectation.

7. COMMENTS

The minor amendments made to the Scheme since gazettal indicate that the City has been maintaining and updating the Scheme on an ongoing basis. While the majority of the State Planning Framework changes have occurred as part of the review into the R-Codes, the core principles of *Perth and Peel @ 3.5 Million* and associated sub-regional framework are largely reflected within the existing local planning framework in its efforts to contain urban sprawl and encourage sensitive building design.

To ensure the key strategic documents are relevant and contemporary, the City chose to conduct this review of both the Local Planning Strategy and Scheme in advance of the five year deadline mandated by the Regulations.

In considering the currency and relevance of the Strategy, the City will consider the following items when preparing amendments:

Items of relevance	Outcome of this review
The Local Planning Strategy was	The Strategy will be reviewed in
gazetted on 8 November 2016, two	association with the Local Planning
years before the current Local Planning	Scheme review, to ensure consistency.
Scheme.	
The Local Planning Strategy was based	The key themes and issues identified
on the City's previous Strategic	within <i>Vincent Vision 2024</i> set a
Community Plan, Vincent Vision 2024.	foundation for the review of the existing
This included comprehensive	strategy. The current review of the SCP
engagement with the community that	and consultation of any draft local
helped underpin the six pillars of the	planning strategy will ensure a renewed
current SCP.	and refreshed vision for the Strategy.
The Strategy was broadly consistent	A review against the state planning
with the aim and intention of the State	framework is not likely the priority of the
Planning Framework in 2016. However,	strategy, with little having changed
there are some minor inconsistencies	between 2016 and present which would
within the local planning framework	affect the strategy.
which should be addressed.	

Items of relevance	Outcome of this review
Significant guiding strategies have been	The Strategy will be aligned to the City's
endorsed since adoption of the	more recently endorsed strategic
Strategy, which play a key role in	guidance.
shaping future development within the	
City.	
New and emerging issues relating to	The amended Strategy should clarify
public health, residential character	and establish a position on emerging
design, third party signage and creative	trends facing the community.
land uses were not considered as part	
of the 2016 Strategy and should be	
reviewed against the current State	
framework and extensive community	
engagement.	
The Strategy contains a significant	Actions will be updated and
number of actions, some of which are	consolidated where necessary.
inconsistent with updated strategies or	
have already been completed.	

In considering the currency and relevance of Local Planning Scheme No. 2, the following items will be included in the review:

Items of relevance	Outcome of this review
The Local Planning Scheme was	The Scheme is largely consistent with
gazetted on 16 May 2018.	the Regulations and the current
	Strategy.
There are some inconsistencies in the	The Scheme would be more closely
Scheme as it relates to density, zoning	aligned to the local planning framework.
and land use definitions.	
Definitions are not included for	Further guidance for land use proposals
'Restricted Premises' and those that	that are either unlisted or undefined in
could deal with third party advertising	the Scheme.
signage.	
There is a need to review existing built	The Scheme should provide more
form outcomes along transit corridors	specific guidance to developments
and significant development sites to	along transit corridors and on significant
ensure that they are adequately	development sites.
meeting the needs of the community as	
well as the state planning framework.	

In addition to the above, the City will progress several minor changes to the Scheme as an omnibus amendment. These changes include:

Provision	Change	Outcomes
Heritage Listings	Include new supplemental	Reinforce the existing
	provision stating that any	approach to heritage
	Heritage List adopted under	listing under the
	TPS No. 1 has the force and	Scheme.
	effect as if it were adopted	
	under the Scheme.	
Schedule 1 –	Remove the term 'Advisory	Consistency with local
Supplemental provisions.	Committee' and replace this	planning framework.
Clause 67 (zc)	with 'Review Panel'.	
Land use table	Amend caretaker dwellings	Consistency and clarity
	to make them an X use	within the local
	within a residential zone as	planning framework.
	they should be linked to an	
	industrial development only.	
Reserve 15 Haynes Street	Existing deed of trust	Alignment with
for Public Open Space	requires the land to be used	expectation of the local
	for recreation.	planning framework.
Make non-compliance with	Provisions that support the	Greater protection to
a Heritage Conservation	following of a Heritage	Heritage Areas, in line
Notice an offence under	Conservation Notice.	with existing council
the Scheme.		and community
		expectation.
Clause 61 – Modification	Modification for the wording	Consistency within the
	of the clause to ensure that	local planning
	trees approved to be	framework.
	retained as part of a	
	development approval are	
	consistent.	
Part 2, Clause 14	Additional objective/s to	Consistency within the
	reflect development on	local planning
	reserves, such as signage,	framework.
	is not to detract from the	
	amenity of users of the	
	reserve.	

Provision	Change	Outcomes
Part 3, Clause 16	Additional objective/s to	Consistency within the
	guide the types of	local planning
	residential uses within a	framework.
	commercial zone.	
Part 4, Clause 26 (3) and	Modification to wording from	Clarity of provisions.
(4)	'R60-100' to 'R60/100'.	

8. RECOMMENDATION

Recognising the observations and proposed amendments under Part 7 of this Report of Review, Council recommends that, pursuant to Regulation 66 of the *Planning and Development (Local Planning Schemes) Regulations 2015*:

- 1. The City of Vincent Local Planning Scheme No. 2 is **satisfactory** in its existing form; and
- 2. The City of Vincent Local Planning Strategy is **satisfactory** in its existing form.

APPENDIX 1 - SUMMARY OF SCHEME AMENDMENTS

Amendment Number	Summary of Amendment	Date of Gazettal	Theme
1	Changes to scheme to update various provisions for consistency with the Regulations. Minor various updates throughout scheme. Quality of life updates made after gazettal.	3 August 2018	Minor text amendments
2	Replacing clauses as they apply to a specific development area within the scheme (Cl. 26.6)	21 December 2018	Development controls
4	Reclassifying a portion of land from Public Purpose - Primary school to open space and Public open space to Public Purpose - Primary school. In effect a land swap between the City and private institution.	28 February 2020	Land swap to facilitate better open space access
5	Modification to clause 26 (6) within the scheme to remove criteria for maximum subdivision of lots within North Perth.	Not Gazetted	Development requirements
Metropolitan Redevelopment Authority (MRA) normalisation	Normalisation into the Scheme of areas previously under the care and control of the MRA.	16 October 2020	MRA normalisation

6	Bed and Breakfast, Holiday Accommodation and Holiday House	20 August 2021	Development controls
	defined in the Scheme and zoning table		

APPENDIX 2 - SUMMARY OF LOCAL PLANNING POLICIES

Policy number	Detail of Policy	Last reviewed	Upcoming review
7.1.1 - Built Form	The primary development assessment and control document for buildings within the City.	Nov 2020	Pending Medium Density Design Guidelines
7.5.1 - Minor Nature Development	Exemption criteria for certain development within the City.	June 2013	In progress
7.5.2 - Signs and Advertising	Criteria for the assessment and approval of signage and general advertising.	October 2020	In progress
7.5.3 - Education and Care Services	Assessment criteria for Child Care Service uses.	March 2018	In progress
7.5.4 - Substantial Commencement of Development	Provisions to prescribe 'Substantial Commencement' as it relates to development approval.	August 2013	2022/23
7.5.5 - Domestic Satellite Dishes, Microwave antenne and tower masts	Assessment criteria for external fixtures.	March 2010	2022/23

Policy number	Detail of Policy	Last reviewed	Upcoming review
7.5.6 - Telecommunication Facilities	Assessment criteria and information on telecommunication facilities.	Feb 2012	2023/24
7.5.7 - Licenced Premises	Assessment criteria and general information on Licenced Premises.	March 2014	2023/24
7.5.8 - Temporary Viewing Platform	Assessment criteria for viewing platforms required for multiple storey development sales.	April 2014	2022/23
7.5.10 - Sustainable Design	Assessment criteria for sustainable development.	March 2011	2022/23
7.5.13 - Percent for Public Art	Criteria for the assessment of public art proposals, associated with development applications.	Sep 2015	In progress
7.5.15 - Character Areas and Heritage Areas	Assessment criteria and guidelines for areas of the City considered to hold specific 'Character' or Heritage value.	March 2021	In progress
7.5.19 - Amalgamation Condition on Planning approvals	Guidance on the operational requirement for lot amalgamation, required through development approval.	Dec 2011	2023/24
7.5.21 - Sound Attenuation	Assessment criteria for noise identification and mitigation measures to specific land uses.	July 2012	2024/25
7.5.22 - Consulting Rooms	Assessment criteria for consulting room land uses.	March 2013	In progress
7.5.23 - Construction Management Plans	Guidelines on the provision of construction management plans.	June 2014	2023/24

Policy number	Detail of Policy	Last reviewed	Upcoming review
7.4.2 Aged or Dependent Persons Dwellings	Additional provisions to guide assessment of development.	Feb 2013	2022/23
7.4.5 - Temporary Accommodation	Assessment criteria and guidelines for 'Bed and Breakfast' type uses.	Feb 2013	2020/21
7.4.9 - Encroachments Over Crown Lands	Position statement and assessment criteria on encroachments.	April 2009	2022/23
7.6.1 - 7.6.9 (Inclusive) - Heritage Management Policies	Various policy provisions and criteria relating to Heritage Listed properties.	Various	Current
7.7.1 - Non-Residential Development Parking Requirements	Assessment criteria and guidance on calculating minimum car parking requirements for development.	Unknown	In progress
7.7.2 - Car Sharing	Position statement and guidance on new development car sharing services.	June 2015	2024/25
Appendix 3 - Design Guidelines for Richmond on the Park	Development guidelines for 'Richmond on the Park' (North Perth)	Unknown	2023/24
Appendix 6 - Brookman and Moir Street Design Guidelines	Development guidelines for the heritage area of Brookman and Moir Streets (Perth).	August 2012	2021/22
Appendix 8 - Highgate Design Guidelines	Development guidelines for the area bounded by Smith, Broome and Wright Street (Highgate).	Unknown	2023/24

Policy number	Detail of Policy	Last reviewed	Upcoming review
Appendix 11 - Non-Conforming Use Register	Register of all current non-conforming uses.	June 2013	2023/24
Appendix 12 - Elven on the Park Design Guidelines	Development guidelines for 'Elven on the Park' (North Perth).	Sep 2005	2023/24
Appendix 14 - Design Guidelines No.95 Lot 7 and Part Lot 76 Chelmsford Road	Development guidelines for No. 95 (Lot 75 and Part lot 76) Chelmsford Road (Mount Lawley).	June 2005	2023/24

APPENDIX 3 - STATE PLANNING POLICY SUMMARY

State Planning Policy	Purpose of Policy	Consistent with Scheme?
Swan-Canning River System (SPP 2.10)	To provide guiding principles for future land use and development along the Swan-Canning River system.	Yes
Historic Heritage Conservation (SPP 3.5)	To set out the principles of sound and responsible planning for the conservation and protection of Heritage.	Yes
Activity Centres for Perth and Peel (SPP 4.2)	To set the overarching framework for activity centres within the Perth Metropolitan region.	Yes
Road and Rail Noise (SPP 5.4)	To provide land use planning guidance where sensitive land uses abut major transport and traffic links.	Yes
Design of the Built Environment (SPP 7.0) Precinct Design (SPP 7.2) and Residential Design Codes of WA (SPP 7.3)	A suite of policies which provide guidance and statutory provisions relating to development.	Yes