6.4 OUTCOME OF 12 MONTH DIAGONAL DIVERSION TRIAL/PROPOSED REDUCTION OF SPEED LIMIT WITHIN AREA BOUNDED BY CHARLES, FITZGEARLD, ANGROVE AND VINCENT STREETS

Attachments: 1. Consultation Comments

2. Online Survey

RECOMMENDATION:

That COUNCIL:

- 1. NOTES the outcome of the consultation in regard to -
 - 1.1 a proposed 12 month trial of a 'diagonal diversion' at the intersection of Alma Road and Leake Street.
 - 1.2 the proposed reduction of the speed limit to 40 km/h on local roads within the area bounded by Charles, Fitzgerald, Angove and Vincent Streets; and
- 2. NOT PROCEED with the 12 month trial of the 'diagonal diversion' (closure) of Leake Street and Alma Road, North Perth; and
- 3. ENDORSES progression of a formal application to Main Roads Western Austraila (MRWA) for the approval of a 40km/h zone in North Perth area bounded by Charles Street (West), Angove Street (North), Fitzgerald Street (East) and Vincent Street (South).
- 4. ENDORSES, subject to MRWA approval, Administration to progress the project with MRWA and commence preparation of the signage plans and engagement with the community to advertise the speed zoning changes, noting that this will need to be completed prior to the formal enactment of the new speed zones.

PURPOSE OF REPORT:

To inform Council of the results of the consultation regarding the following proposals –

- 12 month trial of a 'diagonal diversion' at the intersection of Leake Street and Alma Road, North Perth;
 and
- Seek Council approval to progress the formal application and following enactment of the new 40km/h Zone in North Perth (bounded by Charles, Angove, Fitzgerald and Vincent Streets).

BACKGROUND:

At its meeting held 5 April 2022 Council approved the installation of raised intersection plateaus at various locations in North Perth. Council further requested Administration to undertake community consultation in respect to the implementation of a 12 month trial diagonal diversion/closure at the intersection of Leake Street and Alma Road in North Perth, as well as a proposal to implement a 40km/h zone in North Perth.

Council requested the outcomes of consultation be returned for consideration at its August 2022 meeting.

Administration consulted residents of the affected streets asking for responses to these two proposals as well as confirmation that the respondent is a resident of the streets outlined in the proposal.

The area mentioned above is a mix of residential, commercial and educational facilities.

DETAILS:

Consultation was undertaken from 24 June 2022 and closed to public comment on the 18 July 2022.

At the conclusion of the consultation period for the diagonal diversion of Alma Road and Leake Street, 85 responses were received in total. A majority of responses (77%) were not in favour of the trial going ahead.

Item 6.4 Page 1

Following a high-level desktop traffic analysis, it is expected that;

- Access for north and south bound traffic travelling on Leake Street would be negatively impacted, primarily during peak traffic flow periods, following implementation of the diagonal diversion.
- Traffic flow for both east and west bound traffic on Alma Road would also be negatively disrupted during peak traffic flow periods, with overflow traffic impacting on small adjacent laneways.

At the conclusion of the consultation period for the new 40km/h Zone, 36 responses were received with the majority (64%) in favour of Council seeking MRWA approval to implement a speed reduction to 40km/h within the area bounded by Charles, Angove, Fitzgerald and Vincent Streets.

Following a high-level desktop traffic analysis, it is expected that;

- Lowering the speed limit from 50km/h to 40km/h will reduce the risk of severe accidents.
- It is unlikely that traffic flow will be affected on the traffic network following implementation of the speed reduction.

CONSULTATION/ADVERTISING:

Consultation was undertaken from 24 June 2022 to 18 July 2022. Consultation packages were hand delivered to businesses and residents in the streets affected by the proposal as well as online submissions sought via a public consultation link on the City of Vincent website.

LEGAL/POLICY:

Nil

RISK MANAGEMENT IMPLICATIONS

Low: It is low risk for Council to not implement the diagonal diversion and proceed with pursuing MRWA to implement 40km/h to the zone listed in the report

STRATEGIC IMPLICATIONS:

This is in keeping with the City's Strategic Community Plan 2018-2028:

Accessible City

We have better integrated all modes of transport and increased services through the City.

Connected Community

We are an inclusive, accessible and equitable City for all.

Sensitive Design

Our planning framework supports quality design, sustainable urban built form and is responsive to our community and local context.

Innovative and Accountable

We are open and accountable to an engaged community.

SUSTAINABILITY IMPLICATIONS:

Active transport such as walking and cycling would likely benefit from a lower speed zone by improving the traffic safety environment in the area.

PUBLIC HEALTH IMPLICATIONS:

Active transport such as walking and cycling would likely benefit from a lower speed zone by improving the traffic safety environment in the area..

Item 6.4 Page 2

FINANCIAL/BUDGET IMPLICATIONS:

There are no budget implications not to implement the trial diagonal diversion. The City has listed on budget funds to proceed with the 40km/h zone implementation estimated to cost \$20,000 - \$30,000.

COMMENTS:

Based on the consultation feedback, Administration recommends that;

- The City does not proceed with the 12 month trial of the diagonal diversion (closure) of Leake Street and Alma Road North Perth given the negative traffic impact on the road network and lack of community support.
- Council endorses a formal application to be issued to MRWA for approval and subsequent enactment
 of the new speed zones in North Perth area bounded by Charles, Angove, Fitzgerald and Vincent
 Streets.

Item 6.4 Page 3

ALMA ROAD AND LEAKE STREET DIAGONAL CLOSURE AND SPEED REDUCTION FROM 50KM/H TO 40KM/H WITHIN NORTH PERTH

SL/NO		DIAGONAL	CLOSURE	40KM/H	R	Comments	
	Address	YES	NO	YES	NO		
1	Alfonso	1		1		No comment	
2	Alfonso		1	1		Prefer View St to be re-opened over Leake-Alma closure	
3	Alfonso	1		1		No comment	
4	Alfonso	1		1		Also consider slow point near the entry to View St from Charles St	
5	Alma	1		1		No comment	
6	Alma		1	1		Will impact access to town hall, Coles and other services. Require larger vehicles to take routes more aligned with their size	
7	Alma	1		1		Extension of speed hups and speed cameras needed. Speeding between Charles to Fitzgerald	
8	Alma		1	1		Will increase in traffic on Vine given narrow carraige and existing on-street parking. Safety and noise concern too	
9	Alma	1		1		No comment	
10	Alma	1		1		No comment	
11	Alma		1		1	trucks and increased traffic past the school will put children at risk. View-Charles is blackspot, will create more issues	
12	Alma	1		1		Happy with the trial	
13	Alma	1		1		No comments	
14	Alma		1	1		Closure complcated to access the shopping center. Already many "No Left Turn" and "Right Only " has impacted this route	
15	Alma	1		1		Recent speed plateaus are enough to reduce speed	
16	Alma		1		1	Many 'No right Turns"+ busy roads and hard to get out of the neighbourhood. Recent plateau are enough	
17	Angove	1		1		No comment	
18	Angove		1		1	Closures, blockages, no right turns are inconvieniences.	
19 20	Angove Angove	1		1	-	Suggest another raised plateau at Alma-Leake No comment	
21	Angove	1	1	1	-	Can increase traffic volume in View Street	
22	Angove		1	1	-	access problem to shopping centre	
23	Angove	1	'	<u> </u>	-	No comment	
24	Camelia	<u> </u>	1	1		40km/h will make area safe but diagonal closure will divert traffic to nearby streets.	
25	Camelia		1		1	No traffic issue in North perth and it is not supported	
26	Camelia	1		1		No comment	
27	Camelia	1		1		concerned about dangerous intersection	
28	Camelia	1		1		40km/h required n Camelia st	
29	Charles		1	1		No Access to North perth Plaza forcing to use major roads	
30	Chelmsford		1	1		Suggestion of partial closure	
31	Chelmsford	1		1		Support due to increase in hoons	
32	Chelmsford		1	1		No comment	
33	Claverton		1		1	No comment	
34	Claverton		1	1	_	No comment	
35	Claverton		1	1		Age care facility will be blocked resulting and blockage of ambulance	
36	Claverton		1	1		Already many restrictions	

27	Olavartan				_	Involver for longer delivery tracks which will be	
37	Claverton		1		1	problem for larger delivery trucks which will be diverted to View st which is already congested	
38	Fitzgerald		1	1		Will increase volume in Vine and Angiove	
39	Fitzgerald	1		1		No comment	
40	Glebe	1		1		It will also deter the cut through	
41	Grosvenor	1		1		Safety and quality of life can be positively impacted	
42	Leake	1		1		Vehicles using Alma Rd as rat run	
43	Leake		1		1	No comment	
44	Leake		1		1	No comment	
45	Leake		1	1		Do not want more trucks driving over humps and waking up in early hours.	
46	Leake		1		1	Suggest it is waste of money.	
47	Leake	1		1		Make street safer for pedestrians, seniors, children.	
48	Leake	1		1		Lived 45 years with hope of such changes	
49	Leake		1	1		No comment	
50	Leake		1	1		Prefer no larger vehicles on nearby street	
51	Leake		1		1	No access to shopping centre. No speeding in the area and new humps are enough	
52	Leake	1		1		No comment	
53	Leake		1		1	Business need roads for transport	
54	Leake		1		1	Negative impact on residents of Glebe. Will	
55	Leake St				<u> </u>	increase in frequency and volume of traffic Negative impact on residents of Glebe. Will	
			1		1	increase in frequency and volume of traffic	
56	Persimmon		1		1	Coles trucks to use alternative route	
57	Persimmon		1		1	Unnecessary	
58	Persimmon		1		1	Never been a problem	
59	Raglan		1	1		Unnecessary proposal	
60	Sekem	1		1		it was on 5 single sided pages with a lot of complicated bits to fill in even though it wasn't very clear exactly how you wanted us to give you feedback. A waste of paper and postage. Especially as we got 2 copies! You also had another whole page just to ask us to subscribe to the newsletter which is pretty wild, just format the other page that had dotted lines and double side the thing.	
61	View	1		1		No comment	
62	View		1			Commented only on diagonal closure	
63	View	1		1		No comment	
64	View	1		1		No comment	
65	View	1		1		Used by commercial vehicles	
66	Vincent		1		1	possibly build up traffic around smaller street	
67	Vincent	1			1	Suggest Alma cul-de-sac	
68	Vine	1		1		The closure will create safe area for pedestrians	
69	Vine	1		1		experience extreme traffic noise	
70	Vine	1		1		No comment	
71	N/A		1	1		Will increase in traffic volume in View st, impact access,	
72	N/A		1	1		Trial should be 6 months	
73	N/A		1	1		It is shifting the problem from one street to another.	
74	N/A	1		1		Traffic will be directed to local and distributor roads	
75	N/A		1	1			
76	N/A		1		1	No comment	
77	N/A		1		1	Prefer free movement around own suburb.	
78	N/A	1		1		Increase in traffic increase in risk of incident so diagonal closure is expected to mitigate and eliminate	
79	N/A		1		1	Suggest cul-de-sac Alma Rd, the diagonal closure will impact on access to many facilities.	

		37	46	60	21		
83	N/A	1		1		very necessary for saety of pedestrians	
82	N/A		1	1		Happy with recent raised plateau	
81	N/A		1	Shifting problem from one are to another		Shifting problem from one are to another	
80	N/A		1			Only commented on diagonal closure	

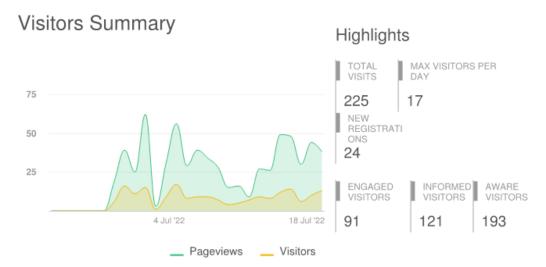
Project Report

24 May 2017 - 18 July 2022

The City of Vincent

Proposed 12 month trial diagonal closure and 40 km/h speed limit





Aware Participants	193	Engaged Participants	91			
Aware Actions Performed	Participants	Engaged Actions Performed	Registered Unverified		d Anonymous	
Visited a Project or Tool Page	193					
Informed Participants	121	Contributed on Forums	0	0	0	
Informed Actions Performed	Participants	Participated in Surveys	36	0	55	
Viewed a video	0	Contributed to Newsfeeds	0	0	0	
Viewed a photo	0	Participated in Quick Polls	0	0	0	
Downloaded a document	27	Posted on Guestbooks	0	0	0	
Visited the Key Dates page	0	Contributed to Stories	0	0	0	
Visited an FAQ list Page	0	Asked Questions	0	0	0	
Visited Instagram Page	0	Placed Pins on Places	0	0	0	
Visited Multiple Project Pages	32	Contributed to Ideas	0	0	0	
Contributed to a tool (engaged)	91					

The City of Vincent: Summary Report for 24 May 2017 to 18 July 2022

ENGAGEMENT TOOLS SUMMARY



Tool Type	Engagement Tool Name	Tool Status	Visitors	Contributors		
	Engagement root vanie	1001010100	7101010	Registered	Unverified	Anonymous
Survey Tool	12-month trial of a 'diagonal closure' at the intersectio	Archived	96	10	0	55
Survey Tool	Permanent reduction of speed limit from 50km/hr to 40km/h	Archived	66	36	0	0

Page 2 of 7

The City of Vincent: Summary Report for 24 May 2017 to 18 July 2022

INFORMATION WIDGET SUMMARY



Widget Type	ype Engagement Tool Name		Views/Downloads
Document	North Perth Diagonal Closure - Alma Rd & Leake Street - 40km Speed	27	31

Page 3 of 7

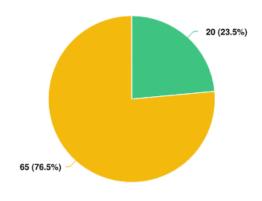
The City of Vincent: Summary Report for 24 May 2017 to 18 July 2022

ENGAGEMENT TOOL: SURVEY TOOL

12-month trial of a 'diagonal closure' at the intersection of Alma Road and Leake Street



Do you support a 12-month trial of a 'diagonal closure' at the intersection of Alma Road and Leake Street?

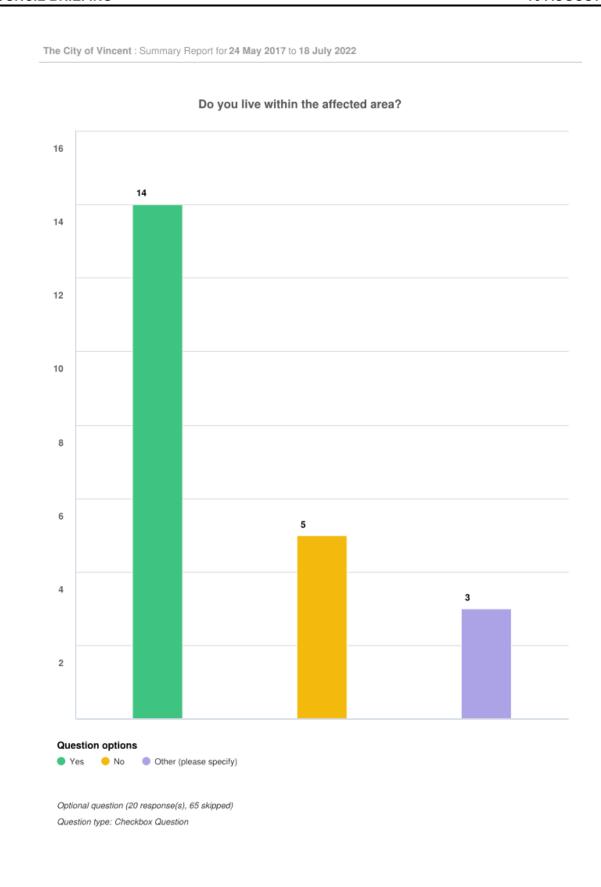




Mandatory Question (85 response(s))

Question type: Radio Button Question

Page 4 of 7



Page 5 of 7

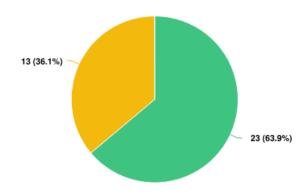
The City of Vincent: Summary Report for 24 May 2017 to 18 July 2022

ENGAGEMENT TOOL: SURVEY TOOL

Permanent reduction of speed limit from 50km/hr to 40km/hr within North Perth



Do you support the permanent reduction of speed limit from 50km/hr to 40km/hr within North Perth?(North Perth area bounded ...



Question options Yes No

Mandatory Question (36 response(s))
Question type: Radio Button Question

Page 6 of 7

