5.2 LOCAL PLANNING POLICY NO. 7.5.15 - CHARACTER STREETS (FORMERLY CHARACTER AND HERITAGE AREAS) APPROVAL FOR ADVERTISING

Attachments:

- 1. Local Planning Policy No. 7.5.15 Character Retention and Heritage Areas
- 2. Draft Amended Local Planning Policy No. 7.5.15 Character Streets
- 3. Draft Appendix 6 to Local Planning Policy No. 7.5.15 Florence Street
- 4. Draft Appendix 7 to Local Planning Policy No. 7.5.15 Prospect Place
- 5. Draft Appendix 8 to Local Planning Policy No. 7.5.15 Hammond Street
- 6. Draft Appendix 9 to Local Planning Policy No. 7.5.15 Ivy Street
- 7. Draft Appendix 10 to Local Planning Policy No. 7.5.15 Strathcona Street

RECOMMENDATION

That Council:

- 1. PREPARES the amendments to Policy No. 7.5.15 Character Streets included as Attachment 2, 3, 4, 5, 6 and 7 in accordance with Schedule 2, Part 2, Clause 5 of the *Planning and Development (Local Planning Schemes) Regulations 2015*;
- 2. AUTHORISES the Chief Executive Officer to advertise the proposed amendment in accordance with Schedule 2, Part 2, Clause 4(1) of the *Planning and Development (Local Planning Schemes) Regulations 2015*; and
- 3. NOTES that at the conclusion of advertising all submissions received, and any updates to Policy No. 7.5.15 Character Streets will be presented to Council for consideration.

PURPOSE OF REPORT:

For Council to consider the proposed amendments to Local Planning Policy No. 7.1.15 – Character Streets for public notice, including the draft Florence Street, Prospect Place, Hammond Street, Ivy Street and Strathcona Street Character Street Guidelines.

BACKGROUND:

A Character Retention Area (CRA) in accordance with Local Planning Policy No. 7.1.15 – Character Retention Areas and Heritage Areas (LPP 7.1.15) is a collection of houses, streets or part or whole of a suburb that contains built form characteristics valued by the community. A CRA is set up to have 'Deemed to Comply' provisions and a Local Housing Objective. It operates in a similar way to the Residential Design Codes of WA.

Since 2015, three CRAs have been adopted under LPP 7.1.15 (Carr, St Albans, The Boulevard and Matlock Streets). The process of establishing the third CRA, 'The Boulevard and Matlock Street CRA', has highlighted areas for improvement surrounding the communication and consultation process that is followed. This CRA took significant time, did not result in a clear understanding by the community of the proposal and led to disagreement within the community and frustration in the delay of an outcome. There is a need to improve the process for future CRA's.

DETAILS:

A draft amended LPP 7.1.15 has been prepared at **Attachment 2**. This maintains the existing framework and makes amendments to achieve the ultimate goal of a quicker adoption of a character street, while balancing the need to develop these guidelines effectively with affected members of the community.

Administration is presenting the draft amended LPP 7.1.15 with Character Street Guidelines for five 'pilot' streets, to be considered. These include Draft Appendix 6 - Florence Street, Draft Appendix 7 - Prospect Place, Draft Appendix 8 - Hammond Street, Draft Appendix 9 - Ivy Street and Draft Appendix 10 - Strathcona Street, included as **Attachment 3**, **4**, **5**, **6** and **7** respectively.

Amended Policy

The draft amended LPP 7.1.15 has three main changes. These changes and the reason for each change are explained below. This will ensure the process of recognising and adopting character streets is efficient, clear and equitable.

Change	Why this has changed	What this change will create
The name of the policy, and reference to 'Character Retention', has been replaced with 'Character Streets'.	It is important to remove the concept of 'retention' as this is more closely aligned with the perception of heritage protection.	A policy which is promoted to the community as being a way to protect the valued characteristics of where they live and is clear about what character elements encompass.
The process for establishing a 'Character Street' has been amended to put the onus on the City to undertake a preliminary investigation into character elements, which is then workshopped with the community.	This allows members of the community to comment on proposed provisions, which will empower the community to have a say on the specific area provisions rather than the concept of character generally. To assist in expediting the process for the guidelines, with a view of reducing the time between nomination and endorsement.	Community participation and empowerment through the assessment of the character elements of the specific street. A quicker, but equitable approach to character.
Clarification as to how the policy affects development application assessments, prior to guidelines being endorsed by Council.	During some recent development application assessments in areas that have pending character nominations, questions have been asked of Administration as to what an existing nomination has on this process. Given that a guideline needs to be endorsed before it has any effect, it is suggested that wording changes reinforces this position.	A clear process for both the community and Administration when a development application is lodged.

Outstanding Character Nominations

The City currently has seven nominations for character streets. These were received between late 2019 to early 2020 and, due to resourcing, have been unable to progress from nomination stage. It is expected that by advertising the draft amended LPP 7.1.15 and revising this process, the City can progress five of these streets with the draft amended LPP 7.1.15.

The nominations for the five streets that are recommended to be advertised as part of the draft amended LPP 7.1.15 represent the oldest nominations that have been outstanding the longest. These streets also represent approximately 60 (out of a total of approximately 100) individual land parcels that currently have nominations outstanding. Progressing these five streets provides an opportunity to cover the majority of outstanding nominations. Details of the five nominations to be progressed are included below:

The nomination for Florence Street, received on 24 December 2019, was supported by 41 percent of the landowners at the time of nomination affected by the proposed guidelines. It is noted that Florence Street comprises of a number of large, grouped dwelling developments. In calculating the above percentage, each grouped dwelling was counted as one lot and all individual landowners of the grouped dwellings were not included in the calculation.

The nomination for Prospect Place, received on 24 January 2020, reflects support from 42 percent of the landowners at the time of nomination.

The nomination for Hammond Street, received on 24 January 2020, reflects support from 53 percent of affected landowners at the time of nomination.

The nomination for Ivy Street, received on 24 January 2020, reflects support of only one of nine affected properties. The nomination was received with evidence of efforts to seek a response from all landowners. The City notes the historical character of the street, reflected in some of the development which has changed over time. Although there is limited support, due to the proximity of Ivy Street to the other trial Character Streets, Administration is proposing to seek input from the landowners during the community consultation process.

The nomination for Strathcona Street, received on 24 January 2020, shows support from 56 percent of affected landowners at the time of nomination.

A preliminary investigation of the nominated streets determined that all five streets make a positive contribution towards the built character of Vincent, having retained character dwellings. No consultation or workshop has been undertaken to date, however there is sufficient landowner support through the nominations to warrant further consultation with all affected landowners.

Should the amended process, policy and consultation go ahead, the remaining nominated streets of Kalgoorlie Street and Wilberforce Street in Mount Hawthorn would be processed at the start of 2022, with the intent to present these to Council for final determination in June 2022.

Following the determination of all current nominations the City intends to be proactive in seeking nominations of Character Streets and would promote the new process and outcomes to encourage nomination from the community. Depending on the context and nature of future nominations, these could be processed within six months of receiving a nomination under the proposed process and amended policy.

CONSULTATION/ADVERTISING:

In accordance with the City's Policy No. 4.1.5 - Community Consultation, public notice of all new and significantly amended policies must be provided for a period exceeding 21 days in the following ways:

- Notice published on the City's website;
- Notice posted to the City's social media;
- Notice published in the local newspapers;
- Notice exhibited on the notice board at the City's Administration and Library and Local History Centre;
 and
- Letters distributed to relevant local businesses and community groups.

Under the *Local Planning Scheme Regulations 2015*, the period for making submissions on a policy must not be less than a period of 21 days (Part 2, Division 2, Clause 4. (2)).

Public notice of the draft amended LPP 7.1.15 will be provided from 23 August 2021.

In addition to this, the City will engage with affected landowners directly through individual workshops, ensuring any modifications to the specific Character Street Guidelines are done so in a manner that enhances character design elements and achieves positive resident participation. Administration will also ensure that dialogue around heritage protection is clear and that LPP 7.1.15, if adopted, will only apply to development that is visible from the street.

LEGAL/POLICY:

Section 2.7(2)(b) of the Local Government Act 1995 provides Council with the power to determine policies.

The City's Policy Development and Review Policy sets out the process for the development and review of the City's policy documents.

The Planning and Development Act 2005 & Planning and Development (Local Planning Schemes)
Regulations 2015 (the Regulations) provide the criteria for creating, amending, and reviewing Local Planning Policies.

Development controls are contained within the City's Local Planning Scheme No. 2 and State Planning Policy No.7.3 – Residential Design Codes of Western Australia.

RISK MANAGEMENT IMPLICATIONS

Low: It is low risk for Council to authorise public notice of the draft amended LPP 7.1.15.

STRATEGIC IMPLICATIONS:

This is in keeping with the City's Strategic Community Plan 2018-2028:

Sensitive Design

Our planning framework supports quality design, sustainable urban built form and is responsive to our community and local context.

Our built form character and heritage is protected and enhanced.

Innovative and Accountable

We are open and accountable to an engaged community.

SUSTAINABILITY IMPLICATIONS:

The adoption of the draft amended LPP 7.1.15 and associated draft Character Street Guidelines for Prospect Place, Florence Street, Hammond Street, Ivy Street and Strathcona Street will ensure sustainable development outcomes in the future by encouraging the retention and renovation of older building stock through flexible guidelines.

PUBLIC HEALTH IMPLICATIONS:

This report has no implication on the priority health outcomes of the City's Public Health Plan 2020-2025.

FINANCIAL/BUDGET IMPLICATIONS:

The cost of advertising and implementing the draft amended LPP 7.1.15 and associated guidelines will be met through the City's existing operational budget.

COMMENTS:

The adoption of the draft amended LPP 7.1.15 is designed to process Character Street nominations more efficiently and ensure that any new development is sensitive and respectful to the existing neighbourhood character within the proposed guideline areas. In considering the need to balance both an equitable approach to redevelopment while promoting character elements, it is recommended that Council adopts for advertising the draft amended LPP 7.1.15 and associated guidelines for discussion with the community.

By ensuring that we process the existing nominations in an efficient and appropriate manner, we will fundamentally promote the City as a local government that provides appropriate measures to enhance its unique built form features and qualities.

LOCAL PLANNING POLICY: CHARACTER RETENTION AREAS AND HERITAGE AREAS



Legislation / local law requirements	This Policy has been prepared under the provisions of Schedule 2, Part 2 and 3 of the <i>Planning and Development (Local Planning Schemes) Regulations</i> 2015.
Relevant delegations	16.1.1 Determination of various applications for development approval under the City's Local Planning Scheme
Related policies, procedures and supporting documentation	Nil

PART 1 - PRELIMINARY

PURPOSE

The purpose of this Policy is to:

- 1. Establish a framework to identify areas within the City of Vincent that contain characteristics that are valued by the community; and
- 2. Provide guidance on development in identified Character Retention Areas and Heritage Areas.

OBJECTIVE

- To identify areas within the City that contain characteristics valued by the community to be known as Character Retention Areas and/or Heritage Areas;
- To establish a planning and design framework to protect the streetscapes located within Character Retention Areas and/or Heritage Areas;
- To ensure that new buildings and additions to existing buildings will be sympathetic to the unique character of the streetscape; and
- To distinguish between buildings within each Character Retention Area and/or Heritage Areas that contribute to the integrity of the streetscape and those which do not.

SCOPE

This Policy applies to:

- 1. The process used to identify and formally recognise Character Retention Areas and Heritage Areas;
- 2. The identification and listing of development standards which will be used in assessing all development applications for properties within those Character Retention Areas and Heritage Areas;
- 3. Appendix 1 of this Policy applies to applications for development in the St Albans Avenue Character Retention Area identified in Table 1 in Appendix 1;
- 4. Appendix 2 of this Policy applies to applications for development in the Harley Street Heritage Area identified on Figure 1 in Appendix 2;

Page | 1 of 31 CM D21/245

LOCAL PLANNING POLICY: CHARACTER RETENTION AREAS AND HERITAGE AREAS



5. Appendix 3 of this Policy applies to applications for development in the Carr Street Character Retention Area identified on Figure 1 in Appendix 3;

- 6. Appendix 4 of this Policy applies to applications for development in the Janet Street Character Retention Area identified on Figure 1 in Appendix 4; and
- 7. Appendix 5 of this Policy applies to applications for development in The Boulevarde and Matlock Street Character Retention Area identified in Table 1 in Appendix 5.

RELATIONSHIP TO OTHER DOCUMENTS

This Local Planning Policy forms part of the City of Vincent local planning policy framework. Where this Policy is inconsistent with the City's local planning scheme, the local planning scheme prevails. Where this Policy is inconsistent with an adopted Local Development Plan, Activity Centre Plan or Structure Plan, the adopted Local Development Plan, Activity Centre Plan or Structure Plan prevails.

Where this Policy is permitted to amend or replace the Deemed to Comply provisions under Clause 7.3.1(a) of the Residential Design Codes, the provisions of this Policy shall prevail. Where this Policy augments the Design Principles under Clause 7.3.1(b) of the Residential Design Codes by providing Local Housing Objectives, both the Design Principles of the Residential Design Codes and the Local Housing Objectives of this Policy shall apply.

Where this Policy is inconsistent with the provisions of another local planning policy the provisions of this Policy shall prevail.

Page | 2 of 31 CM D21/245

LOCAL PLANNING POLICY: CHARACTER RETENTION AREAS AND HERITAGE AREAS



PART 2 - POLICY PROVISIONS

1. Development Standards

- 1.1. Applications for development that comply with the relevant 'Deemed to Comply' policy provisions and 'Local Housing Objectives' are considered to meet the Policy Objectives.
- 1.2 Applications for development that seek departure from the 'Deemed to Comply' policy provisions may be deemed to be acceptable where:
 - 1.2.1 The applicant applies for assessment, and provides adequate justification, against the relevant Design Principles of the R-Codes, Design Objectives, Local Housing Objectives, Policy Objectives and Objectives of the local planning scheme; and
 - 1.2.2 The application obtains the support of the City's Design Advisory Committee where the City determines it to be necessary.
- 1.3 The City will assess and determine at its discretion that the same or better outcome will be achieved than would have been provided by the 'Deemed to Comply' criteria.
- 1.4 Applications for development shall include a contextual elevation showing the elevation of the proposed development and the existing development on the adjoining properties either side pursuant to Schedule 2, Part 8, Clause 63(1)(d) of the *Planning and Development (Local Planning Schemes) Regulations 2015.*

2. Character Retention Area Nomination

- 2.1 A Character Retention Area may include the following:
 - 2.1.1 A collection of no less than five adjoining buildings;
 - 2.1.2 A street block; or
 - 2.1.3 A part of, or whole suburb.
- 2.2 A Character Retention Area may be nominated in writing by a member of the public or by the City.
- 2.3 The City will only proceed with the nomination of the Character Retention Area where it is demonstrated by the nominee that owners of at least 40% of affected properties support proceeding with the nomination.

3. Consultation and Preparation of Guidelines

- 3.1 Following the successful nomination of a Character Retention Area, all owners of the affected properties will be notified of the intention to proceed with the nomination.
- 3.2 The City will invite all owners of the affected properties to attend a facilitated workshop to:
 - 3.2.1 Discuss what the prevailing character of the area is and how it can best be protected;
 - 3.2.2 Agree which buildings contribute to the character of the area and which do not; and
 - 3.2.3 Prepare a policy framework (the Guidelines) and draft provisions to protect the identified character of the area.
- 3.3 This workshop will be held at a mutually agreed time between the City and the owners of the affected properties. This group is not a decision making authority but acts only in an advisory capacity.

Page | 3 of 31 CM D21/245

LOCAL PLANNING POLICY: CHARACTER RETENTION AREAS AND HERITAGE AREAS



3.4 The City may abandon the nomination at any time during this process if there is a prevailing view from the community that it no longer wishes to proceed.

4. Approval of the Guidelines

- 4.1 Once the draft Guidelines have been prepared, Administration will request that Council initiate formal consultation in accordance with the City's community consultation policy.
- 4.2 Following advertising, Council will be asked to approve, refuse or approve with modifications the Guidelines to be included as an appendix to this policy based on the submissions received.

5. Amendments to the Guidelines

- 5.1 The City may consider amending the Character Retention Area Guidelines where it can be demonstrated that owners of at least 40% of the affected properties support the amendment(s).
- 5.2 Council must initiate formal consultation to advertise any amendment(s) in accordance with the City's community consultation policy.
- 5.3 Following advertising, Council will be asked to determine the amendment(s) on the basis of the submissions received.

Rescission of a Character Retention Area

- 6.1 The City will only consider initiating the removal of a Character Retention Area where it can be demonstrated that owners of at least 60% of the affected properties support their removal.
- 6.2 If supported, Council must initiate formal consultation to amend the policy to remove the Character Retention Area in accordance with the City's community consultation policy.
- 6.3 Following advertising, Council will be asked to determine the amendment on the basis of the submissions received.

7. Heritage Areas

- 7.1 The City may consider designating a Heritage Area in accordance with Part 3 of Schedule 2 of the *Planning and Development (Local Planning Schemes) Regulations 2015* in the following instances:
 - 7.1.1 Where a nomination has been received for a Character Retention Area in accordance with (1) of this policy and the City is satisfied the area is suitably qualified to be designated as a Heritage Area following a Heritage Assessment;
 - 7.1.2 Where the City has undertaken a Heritage Assessment of any area and is satisfied it is suitably qualified to be designated as a Heritage Area following a Heritage Assessment.
- 7.2 If an area qualifies as a Heritage Area, the City will consult with affected landowners on the designation prior to making a recommendation to Council on whether to proceed in accordance with Part 3 of Schedule 2 of the Planning and Development (Local Planning Schemes) Regulations 2015.

Page | 4 of 31 CM D21/245

LOCAL PLANNING POLICY: CHARACTER RETENTION AREAS AND HERITAGE AREAS



APPENDIX 1: ST ALBANS AVENUE GUIDELINES

Table 1: Properties included in St Albans Avenue Character Retention Area

	Character Retention Areas	Street Number of	Street Number of
	Name	Contributing Buildings	Non-Contributing Buildings
1.	St Albans	6, 8, 10, 12, 14, 16, 18	9, 11A, 17
		7, 11, 15	

St Albans Avenue is located in the suburb of Highgate, to the west of Beaufort Street. Many of the residences located within the area were part of the 1890 Chatsworth Estate development, which was a residential development resulting from the Gold Boom. Buildings constructed during this time contribute to the highly intact and visually cohesive area.

KEY CHARACTERISTICS

- The area is a highly intact example of late nineteenth to early twentieth century residential development comprising fine examples of modest, single storey dwellings constructed in the Federation period of architecture:
- The overall form, style, height, setback and selection of materials of the character dwellings contribute to the uniformity of the streetscape, providing a coherent character with a high level of retained original detail including street facing verandahs and decorative gables;
- Generally consistent lot widths (where semi-detached residences are considered as one);
- A low number of carports or garages to street fronts; and
- Generally consistent setback of dwellings from the street.

DESIRED DEVELOPMENT OUTCOMES

- Retention and conservation of the Federation style dwellings;
- Retention of the visual dominance of late nineteenth to early twentieth century residential development within the Area.

1. DEVELOPMENT GUIDELINES FOR CONTRIBUTING BUILDINGS

Design Objectives 1.1 Demolition 1.1.1 Applications for the full demolition of the façade of dwellings will not be supported.

1.1.2 The removal of original character features from a contributing dwelling which, are visible from the street will not be supported. Where original character features have been removed from dwellings, they should be reinstated where possible.

1.2 Building Setbacks

- 1.2.1 Additions to the building, will only be supported where they are located behind the building.
- 1.2.2 Additions to the side of the original dwelling maybe supported where the applicant can demonstrate to the satisfaction of the Council that there are no adverse impacts on the original building façade and the character of the streetscape.

Page | 5 of 31 CM D21/245

LOCAL PLANNING POLICY: CHARACTER RETENTION AREAS AND HERITAGE AREAS



Design Objectives

1.2.3 Side setbacks variations may be supported where they are in line with the existing dwelling and is in keeping with the rhythm of the existing streetscape.

1.3 Building Walls

1.3.1 Variations to the building wall height may be supported if the proposed height is a continuation of the existing dwelling, and is in keeping with the rhythm of the existing streetscape.

1.4 Building Height

- **1.4.1** Where an addition proposes an additional storey, it must not exceed 1 storey above the number of storeys of the original dwelling.
- **1.4.2** Any additional storey must be setback sufficiently to be in keeping with the rhythm of the streetscape.

1.5 Car Parking, Garages and Car Ports

- 1.5.1 Carports or garages are not to be located within the front setback area. Hardstand car parking bays may be supported where it can be demonstrated that there are no visual impacts on the streetscape.
- 1.5.2 Car ports and garages may be supported where they are located to the side or rear of a dwelling and are set back a minimum of 500mm behind the main building line. The structure must be open or a minimum of 50% visually permeable.

1.6 Street Walls and Fences

- **1.6.1** Traditional fencing types as illustrated in Figure 1 (Appendix 1) are encouraged. Minor variations to the examples indicated in Figure 1 may be supported.
- **1.6.2** The maximum height of new fences facing the street is to be 1200mm above the adjacent footpath level.
- 1.6.3 The maximum height of any solid portion of a new fence is to be 750mm above the adjacent footpath level. The remaining portion (up to 1200mm total height) is to be a minimum of 50% visually permeable.

1.7 External Features and Decorative Treatments

- 1.7.1 Original and intact unpainted surfaces are not permitted to be rendered or painted.
- 1.7.2 Removal of paint/render from originally unpainted/non-rendered masonry is supported.
- **1.7.3** Loft additions may be supported where the development is contained wholly within the roof space and where no visible change to the dwellings appearance from the street is made.

Page | 6 of 31 CM D21/245

LOCAL PLANNING POLICY: CHARACTER RETENTION AREAS AND HERITAGE AREAS



Design Objectives

1.8 Roof Works

1.8.1 New roofing additions must be sympathetic to the existing roof form.

2. DEVELOPMENT GUIDELINES FOR NON-CONTRIBUTING BUILDINGS

Design Objectives

2.1 Demolition

2.1.1 Applications for full demolition of dwellings may be supported.

2.2 Building Setbacks

2.2.1 Setback variations may be supported where they are in line with existing dwellings on the street and is in keeping with the rhythm of the existing streetscape.

2.3 Appearance of Additions & New Dwellings

2.3.1 New dwellings must address the street and be consistent with the bulk and scale of adjacent dwellings.

2.4 Building Height

2.4.1 The height of any new development shall not exceed 2 storeys.

2.5 Street Walls and Fences

- **2.5.1** The maximum height of new fences facing the street is to be 1200mm above the adjacent footpath level.
- 2.5.2 The maximum height of any solid portion of a new fence is to be 750mm above the adjacent footpath level. The remaining portion (up to 1200mm total height) is to be a minimum of 50% visually permeable.
- 2.5.3 The use of contemporary style fences that complement the existing streetscape will be supported.

Page | 7 of 31 CM D21/245

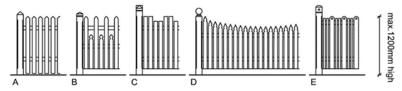
LOCAL PLANNING POLICY: CHARACTER RETENTION AREAS AND HERITAGE AREAS



3. APPROPRIATE FENCING TYPES FOR CHARACTER RETENTION AREAS

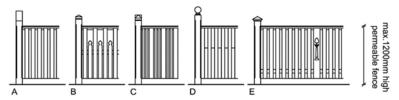
Open Picket Fencing Examples

- Simple pointed picket
- В Alternating picket shape and height
- С Castellated
- D Shaped tops
- Alternating picket width (particular example more typical of California Bungalow)



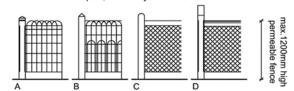
Closed Picket Fencing Examples

- Simple
- Alternating picket shape and height
- Alternating picket width
- ABCDE Closed picket lower, open picket upper.
- Wider picket with decorative cut out (particular example more typical of California Bungalow)

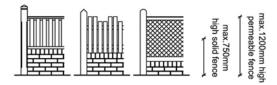


Wire Fencing Examples

A&B Woven wire with timber posts and rails C&D Timber post, rail and cyclone wire



Masonry and Timber Fencing Examples



Page | 8 of 31 CM D21/245

LOCAL PLANNING POLICY: CHARACTER RETENTION AREAS AND HERITAGE AREAS



APPENDIX 2: HARLEY STREET HERITAGE AREA GUIDELINES

These guidelines are to be read in conjunction with the City's Policy 7.5.15 – Character Retention Areas and Heritage Areas.



Figure 1: Harley Street Heritage Area

1. PURPOSE

These guidelines have been adopted for the purpose of preserving and enhancing the established neighbourhood character and amenity of Harley Street, while allowing for new development that meets the changing needs of the community.

The guidelines:

- 1. Provide a comprehensive basis for the control of all development within Harley Street including new development and additions/alterations to existing development;
- 2. Replace the deemed to comply requirements and/or provide additional deemed to comply requirements in relation to certain elements of the R-Codes.

2. STATEMENT OF HERITAGE SIGNIFICANCE

Harley Street has moderate aesthetic value through its dominant display of single storey residences constructed in the Federation style of architecture.

Page | 9 of 31 CM D21/245

LOCAL PLANNING POLICY: CHARACTER RETENTION AREAS AND HERITAGE AREAS



Harley Street has moderate historic value as an almost complete example of a 19th century streetscape, with the residences that were predominantly built in the late1890s -1910s. It provides a good and rare historic record of the accommodation of people in this period.

Harley Street demonstrates a unified and cohesive physical form in the public realm. The overall form, style, height, setback and selection of materials of the historic dwellings contribute to the uniformity of the streetscapes, providing a coherent character with varied levels of intactness.

Harley Street contains a good representation of the wide variety of building design applied to the inner city residential areas during the Gold Rush period of 1891 to 1919. This includes substantial single residential dwellings with individual architectural detail, modest single residential dwellings, semi-detached and terraced dwellings. All these styles are represented in Harley Street, and although alterations have been undertaken to some of the dwellings, and some new replacement development has occurred in the 1980s, the streetscape is largely consistent with the styles of the Gold Boom period and construction applied during this time.

Overall, Harley Street is a highly intact example of late nineteenth to early twentieth century residential development comprising fine examples of modest single storey dwellings constructed in the Federation period of architecture.

3. RECORD OF PLACES OF HERITAGE SIGNIFICANCE

Property Address	Constructed (circa)	Architectural style ¹	Level of Significance
1A-1C Harley	c.1988	Post-war Conventional Suburban Style	No contribution
2 Harley	c.2017	Contemporary	No contribution
3 Harley	c.1898	Federation Bungalow	Moderate contribution
4 Harley	c.1914	Federation Bungalow	Moderate contribution
6 Harley	c.1900	Federation Queen Anne	Moderate contribution
7, 9, 11 & 13 Harley	c.1898	Federation Italianate	Moderate contribution
10 Harley	c.1905	Federation Queen Anne	Moderate contribution
14 Harley	c.2017	Contemporary	No contribution
15A & 15B Harley	c.1982	Reproduction of Federation Terrace	No contribution
16 Harley	c.1908	Federation Queen Anne	Moderate contribution
17 Harley	c.1900	Federation Bungalow	Moderate contribution
19 Harley	c.1900	Federation Bungalow	Moderate contribution
20 Harley	c.1898	Federation Bungalow	Moderate contribution
21 Harley	c.1898	Federation Queen Anne	Moderate contribution
22 Harley	c.1899	Federation Bungalow	Moderate contribution
23 Harley	c.1910	Federation Queen Anne	Moderate contribution
24 Harley	c.1898	Federation Bungalow	Moderate contribution
25 Harley	c.1903	Federation Queen Anne	Moderate contribution
27 Harley	c.1905	Federation Bungalow	Moderate contribution
28 Harley	c.1898	Federation Queen Anne	Moderate contribution
30 Harley	c.1988	Post-war Conventional Suburban Style	No contribution
31 Harley	c.1908	Federation Bungalow	Moderate contribution
32 Harley	c.1900	Federation Bungalow	Moderate contribution
33 Harley	c.1920	Federation Bungalow with Inter War	Moderate contribution
		California Bungalow elements	
36 Harley	c.1905	Federation Bungalow Moderate contribution	
38 Harley	c.1905	Federation Bungalow	Moderate contribution
39 Harley	c.1898	Federation Bungalow	Moderate contribution

¹ The architectural style applied to dwellings below are based on those outlined in *Identifying Australian Architecture* by *Apperly, Irving and Reynolds* and the City of Vincent Housing Style Guide.

Page | 10 of 31 CM D21/245

LOCAL PLANNING POLICY: CHARACTER RETENTION AREAS AND HERITAGE AREAS



4. HARLEY STREET LOCAL HOUSING OBJECTIVES

- Retention and conservation of the original Federation style dwellings;
- Protection and enhancement of existing streetscape character;
- Retention of the visual character of late nineteenth to early twentieth century residential development;
- Encourage a high standard of architectural and sustainable design solutions for additions to existing development and new development;
- Additions to existing development and new development is appropriately set back so as to maintain the visual prominence of the single storey streetscape when viewed from Harley Street;
- New development is to respond appropriately to the surrounding street context through:
 - consistent scale and bulk in relation to the original street pattern, maintaining front and side setback patterns;
 - built form that incorporates consistent physical built form elements without the requirement to mimic the style of the original character dwellings;
- The reinstatement and reconstruction of missing design elements to original building facades such a timber verandahs, decorative timber gables and the removal of render from original brickwork; and site features such as landscaping and front fences;
- Maintain the absence of and promote the removal of visually intrusive car storage structures and spaces and vehicular crossovers to the primary streetscape; and
- Maintain an open atmosphere of street frontage by ensuring front boundary fences are low and/or visually permeable.

5. DEVELOPMENT GUIDELINES FOR ALL DEVELOPMENT

Local Housing Objectives Pursuant to clause 7.3.1 (b) of the R-Codes, the following Local Housing Objectives augment or add to the listed sections of the R-Codes. For all development that is not subject to the R-Codes, the following apply as Design Principles.			Deemed to Comply Pursuant to clause 7.3.1 (a) of the R-Codes, the following provisions replace the Deemed to Comply requirements in the listed sections of the R-Codes. For all development that is not subject to the R-Codes, the following apply as Deemed-to-Comply provisions.		
		Street	Setbacks		
Augment 5.1.2 P2.1	Augment 6.1.3 P3	Dwellings should not detract from the streetscape by being set back too close or too far from the front boundary when compared with adjacent properties and the predominant streetscape character.	Replace 5.1.2 C2.1	Replace 6.1.3 C3.1	Ground floor street setbacks to be an average of the two directly adjoining properties on either side of the proposed development. First floor development shall not be located within 10 meters of the
New 5.1.2 P2.3	New 6.1.3 P3.1	First floor development is to be adequately setback to maintain the predominant single storey appearance of the streetscape.			primary street boundary; or First floor development shall not be visible from Harley Street when measured in accordance with 'Figure 2 – Line of Sight'.

Page | 11 of 31 CM D21/245

LOCAL PLANNING POLICY: CHARACTER RETENTION AREAS AND HERITAGE AREAS



Local Housing Objectives Pursuant to clause 7.3.1 (b) of the R-Codes, the following Local Housing Objectives augment or add to the listed sections of the R-Codes. For all development that is not subject to the R-Codes, the following apply as Design Principles.			provision listed sed	ant to clause is replace the ctions of the F to the R-Cod		des, the following requirements in the elopment that is not
		Lot Bound	lary Setba	acks		
Augment 5.1.3 P3.1	Augment 6.1.4 P4.1	Reduce impacts of building bulk on adjoining properties by maintaining a setback similar to any adjoining properties or the predominant development context while also complying with relevant overshadowing and visual privacy requirements.				
		Buildir	ng Height			
Augment 5.1.6 P6	Augment 6.1.2 P2	Building height that creates no adverse impact on the amenity of adjoining properties or the streetscape by maintaining similar features of adjoining properties or the streetscape in terms of scale and proportions. The plate height of new dwellings, particularly the portions in view from the street, should approximate the street's typical wall plate height to avoid an under scaled squat appearance. Note: The plate heights on Harley Street are typically around 40 courses, usually starting above limestone footings equal to the internal floor level.	New 5.1.6 C6.1	New 6.1.2 C2	wholly within the where no visible to the dwelling from the street. The addition of	Max allowable Heights for Two Storey Dwellings 7 metres 8 meters 10 metres vill be contained e roof space and e change is made s appearance front facing and gables to lofts to be storey for the

Page | 12 of 31 CM D21/245

LOCAL PLANNING POLICY: CHARACTER RETENTION AREAS AND HERITAGE AREAS



Local Housing Objectives Pursuant to clause 7.3.1 (b) of the R-Codes, the following Local Housing Objectives augment or add to the listed sections of the R-Codes. For all development that is not subject to the R-Codes, the following apply as Design Principles.			Deemed to Comply Pursuant to clause 7.3.1 (a) of the R-Codes, the following provisions replace the Deemed to Comply requirements in the listed sections of the R-Codes. For all development that is not subject to the R-Codes, the following apply as Deemed-to-Comply provisions.		
		Vehicul	ar Acces	s	
Augment 5.3.5 P5.1	Augment 6.3.5 P5	No crossovers to Harley Street unless the property has no other vehicular access opportunities.			
		Setback of Gara	ages and	Carports	
Augment 5.2.1	Augment 6.3.4	Maintain the absence of visually intrusive car storage facilities within the streetscape.	Replace 5.2.1 C1.1, C1.2 and C1.5		Carports, garages or hardstand car bays are to be located at the rear of the property where ROW access is available.
		Street S	urveillan	ce	
Augment 5.2.3 P3	Augment 6.2.1 P1.1	Buildings to be designed to encourage active use and actual surveillance of the front yard by including verandahs, porches or Outdoor Living Areas and by including	Replace 5.2.3 C3.1	Replace 6.2.1 C1.1	Ensure a front verandah is incorporated into the façade of new dwellings (at a minimum of 50% of the width of the front facade) with a useable minimum depth of 1.8 metres.
		habitable rooms at the front of the dwelling.	Replace 5.2.3 C3.2	Replace 6.2.1 C1.2	Incorporate habitable rooms to the front of the development with generous openings to provide street engagement and passive surveillance to the street.
		Street Wall	s and Fe	nces	
Augment 5.2.4 P4	Augment 6.2.2 P2	Ensure front boundary fences enhance the streetscape by being designed in the predominant style of the street and are low enough to retain views to dwellings and front gardens.	Replace 5.2.4 C4	Replace 6.2.2 C2	a) The maximum height of new fences facing the street is to be 1.2 metres above the adjacent footpath level; b) The maximum height of any solid portion of a new fence is to be 500mm above the adjacent footpath level. The remaining portion is to be a minimum of 40% visually permeable; c) The maximum height of fence piers with decorative capping to be 1.8 metres above the adjacent footpath level; and d) Maximum width of piers to be 470mm; or e) The maximum height of new
					fences facing the street is to be 1.8 metres above the adjacent footpath level;

Page | 13 of 31 CM D21/245

LOCAL PLANNING POLICY: CHARACTER RETENTION AREAS AND HERITAGE AREAS



Local Housing Objectives Pursuant to clause 7.3.1 (b) of the R-Codes, the following Local Housing Objectives augment or add to the listed sections of the R-Codes. For all development that is not subject to the R-Codes, the following apply as Design Principles.			Deemed to Comply Pursuant to clause 7.3.1 (a) of the R-Codes, the following provisions replace the Deemed to Comply requirements in the listed sections of the R-Codes. For all development that is not subject to the R-Codes, the following apply as Deemed-to-Comply provisions.		
					f) The maximum height of any solid portion of a new fence is to be 750mm above the adjacent footpath level. The remaining portion is to be a minimum of 80% visually permeable; and g) The maximum height of fence piers with decorative capping to be 2.0 metres above the adjacent footpath level; or h) Fencing types as illustrated in the diagrams below are permitted. Variations to the examples indicated below may be supported where it can be demonstrated that they are compatible with the existing fence styles in the street.
		General Bu	ilding De	sign	,
New 5.4.6 P6.1	New 6.2.4 P4.3	The roof of a building is to be designed so that it is similar to the existing streetscape character.	New 5.4.6 C6.1	Pursuant to 6.2.4 C4	Roof pitch of ground and upper storeys of between 30 and 40 degrees, with 35 to 45 degree pitches to gables where it can be viewed from the street.
New 5.4.6 P6.2	New 6.2.4 P4.4	New buildings must respond to the prevailing surrounding character and ensure unsympathetic contrasts in scale, mass and materials are avoided.	New 5.4.6 C6.2	Pursuant to 6.2.4 C4	New dwellings' floor levels match, or mediate between, properties on both sides of the proposed dwelling. Floor levels of the original dwellings in Harley Street are raised approximately 300 - 500mm above footpath level, which assists to define the verandah area and provide additional privacy as views into front rooms are obscured.
New 5.4.6 P6.3	New 6.2.4 P4.5	Each street facing window should have a style that suits the predominant character of the street and the architectural style of the proposed dwelling.	New 5.4.6 C6.3	Pursuant to 6.2.4 C4	Street facing windows have a height of at least 1.6 times their width.
New 5.4.6 P6.4	New 6.2.4 P4.6	Additions visible from the street should be compatible with and respectful of the existing dwelling and the predominant character of the existing dwellings within the street.	New 5.4.6 C6.4	Pursuant to 6.2.4 C4	Additions to existing buildings will only be supported where they are located behind the original facade and set back so that the existing front building and roof form remains the dominant feature to the street.

Page | 14 of 31 CM D21/245

LOCAL PLANNING POLICY: CHARACTER RETENTION AREAS AND HERITAGE AREAS



Local Housing Objectives

Pursuant to clause 7.3.1 (b) of the R-Codes, the following
Local Housing Objectives augment or add to the listed
sections of the R-Codes. For all development that is not
subject to the R-Codes, the following apply as Design
Principles.

Demolition

Applications for development approval should
maintain the front façade of a contributing dwelling.

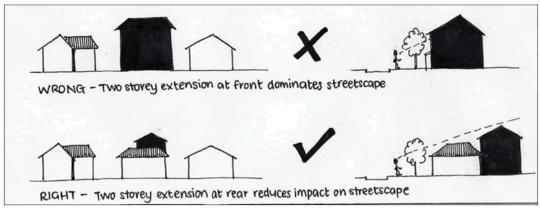


Figure 2 - Line of Sight

Page | 15 of 31 CM D21/245

LOCAL PLANNING POLICY: CHARACTER RETENTION AREAS AND HERITAGE AREAS



6. RECOMMENDED FENCING STYLES FOR HARLEY STREET













Page | 16 of 31 CM D21/245

LOCAL PLANNING POLICY: CHARACTER RETENTION AREAS AND HERITAGE AREAS



APPENDIX 3: CARR STREET GUIDELINES

These guidelines are to be read in conjunction with the City's Policy 7.5.15 – Character Retention Areas and Heritage Areas.



Figure 1 - Carr Street Character Retention Area

1. PURPOSE

These guidelines have been adopted for the purpose of preserving and enhancing the established neighbourhood character and amenity of Carr Street, while allowing for new development that meets the changing needs of the community.

The guidelines:

- 1. Provide a basis for the control of all development within Carr Street including new dwellings and additions/alterations to existing buildings;
- 2. Replace the deemed to comply requirements and/or provide additional deemed to comply requirements in relation to certain elements of the R-Codes.

2. CARR STREET LOCAL HOUSING OBJECTIVES

- Retention and conservation the original Federation and Interwar Bungalow style dwellings;
- Protection and enhancement of existing streetscape character;
- Retention of the visual character of late nineteenth to early twentieth century residential development;
- Encourage a high standard of architectural and sustainable design solutions for additions to existing buildings and the development of new buildings;
- Additions to existing buildings and new dwellings are appropriately setback so as to maintain the visual prominence of the single storey streetscape when viewed from Carr Street;
- New development is to respond appropriately to the surrounding street context through:
 - consistent scale and bulk in relation to the original street pattern, maintaining front and side setback patterns;

Page | 17 of 31 CM D21/245

LOCAL PLANNING POLICY: CHARACTER RETENTION AREAS AND HERITAGE AREAS



- built form that incorporates consistent physical built form elements without the requirement to mimic the style of the original character dwellings;
- The reinstatement and reconstruction of missing design elements to original building facades such a timber verandah, decorative timber gables and the removal of paint and render from original brickwork;
- Maintain the absence of visually intrusive car storage structures and spaces and vehicular crossovers to the primary streetscape; and
- Maintain an open street frontage by ensuring front boundary fences are low and/or visually permeable.

3. DEVELOPMENT GUIDELINES FOR ALL BUILDINGS

Local Housing Objectives			Deemed to Comply			
Pursuant to clause 7.3.1 (b) of the R-Codes, the following Local Housing Objectives augment or add to the listed sections of the R-Codes. For all development that is not subject to the R- Codes, the following apply as Design Principles.			provisions replace the Deemed to Comply requirements in the listed sections of the R-Codes. For all development that is not subject to the R-Codes, the following apply as Deemed-to-Comply provisions.			
		Street S	Setbacks			
Augment 5.1.2 P2.1	Augment 6.1.3 P3 New 6.1.3 P3.1	Dwellings should not detract from the streetscape by being set back too close or too far from the front boundary when compared with adjacent properties or the predominant streetscape character. First floor development is to be adequately setback to maintain the predominant single storey appearance of the streetscape.	Replace 5.1.2 C2.1	Replace 6.1.3 C3.1	Ground floor street setbacks to be an average of the two directly adjoining properties on either side of the proposed development. First floor development shall not be located within 4 meters of the ground floor primary street setback; or First floor development shall not be visible from Carr Street when measured in accordance with 'Figure 2 – Line of Sight'.	
		Lot Bounda	ary Setbacks			
Augment 5.1.3 P3.1	Augment 6.1.4 P4.1	Reduce impacts of building bulk on adjoining properties by maintaining a setback similar to any adjoining properties or the predominant development context while also complying with relevant overshadowing and visual privacy requirements.				

Page | 18 of 31 CM D21/245

LOCAL PLANNING POLICY: CHARACTER RETENTION AREAS AND HERITAGE AREAS



Housing C the R-Code	clause 7.3.1 (l Objectives aug es. For all deve	busing Objectives b) of the R-Codes, the following Local ment or add to the listed sections of elopment that is not subject to the R- ng apply as Design Principles.	provisions listed section	t to clause 7.3 replace the Do ons of the R-C o the R-Codes	ned to Comply .1 (a) of the R-Code eemed to Comply ro Codes. For all devel , the following appl nply provisions.	es, the following equirements in opment that is	the not
		Buildin	g Height				
Augment 5.1.6 P6	Augment 6.1.2 P2	Building height that creates no adverse impact on the amenity of adjoining properties or the streetscape by maintaining similar features of adjoining properties or the streetscape in terms of scale and proportions. The plate height of new dwellings, particularly the portions in view from the street, should approximate the street's typical wall plate height to avoid an under scaled squat appearance.	Replace 5.1.6 C6	Replace 6.1.2 C2	Minimum build fronting primare Maximum build Element Top of external wall (roof above) Top of external wall (concealed roof) Top of pitched roof	y street: 3m	
New 5.1.6 P6.1		Windows and gables are consistent with the existing dwellings in the street.	New 5.1.6 C6.1	New 6.1.2 C2.1	Loft additions where the development is contained wholly within the roof space and where there is no visible change to the dwellings appearance from the street.		
		Setback of Gara	ges and C	arports			
Augment 5.2.1 P5.1	Augment 6.3.4	Maintaining an absence of car parking facilities within the streetscape.	Replace 5.2.1 C1.1, C1.2 and C1.5		Carports, garages or hardstand car bays are to be located at the rear of the property where ROW access is available. Carports setback 500mm behind the front setback line where access is from the Primary Street.		s is
		Street Su	ırveillance				
Augment 5.2.3 P3	Augment 6.2.1 P1.1	Buildings to be designed to encourage active use and actual surveillance of the front yard by including verandahs, porches or Outdoor Living Areas and by including habitable rooms at the front of the dwelling.	Replace 5.2.3 C3.1	Replace 6.2.1 C1.1	A front veranda incorporated in new dwellings 50% of the wid façade) with a minimum depth	to the façade (at a minimur th of the fron useable	m t

Page | 19 of 31 CM D21/245

LOCAL PLANNING POLICY: CHARACTER RETENTION AREAS AND HERITAGE AREAS



Local Housing Objectives Pursuant to clause 7.3.1 (b) of the R-Codes, the following Local Housing Objectives augment or add to the listed sections of the R-Codes. For all development that is not subject to the R- Codes, the following apply as Design Principles.			Deemed to Comply Pursuant to clause 7.3.1 (a) of the R-Codes, the following provisions replace the Deemed to Comply requirements in the listed sections of the R-Codes. For all development that is not subject to the R-Codes, the following apply as Deemed-to-Comply provisions.		
		Street Walls	and Fend	es	
Augment 5.2.4 P4	Augment 6.2.2 P2	Ensure front boundary fences enhance the streetscape by being designed in the predominant style of the street and are low enough to retain views to dwellings and front gardens.	Replace 5.2.4 C4	Replace 6.2.2 C2	 a) The maximum height of new fences facing the street is to be 1.8 metres above natural ground level; b) The maximum height of any solid portion of a new fence is to be 750mm above natural ground level. The remaining portion is to be a minimum of 80% visually permeable; and c) The maximum height of fence piers with decorative capping to be 2.0 metres above natural ground level.
		General Bui	Iding Desi	gn	
New 5.4.6 P6.1	New 6.2.4 P4.3	The roof of a building is to be designed so that it is similar to the existing streetscape character.	New 5.4.6 C6.1	Pursuant to 6.2.4 C4	Roof pitch of ground and upper storeys of between 30 and 40 degrees, with 35 - 45 degree pitches to gables where it can be viewed from the street.
New 5.4.6 P6.2	New 6.2.4 P4.4	New buildings must respond to the prevailing surrounding character and ensure unsympathetic contrasts in scale mass and materials are avoided.	New 5.4.6 C6.2	Pursuant to 6.2.4 C4	New dwellings' floor levels match, or mediate between, properties on both sides of the proposed dwelling. Note: Floor levels of the original dwellings in Carr Street are raised approximately 300 - 500mm above footpath level, which assists to define the verandah area and provide additional privacy as views into front rooms are obscured.
New 5.4.6 P6.3	New 6.2.4 P4.5	Each street facing window should have a style that suits the predominant character of the street and the architectural style of the proposed dwelling.	New 5.4.6 C6.3	Pursuant to 6.2.4 C4	Street facing windows have a height of at least 1.6 times their width.
New 5.4.6 P6.4	New 6.2.4 P4.6	Additions visible from the street should be compatible with and respectful of the existing dwelling and the predominant character of the original dwellings within the street.	New 5.4.6 C6.4	Pursuant to 6.2.4 C4	Additions to existing buildings will only be supported where they are located behind the original façade and set back so that the original building and roof form remains the dominant feature to the street.

Page | 20 of 31

LOCAL PLANNING POLICY: CHARACTER RETENTION AREAS AND HERITAGE AREAS



Local Housing Objectives

ursuant to clause 7.3.1 (b) of the R-Codes, the following Lo Housing Objectives augment or add to the listed sections of the R-Codes. For all development that is not subject to the Codes, the following apply as Design Principles.

Deemed to Comply
Pursuant to clause 7.3.1 (a) of the R-Codes, the follow
ovisions replace the Deemed to Comply requirements
ted sections of the R-Codes. For all development that
subject to the R-Codes, the following apply as Deemed

Demolition

Application for development approval should maintain the front façade of the original dwelling.

Applications for development approval retain the original dwelling.2

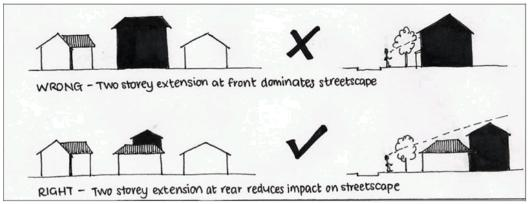


Figure 2 - Line of sight

Page | 21 of 31 CM D21/245

² Schedule 2, Part 7, Clause 61(1)(e) in the Planning and Development (Local Planning Schemes) Regulations 2015 does not require a development application for the demolition of a single house, ancillary dwelling, outbuilding, external fixture, boundary wall or fence, patio, pergola, veranda, garage, carport or swimming pool where the structure is not affected by heritage legislation. C7.4 has been included as the requirement in the Regulations may be removed and the provision could then be implemented.

LOCAL PLANNING POLICY: CHARACTER RETENTION AREAS AND HERITAGE AREAS



APPENDIX 4: JANET STREET HERITAGE AREA GUIDELINES

These guidelines are to be read in conjunction with the City's Policy 7.5.15 – Character Retention Areas and Heritage Areas.



Figure 1 - Janet Street Heritage Area

1. PURPOSE

These guidelines have been adopted for the purpose of preserving and enhancing the established neighbourhood character and amenity of Janet Street, while allowing for new development that meets the changing needs of the community.

The guidelines:

- Provide a basis for the control of all development within the Janet Street Character Retention Area including new buildings and additions/alterations to existing buildings;
- Replace the deemed to comply requirements and/or provide additional deemed to comply requirements in relation to certain elements of the R-Codes.

2. STATEMENT OF HERITAGE SIGNIFICANCE

Janet Street has moderate aesthetic value through its dominant display of single storey residences constructed in the Federation and Interwar style of architecture.

Janet Street has moderate historic value as an almost intact and cohesive example of a 20th century streetscape, with the residences that were predominantly built in the 1920's. It provides a good and rare historic record of the accommodation of people in this period.

Janet Street demonstrates a cohesive physical form in the public realm. The overall form, style, height, setback and selection of materials of the historic dwellings contribute to the uniformity of the streetscapes, providing a coherent character with varied levels of intactness.

Page | 22 of 31 CM D21/245

LOCAL PLANNING POLICY: CHARACTER RETENTION AREAS AND HERITAGE AREAS



3. RECORD OF PLACES

Property Address	Constructed (circa)	Architectural style	Level of Significance
1 Janet St	c1922	Interwar bungalow	Moderate Contribution
2 Janet St	c1924	Federation bungalow	Moderate Contribution
3 Janet St	c1922	Interwar bungalow	Moderate Contribution
4 Janet St	c1923	Federation bungalow	Moderate Contribution
5 Janet St	c1922	Interwar bungalow	Moderate Contribution
6 Janet St	c1923	Federation bungalow	Moderate Contribution
7 Janet St	c1922	Interwar bungalow	Moderate Contribution
8 Janet St	c1923	Interwar bungalow	Moderate Contribution
9 Janet St	c1921	Interwar bungalow	Moderate Contribution
10 Janet St	c1923	Federation bungalow	Moderate Contribution
11 Janet St	c1921	Interwar bungalow	Moderate Contribution
12 Janet St	c2009	Contemporary dwelling	No Contribution
13 Janet St	c1921	Interwar bungalow	Moderate Contribution
14 Janey St	c1923	Federation bungalow	Moderate Contribution
15 Janet St	c1923	Interwar bungalow	Moderate Contribution

4. JANET STREET LOCAL HOUSING OBJECTIVES

- Retention and conservation of the original Federation style dwellings;
- Protection and enhancement of the existing streetscape character;
- Retention of the visual character of late nineteenth to early twentieth century residential development;
- Encouragement of a high standard of architectural and sustainable design solutions for additions to existing buildings and the development of new buildings;
- Ensuring additions to existing buildings and new dwellings are appropriately setback so as to maintain the visual prominence of the single storey streetscape when viewed from Janet Street;
- New development is appropriate in scale and bulk in relation to the original street pattern, maintaining front and side setback patterns;
- The reinstatement and reconstruction of missing design elements to original building facades such a timber verandah, decorative timber gables and the removal of render from original brickwork; and site features such as landscaping and front fences;
- Maintain the absence of and promote the removal of visually intrusive car storage structures and spaces, and vehicular crossovers to the primary streetscape; and
- Maintain an open atmosphere of street frontage by ensuring front boundary fences are low and/or visually permeable.

5. DEVELOPMENT GUIDELINES FOR ALL BUILDINGS

Local Housing Objectives Pursuant to clause 7.3.1 (b) of the R-Codes, the following Local Housing Objectives augment or add to the listed sections of the R-Codes. For all development that is not subject to the R-Codes, the following apply as Design Principles.			replace the the R-Codes	clause 7.3.1 (Deemed to Co s. For all deve	emed to Comply (a) of the R-Codes, the following provisions imply requirements in the listed sections of lopment that is not subject to the R-Codes, y as Deemed-to-Comply provisions.
Stre			eet Setbac	ks	
Augment 5.1.2 P2.1	Augment 6.1.3 P3	Dwellings should not detract from the streetscape by being set back too close or too far from the front boundary when compared with adjacent properties or the predominant streetscape character.	Replace 5.1.2 C2.1	Replace 6.1.3 C3.1	Ground floor street setbacks to be an average of the two directly adjoining properties on either side of the proposed development. First floor development shall not be located within 4 meters of the ground floor primary street setback; or

Page | 23 of 31 CM D21/245

LOCAL PLANNING POLICY: CHARACTER RETENTION AREAS AND HERITAGE AREAS



Pursuant to Local Hou sections of	clause 7.3.1 (sing Objective the R-Codes. the R-Codes,	sing Objectives b) of the R-Codes, the following s augment or add to the listed For all development that is not the following apply as Design inciples.	replace the l	clause 7.3.1 (a Deemed to Co s. For all devel	mply requirements	he following provision in the listed sections subject to the R-Code
New 5.1.2 P2.3	New 6.1.3 P3.1	First floor development is to be adequately setback to maintain the predominant single storey appearance of the streetscape.			First floor devel visible from Jar measured in ac 'Figure 2 – Line	cordance with
		Lot Bou	ındary Set	backs		
Augment 5.1.3 P3.1	Augment 6.1.4 P4.1	Reduce impacts of building bulk on adjoining properties by maintaining a setback similar to any adjoining properties or the predominant development context while also complying with relevant overshadowing and visual privacy requirements.				
		Bui	lding Heig	ht		
Augment 5.1.6 P6.1	Augment 6.1.2 P2	Building height that creates no adverse impact on the amenity of adjoining properties or the streetscape by maintaining similar features of adjoining properties or the streetscape in terms of scale and proportions. The plate height of new dwellings, particularly the portions in view from the street, should approximate the street's typical wall plate height to avoid an under scaled squat appearance.	Replace 5.1.6 C6	Replace 6.1.2 C2	Minimum buildi primary street: Maximum buildi Element Top of external wall (roof above) Top of external wall (concealed roof) Top of pitched roof	
New 5.1.6 P6.1		Windows and gables are consistent with the existing dwellings in the street.	New C6.1	New 6.1.2 C2.1	within the roof s there is no visib	where the contained wholly space and where ble change to the arance from the
		Setback of G	arages an	d Carports	8	
Augment 5.2.1 P5.1		Maintaining an absence of car parking facilities within the streetscape.	Replace 5.2.1 C1.1, C1.2 and C1.5		bays are to be	jes or hardstand ca located at the rear where ROW acces

Page | 24 of 31 CM D21/245

LOCAL PLANNING POLICY: CHARACTER RETENTION AREAS AND HERITAGE AREAS



Local Housing Objectives Pursuant to clause 7.3.1 (b) of the R-Codes, the following Local Housing Objectives augment or add to the listed sections of the R-Codes. For all development that is not subject to the R-Codes, the following apply as Design Principles.		Deemed to Comply Pursuant to clause 7.3.1 (a) of the R-Codes, the following provisions replace the Deemed to Comply requirements in the listed sections of the R-Codes. For all development that is not subject to the R-Codes, the following apply as Deemed-to-Comply provisions.			
					Carports setback 500mm behind the front setback line where access is from the Primary Street.
		Stree	t Surveilla	ince	
Augment 5.2.3 P3	Augment 6.2.1 P1.1	Buildings to be designed to encourage active use and actual surveillance of the front yard by including verandahs, porches or Outdoor Living Areas and by including habitable rooms at the front of the dwelling.	Replace 5.2.3 C3.1	Replace 6.2.1 C1.1	A front verandah is incorporated into the façade of new dwellings (at a minimum 50% of the width of the front façade) with a useable minimum depth of 1.8 metres.
	'	•	Valls and F	ences	
Augment 5.2.4 P4	Augment 6.2.2 P2	Ensure front boundary fences enhance the streetscape by being designed in the predominant style of the street and are low enough to retain views to dwellings and front gardens.	Replace 5.2.4 C4	Replace 6.2.2 C2	a) The maximum height of new fences facing the street is to be 1.2 metres above the adjacent footpath level; b) The maximum height of any solid portion of a new fence is to be 500mm above the adjacent footpath level. The remaining portion is to be a minimum of 40% visually permeable; c) The maximum height of fence piers with decorative capping to be 1.8 metres above the adjacent footpath level; and d) Maximum width of piers to be 470mm or e) The maximum height of new fences facing the street is to be 1.8 metres above the adjacent footpath level; f) The maximum height of any solid portion of a new fence is to be 750mm above the adjacent footpath level. The remaining portion is to be a minimum of 80% visually permeable; and g) The maximum height of fence piers with decorative capping to be 2.0 metres above the adjacent footpath level.

Page | 25 of 31 CM D21/245

LOCAL PLANNING POLICY: CHARACTER RETENTION AREAS AND HERITAGE AREAS



Local Housing Objectives Pursuant to clause 7.3.1 (b) of the R-Codes, the following Local Housing Objectives augment or add to the listed sections of the R-Codes. For all development that is not subject to the R-Codes, the following apply as Design Principles.			Deemed to Comply Pursuant to clause 7.3.1 (a) of the R-Codes, the following provisions replace the Deemed to Comply requirements in the listed sections of the R-Codes. For all development that is not subject to the R-Codes, the following apply as Deemed-to-Comply provisions.		
		General	Building [Design	
New 5.4.6 P6.1	New 6.2.4 P4.3	The roof of a building is to be designed so that it is similar to the existing streetscape character.	New 5.4.6 C6.1	Pursuant to 6.2.4 C4	Roof pitch between 30 and 40 degrees, with 35 - 45 degree pitches to gables where it can be viewed from the street.
New 5.4.6 P6.2	New 6.2.4 P4.4	New buildings must respond to the prevailing surrounding character and ensure unsympathetic contrasts in scale mass and materials are avoided.	New 5.4.6 C6.2	Pursuant to 6.2.4 C4	New dwellings' floor levels match, or mediate between, properties on both sides of the proposed dwelling. Note: Floor levels of the original dwellings in Janet Street are raised approximately 300mm above footpath level, which assists to define the verandah area and provide additional privacy as views into front rooms are obscured.
New 5.4.6 P6.3	New 6.2.4 P4.5	Each street facing window should have a style that suits the predominant character of the street and the architectural style of the proposed dwelling.	New 5.4.6 C6.3	Pursuant to 6.2.4 C4	Street facing windows have a height of at least 1.6 times their width.
New 5.4.6 P6.4	New 6.2.4 P4.6	Additions visible from the street should be compatible with and respectful of the existing dwelling and the predominant character of the original dwellings within the street.	New 5.4.6 C6.4	Pursuant to 6.2.4 C4	Additions to existing buildings will only be supported where they are located behind the original façade and set back so that the original building and roof form remains the dominant feature to the street.
Demolition					
	Applications for development approval should maintain the front façade of a contributing dwelling. Applications for development approval that retain the original dwelling are considered acceptable.				

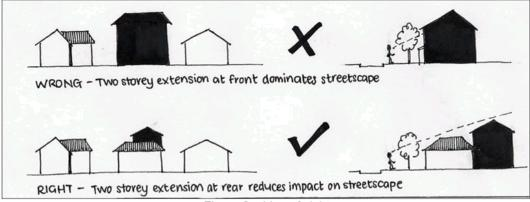


Figure 2 - Line of sight

Page | 26 of 31 CM D21/245

LOCAL PLANNING POLICY: CHARACTER RETENTION AREAS AND HERITAGE AREAS



APPENDIX 5 -THE BOULEVARDE AND MATLOCK STREET CHARACTER RETENTION GUIDELINES

These guidelines are to be applied to all development within the following areas:

Guideline Area				
1.	The Boulevarde – between Scarborough Beach Road and Anzac Road			
2.	Matlock Street - between Anzac Road and Britannia Road			

Table 1: Properties included in The Boulevarde and Matlock Street Character Retention Area

Application of the Guidelines

The Guidelines apply to development:

- 1. Where the dwelling is fronting the primary street within the guideline area; and
- 2. Is within the area that is visible from the primary street.

These guidelines are to be read in conjunction with the City's Policy 7.5.15 – Character Retention Areas and Heritage Areas, the City's Local Planning Scheme No. 2, the Residential Design Codes and Policy 7.1.1 – Built Form.

Statement of Character

The Guideline Area's prevailing character is summarised as follows:

- Significantly intact examples of early twentieth century residential development comprising modest, single storey dwellings constructed during the Interwar period;
- Development comprising predominately original dwelling form and style with consistent height and selection of materials;
- A high level of retained traditional details including street facing verandas, traditional pitched roof form, chimneys, vertical window articulation and traditional building materials;
- Front setbacks that are generally consistent, reinforcing the building edge and maintaining a consistent pattern of development, allowing view lines along the fronts of dwellings;
- Front gardens are generally low and open and would traditionally have been planted with shrubs and roses, with flowerbeds or low ground cover;
- Front fences are low and or visually permeable, generally with an absence of solid, obtrusive front fences; and
- New development is generally sympathetic to the form, bulk and scale of the original dwellings.

Development Objectives:

- Retention and conservation of original dwellings;
- Protection and enhancement of the original streetscape character;
- Retention of the visual character of the early twentieth century Interwar styles of architecture;
- Encourage a high standard of architectural and sustainable design solutions for new development and additions to existing development;
- New development that is visible from the street responds appropriately and complements and complements the surrounding streetscape through:
 - consistent scale and bulk in relation to the original street pattern, maintaining front and side setback patterns; and
 - built form that incorporates consistent physical built form elements of the prevailing character without the requirement to mimic the style of the original character dwellings.

Page | 27 of 31 CM D21/245

LOCAL PLANNING POLICY: CHARACTER RETENTION AREAS AND HERITAGE AREAS



- Development to the rear of a dwelling where not visible from the street may be contemporary in style, respecting the scale and bulk of the prevailing character;
- Maintain the absence of and promote the removal of visually intrusive car parking structures and vehicular crossovers to the primary streetscape; and
- Maintain an open atmosphere of street frontage by ensuring front boundary fences are low and/or visually permeable.

Local Housing Objectives	Deemed to Comply
Pursuant to Clause 7.3.1(b) of the Residential Design	Pursuant to Clause 7.3.1(a) of the Residential Design
Codes, the following Local Housing Objectives augment	Codes, the following provisions replace the Deemed to
the Design Principles of the Residential Design Codes as	Comply requirements of the Residential Design Codes
specified.	as specified.
1. Street Setbacks	
Augments Clause 5.1.2 P2.1 and P2.2	Replaces Clause 5.1.2 C2.1 i and ii and Clause 6.1.3
01.1	C1.1
The setbacks of dwellings should reflect the predominant	Ground floor primary street setbacks to be an average
streetscape pattern and be consistent with adjacent	of the two directly adjoining properties on either side of
properties.	the proposed development.
04.0	
O1.2	C1.2
First floor development is to be adequately setback to	Two storey development is to be setback a minimum of
maintain the predominant single storey appearance of	4m behind the predominant ground floor building line.
the streetscape.	
2. Lot Boundary Setbacks	T
Augments Clause 5.1.3 P3.1	
O2.1	
Reduce impacts of building bulk on adjoining properties	
by maintaining a setback similar to any adjoining	
properties or the predominant development context while	
also complying with relevant overshadowing and visual	
privacy requirements.	
3. Building Height	Daylana Olama F.4.C.OC
Augments Clause 5.1.6 P6	Replaces Clause 5.1.6 C6
Building height that creates no adverse impact on the	Dwellings shall be a maximum of two storeys and
amenity of adjoining properties or the streetscape by upholding similar features in terms of the prevailing bulk,	comply with the following heights:
scale and proportions of the existing streetscape.	- Top of outernal wall: 7 matres
scale and proportions of the existing streetscape.	Top of external wall: 7 metres Top of either description
03.2	Top of pitched roof: 10 metres
The wall height of new dwellings, particularly the portions	62.2
in view from the street, should approximate the street's	C3.2
typical wall height to avoid an under scaled squat	Loft additions must be contained wholly within the roof space and shall not result in a visible change to the
appearance.	dwelling's appearance from the street.
арреаганов.	dwelling's appearance from the street.
4. Garages and Carports	
Augments Clause 5.2.1 P1	Replaces Clause 5.2.1 C1.1, C1.2 and C1.5
04.1	C4.1
Carports and garages should be located so as to	Carports, garages or hardstand car parking bays are to
maintain the absence of car parking facilities within the	be located at the rear of the property where right of
streetscape.	way access is available.
•	
04.2	C4.2
Car parking facilities located within front setback areas	Garages shall be setback a minimum of 500mm behind
should ensure that the predominant character elements	the front building line where access is from the primary
of the dwelling are visible and unobstructed.	street.
-	
O4.3	C4.3

Page | 28 of 31 CM D21/245

LOCAL PLANNING POLICY: CHARACTER RETENTION AREAS AND HERITAGE AREAS



Car parking facilities that do not unduly impact the presentation of the dwelling to the streetscape.	Carports may be considered in front setback areas but only where no alternative location exists and a minimum setback of 1.5m from the primary street is maintained. Such carports shall not be fitted with any style of roller or tilt up panel door.
	C4.4 Where carports are considered appropriate in front setback areas, carports shall be open in style and allow an unobstructed view of the dwelling from the street.
	C4.5 Garages and carports must respect the existing dwellings' predominant colour, scale and materials and must be complementary and subservient to the dwelling.
	C4.6 Carports and garages shall have a maximum wall height of 2.7m.
	C4.7 Carports located within front setback areas shall have a maximum width of 5.5 metres (internal) or one-third the frontage of the lot, whichever is the lesser.
5. Street Surveillance	
Augments Clause 5.2.3 P3	Replaces Clause 5.2.3 C3.2
O5.1 Buildings to be designed to encourage active use and actual surveillance of the front yard by including verandahs, porches or outdoor living areas and by	C5.1 There must be at least one habitable room incorporated into the front elevation of the dwelling.
including habitable rooms at the front of the dwelling.	C5.2 Each habitable room facing the primary street must have at least one major opening with clear glazing and a clear view of the street and approach to the dwelling.
6. Street Walls and Fences	
Augments Clause 5.2.4 P4	Replaces Clause 5.2.4 C4
O6.1 New fences within the front setback area shall enhance the streetscape by being consistent in materials, style and colour of the original fences within the street.	C6.1 The maximum height of new fences within the front setback area is to be 1.2m above the adjacent footpath level;
O6.2 Front fences that are low and visually permeable in order to retain views to dwellings and front gardens.	C6.2 The maximum height of any solid portion of a new fence is to be 500mm above the adjacent footpath level. The remaining portion is to be a minimum 40% visually permeable;
	C6.3 The maximum height of fence piers with decorative capping is to be 1.8m above the adjacent footpath level; and
	C6.4 The maximum width of piers is to be 470mm.
	C6.5

Page | 29 of 31 CM D21/245

LOCAL PLANNING POLICY: CHARACTER RETENTION AREAS AND HERITAGE AREAS



The material(s) proposed include one or more of the following selected to reflect the predominate materials of fences within the Guideline Area:

- i. Timber pickets; or
- ii. Brick; or
- iii. Rendered masonry.

OR

C6 6

The maximum height of new fences within the front setback area is to be 1.8 metres above the adjacent footpath level;

C6.7

The maximum height of any solid portion of a new fence is to be 750mm above the adjacent footpath level. The remaining portion is to be a minimum of 80% visually permeable;

C6.8

The maximum height of fence piers with decorative capping is to be 2m above the adjacent footpath level; and

C6.9

The maximum width of piers is to be 470mm.

C6.10

The material(s) proposed include one or more of the following selected to reflect the predominate materials of fences within the Guideline Area:

- i. Timber pickets; or
- ii. Brick; or
- iii. Rendered masonry.

7. General Building Design

New Local Housing Objectives as per Clause 7.3.1(b) of the Residential Design Codes

07.1

New development is sympathetic to and complements the prevailing character, avoiding unsympathetic scale, mass and materials.

07.2

Additions visible from the street shall be compatible with and respectful of the existing dwelling and the predominant character of the existing streetscape.

07.3

Each street facing window should have a style that suits the predominant character of the street and the architectural style of the proposed dwelling.

07.4

The materials of any new dwellings as viewed from the street shall be consistent with the prevailing character.

07.5

The floor levels of new dwellings shall match or average the floor levels of dwellings on either side of the proposed dwelling.

07.6

The roof pitch for new carports and additions visible from the street is to be consistent and respectful of the existing dwelling's roof pitch and, for new buildings, consistent and respectful of the prevailing character.

Page | 30 of 31 CM D21/245

LOCAL PLANNING POLICY: CHARACTER RETENTION AREAS AND HERITAGE AREAS



07.7

Windows to the front façade of an upper storey addition shall reflect the shape and configuration of the original dwellings' windows when viewed from the primary street.

8. Landscaping

New Local Housing Objectives as per Clause 7.3.1(b) of the Residential Design Codes

08.1

Existing trees on a site, especially mature trees, to be preserved wherever possible.

08.2

The front setback area should be developed as a predominantly soft landscaped garden. The planting of low shrubbery and traditional open garden styles is encouraged.

OFFICE USE ONLY				
Responsible Officer	Manager Policy & Place			
Initial Council Adoption	22/09/2015			
Previous Title	Local Planning Policy 7.5.15 – Character Retention Areas and Heritage Areas			
Reviewed / Amended	12/12/2017, 1/05/2018, 23/03/2021			
Next Review Date	July 2022			

Page | 31 of 31 CM D21/245

LOCAL PLANNING POLICY: CHARACTER STREETS



Legislation / local law requirements	This Policy has been prepared under the provisions of Schedule 2, Part 2 and 3 of the <i>Planning and Development (Local Planning Schemes) Regulations 2015.</i>
Relevant delegations	16.1.1 Determination of various applications for development approval under the City's Local Planning Scheme
Related policies, procedures and supporting documentation	Nil

PART 1 - PRELIMINARY

PURPOSE

The purpose of this Policy is to:

- Establish a framework to identify areas within the City of Vincent that contain characteristics that are valued by the community; and
- Provide guidance on development in identified Character Streets and Heritage Areas.

OBJECTIVE

- To identify areas within the City that contain characteristics valued by the community to be known as Character Streets and/or Heritage Areas;
- To establish a planning and design framework to protect the streetscapes located within Character Streets and/or Heritage Areas;
- To ensure that new buildings and additions to existing buildings will be sympathetic to the unique character of the streetscape; and
- To distinguish between buildings within each Character Streets and/or Heritage Areas that contribute to the integrity of the streetscape and those which do not.

SCOPE

This Policy applies to:

- 1. The process used to identify and formally recognise Character Streets and Heritage Areas;
- 2. The identification and listing of development standards which will be used in assessing all development applications for properties within those Character Streets and Heritage Areas;
- Appendix 1 of this Policy applies to applications for development in the St Albans Avenue Character Street identified in Table 1 in Appendix 1;
- 4. Appendix 2 of this Policy applies to applications for development in the Harley Street Heritage Area identified on Figure 1 in Appendix 2;

Page | 1 of 31 CM D21/245

LOCAL PLANNING POLICY: CHARACTER STREETS



 Appendix 3 of this Policy applies to applications for development in the Carr Street Character Street identified on Figure 1 in Appendix 3;

- Appendix 4 of this Policy applies to applications for development in the Janet Street Character Street identified on Figure 1 in Appendix 4; and
- Appendix 5 of this Policy applies to applications for development in The Boulevarde and Matlock Street Character Street identified in Table 1 in Appendix 5.
- Appendix 6 of this Policy applies to applications for development in the Florence Street Character Street.
- 9. Appendix 7 of this Policy applies to applications for development in the Prospect Place Character
- Appendix 8 of this Policy applies to applications for development in the Hammond Street Character Street.

RELATIONSHIP TO OTHER DOCUMENTS

This Local Planning Policy forms part of the City of Vincent local planning policy framework. Where this Policy is inconsistent with the City's local planning scheme, the local planning scheme prevails. Where this Policy is inconsistent with an adopted Local Development Plan, Activity Centre Plan or Structure Plan, the adopted Local Development Plan, Activity Centre Plan or Structure Plan prevails.

Where this Policy is permitted to amend or replace the Deemed to Comply provisions under Clause 7.3.1(a) of the Residential Design Codes, the provisions of this Policy shall prevail. Where this Policy augments the Design Principles under Clause 7.3.1(b) of the Residential Design Codes by providing Local Housing Objectives, both the Design Principles of the Residential Design Codes and the Local Housing Objectives of this Policy shall apply.

Should a development application be submitted during the course of the City considering a Character Street for adoption, a development assessment shall not have regard to the advertised provisions. Anything not covered by the relevant guidelines contained in this policy are to be assessed as per the City's Built Form Policy (LPP 7.1.1).

Where this Policy is inconsistent with the provisions of another local planning policy the provisions of this Policy shall prevail.

Page | 2 of 31 CM D21/245

LOCAL PLANNING POLICY: CHARACTER STREETS



PART 2 - POLICY PROVISIONS

1. Development Standards

- 1.1. Applications for development that comply with the relevant 'Deemed to Comply' policy provisions and 'Local Housing Objectives' are considered to meet the Policy Objectives.
- 1.2 Applications for development that seek departure from the 'Deemed to Comply' policy provisions may be deemed to be acceptable where:
 - 1.2.1 The applicant applies for assessment, and provides adequate justification, against the relevant Design Principles of the R-Codes, Design Objectives, Local Housing Objectives, Policy Objectives and Objectives of the local planning scheme; and
 - 1.2.2 The application obtains the support of the City's Design Advisory Committee where the City determines it to be necessary.
- 1.3 The City will assess and determine at its discretion that the same or better outcome will be achieved than would have been provided by the 'Deemed to Comply' criteria.
- 1.4 Applications for development shall include a contextual elevation showing the elevation of the proposed development and the existing development on the adjoining properties either side pursuant to Schedule 2, Part 8, Clause 63(1)(d) of the Planning and Development (Local Planning Schemes) Regulations 2015.

2. Character Street Nomination

- 2.1 A Character Street may include the following:
 - 2.1.1 A collection of no less than five adjoining buildings;
 - 2.1.2 A street block; or
 - 2.1.3 A part of, or whole suburb.
- 2.2 A Character Street may be nominated in writing by a member of the public or by the City.
- 2.3 The City will only proceed with the nomination of the Character Street where it is demonstrated by the nominee that owners of at least 40% of affected properties support proceeding with the nomination.

3. Consultation and Preparation of Guidelines

3.1 Following the successful nomination of a Character Street, the City will attend and undertake an assessment of the built form within the Street. The purpose of this assessment will be to inform an advertised Character Street Guidelines.

Page | 3 of 31 CM D21/245

LOCAL PLANNING POLICY: CHARACTER STREETS



3.2 The City may abandon the nomination at any time during this process if there is a prevailing view from the community that it no longer wishes to proceed.

4. Approval of the Guidelines

- 4.1 Once the draft Guidelines have been prepared, Administration will request that Council initiate formal consultation in accordance with the City's community consultation policy.
- 4.2 Following advertising, Council will be asked to approve, refuse or approve with modifications the Guidelines to be included as an appendix to this policy based on the submissions received.

5. Amendments to the Guidelines

- 5.1 The City may consider amending the Character Street Guidelines where it can be demonstrated that owners of at least 40% of the affected properties support the amendment(s).
- 5.2 Council must initiate formal consultation to advertise any amendment(s) in accordance with the City's community consultation policy.
- 5.3 Following advertising, Council will be asked to determine the amendment(s) on the basis of the submissions received.

6. Rescission of a Character Street

- 6.1 The City will only consider initiating the removal of a Character Street where it can be demonstrated that owners of at least 60% of the affected properties support their removal.
- 6.2 If supported, Council must initiate formal consultation to amend the policy to remove the Character Street in accordance with the City's community consultation policy.
- 6.3 Following advertising, Council will be asked to determine the amendment on the basis of the submissions received.

7. Heritage Areas

- 7.1 The City may consider designating a Heritage Area in accordance with Part 3 of Schedule 2 of the Planning and Development (Local Planning Schemes) Regulations 2015 in the following instances:
 - 7.1.1 Where a nomination has been received for a Character Street in accordance with (1) of this policy and the City is satisfied the area is suitably qualified to be designated as a Heritage Area following a Heritage Assessment;
 - 7.1.2 Where the City has undertaken a Heritage Assessment of any area and is satisfied it is suitably qualified to be designated as a Heritage Area following a Heritage Assessment.
- 7.2 If an area qualifies as a Heritage Area, the City will consult with affected landowners on the designation prior to making a recommendation to Council on whether to proceed in accordance with Part 3 of Schedule 2 of the Planning and Development (Local Planning Schemes) Regulations 2015.

Page | 4 of 31 CM D21/245

CITY OF VINCENT CHARACTER STREET GUIDELINES - FLORENCE STREET, WEST PERTH

The Florence Character Street has been recognised by the community and the council as making a positive contribution towards built character of the City. To help identify and celebrate this unique part of the City, this guideline has been put in place to guide and assist future development.

These guidelines are to be applied to development where the dwelling is fronting the primary street and/or is within an area that is visible from the primary street, within the following area:

Nos. 4 - 55 Florence Street (Inclusive)

The general objectives of development the subject of these guidelines are:

- · Retention and conservation of original dwellings;
- Protection and enhancement of existing streetscape character;
- Retention of the visual character of late nineteenth to early twentieth century residential development;
- Encourage a high standard of architectural and sustainable design solutions for new development and additions to existing development;
- New development that responds appropriately and complements the surrounding streets-cape through:
 - Consistent scale and bulk in relation to the original street pattern, maintaining front and side setback patterns; and
 - Built form that incorporates consistent physical built form elements without the requirement to mimic the style of the original character dwellings.
- Maintain the absence of and promote the removal of visually intrusive car parking structures and vehicular crossovers to the primary streetscape; and
- Maintain an open atmosphere of street frontage by ensuring front boundary fences are low and/or visually permeable.



CITY OF VINCENT CHARACTER STREET GUIDELINES - FLORENCE STREET, WEST PERTH

Statement of Character

The Florence Character Street is generally mixed in terms of built form, with excellent examples of character dwellings dating back from the turn of the century as well as some more recent additions to the streetscape which have included designs typical of that time.

With strong ties to the earliest European settlement within the Perth Metropolitan Region, development within this street should enhance the historic dwellings within the street and embrace dwelling designs which support the historic character of the precinct. While the character of the streetscape is somewhat damaged by inconsistent building typologies within the street, the area to the south of Florence street maintains strong built historic character.

Redevelopment should respect and complement the predominant character of the street. Additions and alterations that are visible from the street should respond to the key architectural features of the dwelling on the lot and adjoining character dwellings.



CITY OF VINCENT CHARACTER STREET GUIDELINES - FLORENCE STREET, WEST PERTH

How these guidelines differ from what is required under the City's Local Planning Policy No. 7.1.1 - Built Form

The Guidelines amend what is required under the City's current planning framework by:

- Reducing street setback requirements to minimise the impact of building bulk;
- Increasing building height to match the roof heights of character dwellings;
- Reducing front fence height requirements to maintain open street frontages;
- Ensuring roof pitches and architecture is compatible with the street;
- Increasing the setback requirements for carports and garages when viewed from the street.

The Guidelines do not affect provisions relating to demolition, whereby a development application is not required for demolition.

			D 1: 0 1	
Local Housing Objectives		Deemed to Comply		
Pursuant to Clause 7.3.1(b) of the Residential Design Codes, the fol-		Pursuant to Clause 7.3.1(a) of the Residential Design Codes, the fol-		
lowing Local Housing Objectives augment the Design Principles of the		lowing provisions replace the Deemed to Comply requirements of the		
Re	sidential Design Codes as specified.		Residential Design Codes as specified.	
1. Street setbacks				
Augments Clause 5.	.1.2 P2.1 and P2.2	Replac	ces Clause 5.1.2 C2.1 i and ii and Clause 6.1.3	
scape patter	of dwellings should reflect the predominant street- n and be consistent with adjacent properties.	C1.1	Ground floor primary street setbacks to be an average of the two directly adjoining properties on either side of the proposed development.	
	nant single storey appearance of the streetscape.	C1.2	Two storey development is to be located in the middle or rear third of the lot.	
2. Lot boundary set	backs			
Augments Clause 5	7.1.3 P3.1	Replac	ces Clause 5.1.6 C6	
maintaining predominan	acts of building bulk on adjoining properties by a setback similar to any adjoining properties or the t development context while also complying with rshadowing and visual privacy requirements.			

CITY OF VINCENT CHARACTER STREET GUIDELINES - FLORENCE STREET, WEST PERTH

Augn	nents Clause 5.1.6 P6	Replaces Clause 5.1.6 C6		
O3.1	Building height that creates no adverse impact on the amenity of adjoining properties or the streetscape by upholding similar features in terms of the prevailing bulk, scale and proportions of	C3.1	Dwellings shall be a maximum of two storeys and comply with the following heights:	
	the existing streetscape.		Top of external wall: 7 metres	
000	T	•	Top of concealed wall: 8 metres	
03.2	The wall height of new dwellings, particularly the portions in view from the street, should approximate the street's typical wall		Top of pitched roof: 10 metres	
	height to avoid an under scaled squat appearance.	C3.2	Loft additions must be contained wholly within the roof space and shall not result in a visible change to the dwelling's appear- ance from the street.	
4. Set	backs of Garages and Carports			
Augments Clause 5.2.1 P1		Replaces Clause 5.2.1 C1.1, C1.2 and C1.5		
O4.1	Carports and garages should be located so as to maintain the absence of car parking facilities within the streetscape.	C4.1	Carports, garages or hardstand car parking bays are to be located at the rear of the property where right of way access is available.	
04.2	Car parking facilities located within front setback areas should			
	ensure that the predominant character elements of the dwelling are visible and unobstructed.	C4.2	Garages shall be setback a minimum of 500mm behind the from building line where access is from the primary street.	
O4.3	Car parking facilities that do not unduly impact the presentation of the dwelling to the streetscape.	C4.3	Carports may be considered in front setback areas but only where no alternative location exists and a minimum setback of 1.5m from the primary street is maintained. Such carports shall not be fitted with any style of roller or tilt up panel door.	

CITY OF VINCENT CHARACTER STREET GUIDELINES - FLORENCE STREET, WEST PERTH

		C4.4	Where carports are considered appropriate in front setback areas, carports shall be open in style and allow an unobstructed view of the dwelling from the street.
		C4.5	Garages and carports must match the existing dwellings' predominant colour, scale and materials and must be complementary and subservient to the dwelling.
		C4.6	Carports and garages forward of the dwelling or within the front setback area shall have a maximum wall height of 2.7 metres.
		C4.7	Carports and garages located within front setback areas shall have a maximum width of 5.5 metres (internal) or one-third the frontage of the lot, whichever is the lesser.
5. Stre	eet surveillance		
Augn	nents Clause 5.2.3 P3	Repla	ces Clause 5.2.3 C3.2
O5.1	Buildings to be designed to encourage active use and actual surveillance of the front yard by including verandahs, porches or outdoor living areas and by including habitable rooms at the front of the dwelling.	C5.1	There must be at least one habitable room incorporated into the front elevation of the dwelling. Each habitable room facing the primary street must have at least one major opening with clear glazing and a clear view of the street and approach to the dwelling.

CITY OF VINCENT CHARACTER STREET GUIDELINES - FLORENCE STREET, WEST PERTH

Augments Clause 5.2.4 P4		Repla	Replaces Clause 5.2.4 C4	
O6.1	Ensure front boundary fences enhance the streetscape by being designed in the predominant style of the street.	C6.5	The maximum height of new street walls, street fences and gates facing the street is to be 1.8 metres above the adjacent footpath level.	
06.2	Front fences that are low and visually permeable in order to			
	retain views to dwellings and front gardens.	C6.6	The maximum height of any solid portion of a new street wall, street fence and gate is to be 750mm above the adjacent footpath level. The remaining portion is to be a minimum of 80% visually permeable.	
		C6.7	The maximum height of fence piers with decorative capping is to be 2 metres above the adjacent footpath level.	
		C6.8	The maximum width of piers is to be 470mm.	
		C6.9	The material(s) proposed include one or more of the following selected to reflect the predominate materials of fences within the Guideline Area: i. Timber pickets; or ii. Brick; or iii. Rendered masonry.	

CITY OF VINCENT CHARACTER STREET GUIDELINES - FLORENCE STREET, WEST PERTH

New Local Housing Objectives as per Clause 7.3.1(b) of the Residential Design Codes		Criteria deemed to satisfy Local Housing Objectives 07.1-07.5		
O7.1	New development is sympathetic to and complements the character of the existing dwellings within the streetscape.	C7.1	The built form of any new dwellings shall complement the style, scale and form of the dwellings within the existing streetscape.	
07.2	New development shall ensure that unsympathetic contrasts in scale, mass and materials are avoided.	C7.2	The materials of any new dwellings as viewed from the street shall be consistent with the prevailing materials of the streetscape.	
07.3	Additions visible from the street shall be compatible with and respectful of the existing dwelling and the predominant character of the existing streetscape.	C7.3	Additions to an existing dwelling when viewed from the street shat complement the architectural style, form, colour and materials of the existing dwelling. In the case that the existing dwelling is not an original dwelling, additions shall complement the architectural	
07.4	The roof of new dwellings is to be consistent with the predominant roof form in the existing streetscape in terms of scale and		style, form, colour and materials of the prevailing streetscape.	
07.5	pitch.	C7.4	The floor levels of new dwellings shall match or mediate between the floor levels of dwellings on either side of the proposed dwelling	
07.5	Each street facing window should have a style that suits the predominant character of the street and the architectural style of the proposed dwelling.	C7.5	The roof pitch of new dwellings or upper storey additions is to be between 30 degrees and 40 degrees.	
		C7.6	Street facing windows shall have a height of at least 1.6 times thei width.	
		C7.7	Windows to the front façade of an upper storey addition shall reflect the shape and configuration of the original dwellings' windows when viewed from the primary street.	

CITY OF VINCENT CHARACTER STREET GUIDELINES - PROSPECT PLACE, WEST PERTH

The Prospect Character Street has been recognised by the community and the council as making a positive contribution towards built character of the City. To help identify and celebrate this unique part of the City, this guideline has been put in place to guide and assist future development.

These guidelines are to be applied to development where the dwelling is fronting the primary street and/or is within an area that is visible from the primary street, within the following area:

Nos. 2 - 22 Prospect Place (Inclusive)

The general objectives of development the subject of these guidelines are:

- Retention and conservation of original dwellings;
- Protection and enhancement of existing streetscape character;
- Retention of the visual character of late nineteenth to early twentieth century residential development;
- Encourage a high standard of architectural and sustainable design solutions for new development and additions to existing development;
- New development that responds appropriately and complements the surrounding streets-cape through:
 - Consistent scale and bulk in relation to the original street pattern, maintaining front and side setback patterns; and
 - Built form that incorporates consistent physical built form elements without the requirement to mimic the style of the original character dwellings.
- Maintain the absence of and promote the removal of visually intrusive car parking structures and vehicular crossovers to the primary streetscape; and
- Maintain an open atmosphere of street frontage by ensuring front boundary fences are low and/or visually permeable.



CITY OF VINCENT CHARACTER STREET GUIDELINES - PROSPECT PLACE, WEST PERTH

Statement of Character

The Prospect Character Street is generally mixed in terms of built form, containing both original (pre 1950s) and more contemporary dwellings. While only four original dwellings ar present within the street, they are good examples of mid century development and dwellings which include many character elements which are important to the cultural history of the area.

With strong ties to the earliest European settlement within the Perth Metropolitan Region, development within this street should enhance the historic dwellings within the street and embrace dwelling designs which support the historic character of the precinct as a whole.

Redevelopment should respect and complement the predominant character of the street. Additions and alterations that are visible from the street should respond to the key architectural features of the dwelling on the lot and adjoining character dwellings.



CITY OF VINCENT CHARACTER STREET GUIDELINES - PROSPECT PLACE, WEST PERTH

How these Guidelines differ from what is required under the City's Local Planning Policy No. 7.1.1 - Built Form

The Guidelines amend what is required under the City's current planning framework by:

- Reducing street setback requirements to minimise the impact of building bulk;
- Increasing building height to match the roof heights of character dwellings;
- Reducing front fence height requirements to maintain open street frontages;
- Ensuring roof pitches and architecture is compatible with the street;
- Increasing the setback requirements for carports and garages when viewed from the street.

The Guidelines do not affect provisions relating to demolition, whereby a development application is not required for demolition.

Local Housing Objectives Pursuant to Clause 7.3.1(b) of the Residential Design Codes, the following Local Housing Objectives augment the Design Principles of the Residential Design Codes as specified. 1. Street setbacks	Deemed to Comply Pursuant to Clause 7.3.1(a) of the Residential Design Codes, the following provisions replace the Deemed to Comply requirements of the Residential Design Codes as specified.		
Augments Clause 5.1.2 P2.1 and P2.2	Replaces Clause 5.1.2 C2.1 i and ii and Clause 6.1.3		
 O1.1 The setbacks of dwellings should reflect the predominant street-scape pattern and be consistent with adjacent properties. O1.2 First floor development is to be adequately setback to maintain the predominant single storey appearance of the streetscape. 	 C1.1 Ground floor primary street setbacks to be an average of the two directly adjoining properties on either side of the proposed development. C1.2 Two storey development is to be located in the middle or rear third of the lot. 		
2. Lot boundary setbacks			
Augments Clause 5.1.3 P3.1	Replaces Clause 5.1.6 C6		
O2.1 Reduce impacts of building bulk on adjoining properties by maintaining a setback similar to any adjoining properties or the predominant development context while also complying with relevant overshadowing and visual privacy requirements.			

CITY OF VINCENT CHARACTER STREET GUIDELINES - PROSPECT PLACE, WEST PERTH

Augments Clause 5.1.6 P6		Replaces Clause 5.1.6 C6	
O3.1	Building height that creates no adverse impact on the amenity of adjoining properties or the streetscape by upholding similar features in terms of the prevailing bulk, scale and proportions of the existing streetscape.	C3.1	Dwellings shall be a maximum of two storeys and comply with the following heights: Top of external wall: 7 metres
		•	Top of concealed wall: 8 metres
O3.2	The wall height of new dwellings, particularly the portions in view from the street, should approximate the street's typical wall	•	Top of pitched roof: 10 metres
	height to avoid an under scaled squat appearance.	C3.2	Loft additions must be contained wholly within the roof space and shall not result in a visible change to the dwelling's appear- ance from the street.
4. Set	backs of Garages and Carports		
Augn	nents Clause 5.2.1 P1	Repla	ces Clause 5.2.1 C1.1, C1.2 and C1.5
O4.1	Carports and garages should be located so as to maintain the absence of car parking facilities within the streetscape.	C4.1	Garages shall be setback a minimum of 500mm behind the front building line where access is from the primary street.
04.2	Car parking facilities located within front setback areas should ensure that the predominant character elements of the dwelling are visible and unobstructed.	C4.2	Carports may be considered in front setback areas but only where no alternative location exists and a minimum setback of 1.5m from the primary street is maintained. Such carports shall not be fitted with any style of roller or tilt up panel door.
O4.3	Car parking facilities that do not unduly impact the presentation of the dwelling to the streetscape.		

CITY OF VINCENT CHARACTER STREET GUIDELINES - PROSPECT PLACE, WEST PERTH

		C4.3	Where carports are considered appropriate in front setback areas, carports shall be open in style and allow an unobstructed view of the dwelling from the street.	
		C4.4	Garages and carports must match the existing dwellings' predominant colour, scale and materials and must be complementary and subservient to the dwelling.	
		C4.5	Carports and garages forward of the dwelling or within the front setback area shall have a maximum wall height of 2.7 metres.	
		C4.6	Carports and garages located within front setback areas shall have a maximum width of 5.5 metres (internal) or one-third the frontage of the lot, whichever is the lesser.	
5. Stre	eet surveillance			
Augn	nents Clause 5.2.3 P3	Replaces Clause 5.2.3 C3.2		
O5.1	Buildings to be designed to encourage active use and actual surveillance of the front yard by including verandahs, porches or outdoor living areas and by including habitable rooms at the front of the dwelling.		There must be at least one habitable room incorporated into the front elevation of the dwelling. Each habitable room facing the primary street must have at least one major opening with clear glazing and a clear view of the street and approach to the dwelling.	
		<u> </u>		

CITY OF VINCENT CHARACTER STREET GUIDELINES - PROSPECT PLACE, WEST PERTH

Augments Clause 5.2.4 P4		Replaces Clause 5.2.4 C4	
O6.1	New fences within the front setback area shall enhance the streetscape by being consistent in materials, style and colour of the original fences within the street.	C6.5	The maximum height of new street walls, street fences and gates facing the street is to be 1.8 metres above the adjacent footpath level.
O6.2	Front fences that are low and visually permeable in order to retain views to dwellings and front gardens.	C6.6	The maximum height of any solid portion of a new street wall, street fence and gate is to be 750mm above the adjacent footpath level. The remaining portion is to be a minimum of 80% visually permeable.
		C6.7	The maximum height of fence piers with decorative capping is to be 2 metres above the adjacent footpath level.
		C6.8	The maximum width of piers is to be 470mm.
		C6.9	The material(s) proposed include one or more of the following selected to reflect the predominate materials of fences within the Guideline Area: i. Timber pickets; or ii. Brick; or iii. Rendered masonry.

CITY OF VINCENT CHARACTER STREET GUIDELINES - PROSPECT PLACE, WEST PERTH

New Local Housing Objectives as per Clause 7.3.1(b) of the Residential Design Codes		Criteria deemed to satisfy Local Housing Objectives 07.1-07.5	
07.1	New development is sympathetic to and complements the character of the existing dwellings within the streetscape.	C7.1	The built form of any new dwellings shall complement the style, scale and form of the dwellings within the existing streetscape.
07.2	New development shall ensure that unsympathetic contrasts in scale, mass and materials are avoided.	C7.2	The materials of any new dwellings as viewed from the street shabe consistent with the prevailing materials of the streetscape.
07.3	Additions visible from the street shall be compatible with and respectful of the existing dwelling and the predominant character of the existing streetscape.	C7.3	Additions to an existing dwelling when viewed from the street shall complement the architectural style, form, colour and mater als of the existing dwelling. In the case that the existing dwelling not an original dwelling, additions shall complement the archite
07.4	The roof of new dwellings is to be consistent with the predom-		tural style, form, colour and materials of the prevailing streetscap
	inant roof form in the existing streetscape in terms of scale and pitch.	C7.4	The floor levels of new dwellings shall match or mediate between the floor levels of dwellings on either side of the proposed dwellings on the proposed dwellings dwellings on the proposed dwellings
07.5	Each street facing window should have a style that suits the predominant character of the street and the architectural style		ing.
	of the proposed dwelling.	C7.5	The roof pitch of new dwellings or upper storey additions is to b between 30 degrees and 40 degrees.
		C7.6	Street facing windows shall have a height of at least 1.6 times th width.
		C7.7	Windows to the front façade of an upper storey addition shall reflect the shape and configuration of the original dwellings' wi dows when viewed from the primary street.

CITY OF VINCENT CHARACTER STREET GUIDELINES - HAMMOND STREET, WEST PERTH

The Hammond Character Street has been recognised by the community and the council as making a positive contribution towards built character of the City. To help identify and celebrate this unique part of the City, this guideline has been put in place to guide and assist future development.

These guidelines are to be applied to development where the dwelling is fronting the primary street and/or is within an area that is visible from the primary street, within the following area:

Nos. 3- 24 Hammond Street (Inclusive)

The general objectives of development the subject of these guidelines are:

- Retention and conservation of original dwellings;
- Protection and enhancement of existing streetscape character;
- Retention of the visual character of late nineteenth to early twentieth century residential development;
- Encourage a high standard of architectural and sustainable design solutions for new development and additions to existing development;
- New development that responds appropriately and complements the surrounding streets-cape through:
 - Consistent scale and bulk in relation to the original street pattern, maintaining front and side setback patterns; and
 - Built form that incorporates consistent physical built form elements without the requirement to mimic the style of the original character dwellings.
- Maintain the absence of and promote the removal of visually intrusive car parking structures and vehicular crossovers to the primary streetscape; and
- Maintain an open atmosphere of street frontage by ensuring front boundary fences are low and/or visually permeable.



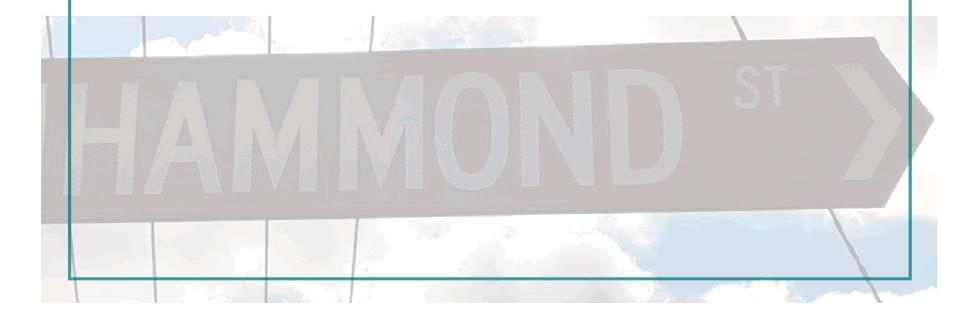
CITY OF VINCENT CHARACTER STREET GUIDELINES - HAMMOND STREET, WEST PERTH

Statement of Character

The Hammond Character Street, while generally mixed in terms of built form, contains some good examples of character dwellings dating back from the turn of the century as well as some more recent additions to the streetscape which have included designs typical of that time.

With strong ties to the earliest European settlement within the Perth Metropolitan Region, development within this street should enhance the historic dwellings within the street and embrace dwelling designs which support the historic character of the precinct. While the character of the streetscape is somewhat impacted by inconsistent building typologies within the street, original dwellings such as those at 17 and 4 Hammond Street are key to reflecting the historic character of the area.

Redevelopment should respect and complement the predominant character of the street. Additions and alterations that are visible from the street should respond to the key architectural features of the dwelling on the lot and adjoining character dwellings.



CITY OF VINCENT CHARACTER STREET GUIDELINES - HAMMOND STREET, WEST PERTH

Local Housing Objectives	Deemed to Comply		
Pursuant to Clause 7.3.1(b) of the Residential Design Codes, the fol-	Pursuant to Clause 7.3.1(a) of the Residential Design Codes, the fol-		
lowing Local Housing Objectives augment the Design Principles of the Residential Design Codes as specified.	lowing provisions replace the Deemed to Comply requirements of the Residential Design Codes as specified.		
1. Street setbacks			
Augments Clause 5.1.2 P2.1 and P2.2	Replaces Clause 5.1.2 C2.1 i and ii and Clause 6.1.3		
 O1.1 The setbacks of dwellings should reflect the predominant street scape pattern and be consistent with adjacent properties. O1.2 First floor development is to be adequately setback to maintain the predominant single storey appearance of the streetscape. 	 C1.1 Ground floor primary street setbacks to be an average of the two directly adjoining properties on either side of the propose development. C1.2 Two storey development is to be located in the middle or rear third of the lot. 		
2. Lot boundary setbacks			
Augments Clause 5.1.3 P3.1	Replaces Clause 5.1.6 C6		
O2.1 Reduce impacts of building bulk on adjoining properties by maintaining a setback similar to any adjoining properties or the predominant development context while also complying with relevant overshadowing and visual privacy requirements.			

CITY OF VINCENT CHARACTER STREET GUIDELINES - HAMMOND STREET, WEST PERTH

Augments Clause 5.1.6 P6		Replaces Clause 5.1.6 C6	
O3.1	Building height that creates no adverse impact on the amenity of adjoining properties or the streetscape by upholding similar features in terms of the prevailing bulk, scale and proportions of	C3.1	Dwellings shall be a maximum of two storeys and comply with the following heights:
	the existing streetscape.	•	Top of external wall: 7 metres
		•	Top of concealed wall: 8 metres
O3.2	The wall height of new dwellings, particularly the portions in view from the street, should approximate the street's typical wall	•	Top of pitched roof: 10 metres
	height to avoid an under scaled squat appearance.	C3.2	Loft additions must be contained wholly within the roof space and shall not result in a visible change to the dwelling's appear- ance from the street.
4. Set	backs of Garages and Carports		
Augn	nents Clause 5.2.1 P1	Replaces Clause 5.2.1 C1.1, C1.2 and C1.5	
04.1	Carports and garages should be located so as to maintain the absence of car parking facilities within the streetscape.	C4.1	Carports, garages or hardstand car parking bays are to be located at the rear of the property where right of way access is available.
O4.2	Car parking facilities located within front setback areas should ensure that the predominant character elements of the dwelling are visible and unobstructed.	C4.2	Garages shall be setback a minimum of 500mm behind the front building line where access is from the primary street.
O4.3	Car parking facilities that do not unduly impact the presentation of the dwelling to the streetscape.	C4.3	Carports may be considered in front setback areas but only where no alternative location exists and a minimum setback of 1.5m from the primary street is maintained. Such carports shall not be fitted with any style of roller or tilt up panel door.

CITY OF VINCENT CHARACTER STREET GUIDELINES - HAMMOND STREET, WEST PERTH

		C4.4	Where carports are considered appropriate in front setback areas, carports shall be open in style and allow an unobstructed view of the dwelling from the street.
		C4.5	Garages and carports must match the existing dwellings' predominant colour, scale and materials and must be complementary and subservient to the dwelling.
		C4.6	Carports and garages forward of the dwelling or within the front setback area shall have a maximum wall height of 2.7 metres.
		C4.7	Carports and garages located within front setback areas shall have a maximum width of 5.5 metres (internal) or one-third the frontage of the lot, whichever is the lesser.
5. Stre	eet surveillance		
Augm	nents Clause 5.2.3 P3	Repla	ices Clause 5.2.3 C3.2
O5.1	Buildings to be designed to encourage active use and actual surveillance of the front yard by including verandahs, porches or outdoor living areas and by including habitable rooms at the	C5.1	There must be at least one habitable room incorporated into the front elevation of the dwelling.
	front of the dwelling.	C5.2	Each habitable room facing the primary street must have at least one major opening with clear glazing and a clear view of the street and approach to the dwelling.

CITY OF VINCENT CHARACTER STREET GUIDELINES - HAMMOND STREET, WEST PERTH

Augments Clause 5.2.4 P4		Repla	ces Clause 5.2.4 C4
O6.1	Ensure front boundary fences enhance the streetscape by being designed in the predominant style of the street.	C6.5	The maximum height of new street walls, street fences and gates facing the street is to be 1.8 metres above the adjacent footpath level.
06.2	Front fences that are low and visually permeable in order to		
	retain views to dwellings and front gardens.	C6.6	The maximum height of any solid portion of a new street wall, street fence and gate is to be 750mm above the adjacent footpath level. The remaining portion is to be a minimum of 80% visually permeable.
		C6.7	The maximum height of fence piers with decorative capping is to be 2 metres above the adjacent footpath level.
		C6.8	The maximum width of piers is to be 470mm.
		C6.9	The material(s) proposed include one or more of the following selected to reflect the predominate materials of fences within the Guideline Area: i. Timber pickets; or ii. Brick; or

CITY OF VINCENT CHARACTER STREET GUIDELINES - HAMMOND STREET, WEST PERTH

New Local Housing Objectives as per Clause 7.3.1(b) of the Residential Design Codes		Criteria deemed to satisfy Local Housing Objectives 07.1-07.5		
O7.1	New development is sympathetic to and complements the character of the existing dwellings within the streetscape.	C7.1	The built form of any new dwellings shall complement the style, scale and form of the dwellings within the existing streetscape.	
07.2	New development shall ensure that unsympathetic contrasts in scale, mass and materials are avoided.	C7.2	The materials of any new dwellings as viewed from the street shall be consistent with the prevailing materials of the streetscape.	
07.3	Additions visible from the street shall be compatible with and respectful of the existing dwelling and the predominant character of the existing streetscape.	C7.3	Additions to an existing dwelling when viewed from the street sh complement the architectural style, form, colour and materials of the existing dwelling. In the case that the existing dwelling is not an original dwelling, additions shall complement the architectura	
07.4	The roof of new dwellings is to be consistent with the predominant roof form in the existing streetscape in terms of scale and		style, form, colour and materials of the prevailing streetscape.	
	pitch.	C7.4	The floor levels of new dwellings shall match or mediate between the floor levels of dwellings on either side of the proposed dwell-	
07.5	Each street facing window should have a style that suits the predominant character of the street and the architectural style		ing.	
	of the proposed dwelling.	C7.5	The roof pitch of new dwellings or upper storey additions is to be between 30 degrees and 40 degrees.	
		C7.6	Street facing windows shall have a height of at least 1.6 times the width.	
		C7.7	Windows to the front façade of an upper storey addition shall reflect the shape and configuration of the original dwellings' wir dows when viewed from the primary street.	

CITY OF VINCENT CHARACTER STREET GUIDELINES - IVY STREET, WEST PERTH

The Ivy Character Street has been recognised by the community and the council as making a positive contribution towards built character of the City. To help identify and celebrate this unique part of the City, this guideline has been put in place to guide and assist future development.

These guidelines are to be applied to development where the dwelling is fronting the primary street and/or is within an area that is visible from the primary street, within the following area:

Nos. 2 - 23 Ivy Street (Inclusive)

The general objectives of development the subject of these guidelines are:

- Retention and conservation of original dwellings;
- Protection and enhancement of existing streetscape character;
- Retention of the visual character of late nineteenth to early twentieth century residential development;
- Encourage a high standard of architectural and sustainable design solutions for new development and additions to existing development;
- New development that responds appropriately and complements the surrounding streets-cape through:
 - Consistent scale and bulk in relation to the original street pattern, maintaining front and side setback patterns; and
 - Built form that incorporates consistent physical built form elements without the requirement to mimic the style of the original character dwellings.
- Maintain the absence of and promote the removal of visually intrusive car parking structures and vehicular crossovers to the primary streetscape; and
- Maintain an open atmosphere of street frontage by ensuring front boundary fences are low and/or visually permeable.



CITY OF VINCENT CHARACTER STREET GUIDELINES - IVY STREET, WEST PERTH

Statement of Character

The Ivy Character Street includes a mixed streetscape of dwelling types and styles, ranging from a heavily modified 1920s dwelling, 1980s grouped dwellings and more recent contemporary grouped housing. While the dwellings on the north side of the road maintain some visual connection with the street, the south side of the street has an inconsistent streetscape due to the lots on this side of Ivy Street facing towards Carr Street.

With strong ties to the earliest European settlement within the Perth Metropolitan Region, development within this street should enhance the historic dwellings within the street and embrace dwelling designs which support the historic character of the precinct as a whole.

Redevelopment should respect and complement the predominant character of the area. Additions and alterations that are visible from the street should respond to the key architectural features of the dwelling on the lot and adjoining character areas.



CITY OF VINCENT CHARACTER STREET GUIDELINES - IVY STREET, WEST PERTH

<u>Local Housing Objectives</u> Pursuant to Clause 7.3.1(b) of the Residential Design Codes, the following Local Housing Objectives augment the Design Principles of the Residential Design Codes as specified.	Deemed to Comply Pursuant to Clause 7.3.1(a) of the Residential Design Codes, the following provisions replace the Deemed to Comply requirements of the Residential Design Codes as specified.
1. Street setbacks	
Augments Clause 5.1.2 P2.1 and P2.2	Replaces Clause 5.1.2 C2.1 i and ii and Clause 6.1.3
scape pattern and be consistent with adjacent properties. O1.2 First floor development is to be adequately setback to maintain the predominant single storey appearance of the streetscape.	 C1.1 Ground floor primary street setbacks to be an average of the two directly adjoining properties on either side of the proposed development. C1.2 Two storey development is to be located in the middle or rear third of the lot.
2. Lot boundary setbacks	
Augments Clause 5.1.3 P3.1	Replaces Clause 5.1.6 C6
O2.1 Reduce impacts of building bulk on adjoining properties by maintaining a setback similar to any adjoining properties or the predominant development context while also complying with relevant overshadowing and visual privacy requirements.	

CITY OF VINCENT CHARACTER STREET GUIDELINES - IVY STREET, WEST PERTH

Augments Clause 5.1.6 P6		Replaces Clause 5.1.6 C6		
O3.1	Building height that creates no adverse impact on the amenity of adjoining properties or the streetscape by upholding similar features in terms of the prevailing bulk, scale and proportions of	C3.1	Dwellings shall be a maximum of two storeys and comply with the following heights:	
	the existing streetscape.		Top of external wall: 7 metres	
02.2	The well being the force of wellings and the continue in		Top of concealed wall: 8 metres	
U3.2	The wall height of new dwellings, particularly the portions in view from the street, should approximate the street's typical wall		Top of pitched roof: 10 metres	
	height to avoid an under scaled squat appearance.	C3.2	Loft additions must be contained wholly within the roof space and shall not result in a visible change to the dwelling's appear- ance from the street.	
4. Set	backs of Garages and Carports			
Augn	nents Clause 5.2.1 P1	Repla	ces Clause 5.2.1 C1.1, C1.2 and C1.5	
O4.1	Carports and garages should be located so as to maintain the absence of car parking facilities within the streetscape.	C4.1	Garages shall be setback a minimum of 500mm behind the fron building line where access is from the primary street.	
04.2	Car parking facilities located within front setback areas should ensure that the predominant character elements of the dwelling are visible and unobstructed.	C4.2	Carports may be considered in front setback areas but only where no alternative location exists and a minimum setback of 1.5m from the primary street is maintained. Such carports shall not be fitted with any style of roller or tilt up panel door.	
O4.3	Car parking facilities that do not unduly impact the presentation of the dwelling to the streetscape.		, , , , , , , , , , , , , , , , , , , ,	

CITY OF VINCENT CHARACTER STREET GUIDELINES - IVY STREET, WEST PERTH

		C4.3	Where carports are considered appropriate in front setback areas, carports shall be open in style and allow an unobstructed view of the dwelling from the street.
		C4.4	Garages and carports must match the existing dwellings' predominant colour, scale and materials and must be complementary and subservient to the dwelling.
		C4.5	Carports and garages forward of the dwelling or within the front setback area shall have a maximum wall height of 2.7 metres.
		C4.6	Carports and garages located within front setback areas shall have a maximum width of 5.5 metres (internal) or one-third the frontage of the lot, whichever is the lesser.
5. Stre	eet surveillance	<u> </u>	
Augm	nents Clause 5.2.3 P3	Repla	nces Clause 5.2.3 C3.2
O5.1	Buildings to be designed to encourage active use and actual surveillance of the front yard by including verandahs, porches or outdoor living areas and by including habitable rooms at the	C5.1	There must be at least one habitable room incorporated into the front elevation of the dwelling.
	front of the dwelling.	C5.2	Each habitable room facing the primary street must have at least one major opening with clear glazing and a clear view of the street and approach to the dwelling.

CITY OF VINCENT CHARACTER STREET GUIDELINES - IVY STREET, WEST PERTH

Augments Clause 5.2.4 P4		Repla	ces Clause 5.2.4 C4
O6.1	New fences within the front setback area shall enhance the streetscape by being consistent in materials, style and colour of the original fences within the street.	C6.5	The maximum height of new street walls, street fences and gates facing the street is to be 1.8 metres above the adjacent footpath level.
O6.2	Front fences that are low and visually permeable in order to retain views to dwellings and front gardens.	C6.6	The maximum height of any solid portion of a new street wall, street fence and gate is to be 750mm above the adjacent footpath level. The remaining portion is to be a minimum of 80% visually permeable.
		C6.7	The maximum height of fence piers with decorative capping is to be 2 metres above the adjacent footpath level.
		C6.8	The maximum width of piers is to be 470mm.
		C6.9	The material(s) proposed include one or more of the following selected to reflect the predominate materials of fences within the Guideline Area: i. Timber pickets; or ii. Brick; or iii. Rendered masonry.

CITY OF VINCENT CHARACTER STREET GUIDELINES - IVY STREET, WEST PERTH

New Local Housing Objectives as per Clause 7.3.1(b) of the Residential Design Codes		Criteria deemed to satisfy Local Housing Objectives 07.1-07.5	
O7.1	New development is sympathetic to and complements the character of the existing dwellings within the streetscape.	C7.1	The built form of any new dwellings shall complement the style, scale and form of the dwellings within the existing streetscape.
07.2	New development shall ensure that unsympathetic contrasts in scale, mass and materials are avoided.	C7.2	The materials of any new dwellings as viewed from the street shabe consistent with the prevailing materials of the streetscape.
O7.3	Additions visible from the street shall be compatible with and respectful of the existing dwelling and the predominant character of the existing streetscape.	C7.3	Additions to an existing dwelling when viewed from the street shall complement the architectural style, form, colour and mater als of the existing dwelling. In the case that the existing dwelling not an original dwelling, additions shall complement the architecture.
07.4	The roof of new dwellings is to be consistent with the predominant roof form in the existing streetscape in terms of scale and		tural style, form, colour and materials of the prevailing streetscap
	pitch.	C7.4	The floor levels of new dwellings shall match or mediate between the floor levels of dwellings on either side of the proposed dwellings.
O7.5	Each street facing window should have a style that suits the predominant character of the street and the architectural style		ing.
	of the proposed dwelling.	C7.5	The roof pitch of new dwellings or upper storey additions is to b between 30 degrees and 40 degrees.
		C7.6	Street facing windows shall have a height of at least 1.6 times the width.
		C7.7	Windows to the front façade of an upper storey addition shall reflect the shape and configuration of the original dwellings' wi dows when viewed from the primary street.

CITY OF VINCENT CHARACTER STREET GUIDELINES - STRATHCONA STREET, WEST PERTH

The Strathcona Character Street has been recognised by the community and the council as making a positive contribution towards built character of the City. To help identify and celebrate this unique part of the City, this guideline has been put in place to guide and assist future development.

These guidelines are to be applied to development where the dwelling is fronting the primary street and/or is within an area that is visible from the primary street, within the following area:

Nos. 1 - 15 Strathcona Street (Inclusive)

The general objectives of development the subject of these guidelines are:

- Retention and conservation of original dwellings;
- Protection and enhancement of existing streetscape character;
- Retention of the visual character of late nineteenth to early twentieth century residential development;
- Encourage a high standard of architectural and sustainable design solutions for new development and additions to existing development;
- New development that responds appropriately and complements the surrounding streets-cape through:
 - Consistent scale and bulk in relation to the original street pattern, maintaining front and side setback patterns; and
 - Built form that incorporates consistent physical built form elements without the requirement to mimic the style of the original character dwellings.
- Maintain the absence of and promote the removal of visually intrusive car parking structures and vehicular crossovers to the primary streetscape; and
- Maintain an open atmosphere of street frontage by ensuring front boundary fences are low and/or visually permeable.



CITY OF VINCENT CHARACTER STREET GUIDELINES - STRATHCONA STREET, WEST PERTH

Statement of Character

The Strathcona Character Street is generally consistent in terms of built form, with the majority of the dwellings being original to the street. This includes excellent examples of character dwellings dating back to the turn of the century which are predominately in good condition.

With strong ties to the earliest European settlement within the Perth Metropolitan Region, development within this street should enhance the historic dwellings within the street and embrace dwelling designs which support the historic character of the precinct. While the character of the street is impacted by more contemporary designed buildings, the presence of minimal carparking structures within the street setback area and consistent street setbacks enhances the overall built quality to the street.

Redevelopment should respect and complement the predominant character of the street. Additions and alterations that are visible from the street should respond to the key architectural features of the dwelling on the lot and adjoining character dwellings.



CITY OF VINCENT CHARACTER STREET GUIDELINES - STRATHCONA STREET, WEST PERTH

	Local Housing Objectives		Deemed to Comply
Pursuant to 0	Clause 7.3.1(b) of the Residential Design Codes, the fol-		rsuant to Clause 7.3.1(a) of the Residential Design Codes, the fol-
lowing Local H	Housing Objectives augment the Design Principles of the Residential Design Codes as specified.	lowi	ng provisions replace the Deemed to Comply requirements of the Residential Design Codes as specified.
1. Street setbac	cks		
Augments Clau	use 5.1.2 P2.1 and P2.2	Repla	aces Clause 5.1.2 C2.1 i and ii and Clause 6.1.3
scape pa	packs of dwellings should reflect the predominant street- attern and be consistent with adjacent properties. Or development is to be adequately setback to maintain dominant single storey appearance of the streetscape.	C1.1	Ground floor primary street setbacks to be an average of the two directly adjoining properties on either side of the proposed development. Two storey development is to be located in the middle or rear third of the lot.
2. Lot boundar	y setbacks	<u> </u>	
Augments Clau	use 5.1.3 P3.1	Repla	aces Clause 5.1.6 C6
maintair predom	impacts of building bulk on adjoining properties by ning a setback similar to any adjoining properties or the inant development context while also complying with a overshadowing and visual privacy requirements.		

CITY OF VINCENT CHARACTER STREET GUIDELINES - STRATHCONA STREET, WEST PERTH

Augments Clause 5.1.6 P6		Replaces Clause 5.1.6 C6		
O3.1	Building height that creates no adverse impact on the amenity of adjoining properties or the streetscape by upholding similar features in terms of the prevailing bulk, scale and proportions of the existing streetscape.	C3.1	Dwellings shall be a maximum of two storeys and comply with the following heights: Top of external wall: 7 metres	
	and amounty an action par		Top of concealed wall: 8 metres	
O3.2	The wall height of new dwellings, particularly the portions in view from the street, should approximate the street's typical wall		Top of pitched roof: 10 metres	
	height to avoid an under scaled squat appearance.	C3.2	Loft additions must be contained wholly within the roof space and shall not result in a visible change to the dwelling's appear- ance from the street.	
4. Set	backs of Garages and Carports			
Augn	nents Clause 5.2.1 P1	Repla	nces Clause 5.2.1 C1.1, C1.2 and C1.5	
O4.1	Carports and garages should be located so as to maintain the absence of car parking facilities within the streetscape.	C4.1	Carports, garages or hardstand car parking bays are to be located at the rear of the property where right of way access is available.	
O4.2	Car parking facilities located within front setback areas should ensure that the predominant character elements of the dwelling are visible and unobstructed.	C4.2	Garages shall be setback a minimum of 500mm behind the from building line where access is from the primary street.	
O4.3	Car parking facilities that do not unduly impact the presentation of the dwelling to the streetscape.	C4.3	Carports may be considered in front setback areas but only where no alternative location exists and a minimum setback of 1.5m from the primary street is maintained. Such carports shall not be fitted with any style of roller or tilt up panel door.	

CITY OF VINCENT CHARACTER STREET GUIDELINES - STRATHCONA STREET, WEST PERTH

orts are considered appropriate in front setback orts shall be open in style and allow an unobstructed dwelling from the street.	
d carports must match the existing dwellings' pre- olour, scale and materials and must be complemen- oservient to the dwelling.	
d garages forward of the dwelling or within the front a shall have a maximum wall height of 2.7 metres.	
d garages located within front setback areas shall imum width of 5.5 metres (internal) or one-third the the lot, whichever is the lesser.	
Replaces Clause 5.2.3 C3.2	
be at least one habitable room incorporated into the ion of the dwelling.	
ble room facing the primary street must have at least opening with clear glazing and a clear view of the pproach to the dwelling.	
or o	

CITY OF VINCENT CHARACTER STREET GUIDELINES - STRATHCONA STREET, WEST PERTH

Augments Clause 5.2.4 P4		Repla	ces Clause 5.2.4 C4
O6.1	Ensure front boundary fences enhance the streetscape by being designed in the predominant style of the street.	C6.1	The maximum height of new street walls, street fences and gates facing the street is to be 1.2 metres above the adjacent footpath level.
06.2	Front fences that are low and visually permeable in order to		
	retain views to dwellings and front gardens.	C6.2	The maximum height of any solid portion of a new street wall, street fence and gate is to be 500mm above the adjacent footpath level. The remaining portion is to be a minimum of 40% visually permeable.
		C6.3	The maximum height of fence piers with decorative capping is to be 1.8 metres above the adjacent footpath level.
		C6.4	The maximum width of piers is to be 470mm.
		C6.5	The material(s) proposed include one or more of the following selected to reflect the predominate materials of fences within the Guideline Area: i. Timber pickets; or ii. Brick; or iii. Rendered masonry.

CITY OF VINCENT CHARACTER STREET GUIDELINES - STRATHCONA STREET, WEST PERTH

New Local Housing Objectives as per Clause 7.3.1(b) of the Residential Design Codes		Criteria deemed to satisfy Local Housing Objectives 07.1-07.5	
07.1	New development is sympathetic to and complements the character of the existing dwellings within the streetscape.	C7.1	The built form of any new dwellings shall complement the style, scale and form of the dwellings within the existing streetscape.
07.2	New development shall ensure that unsympathetic contrasts in scale, mass and materials are avoided.	C7.2	The materials of any new dwellings as viewed from the street shall be consistent with the prevailing materials of the streetscape.
07.3	Additions visible from the street shall be compatible with and respectful of the existing dwelling and the predominant character of the existing streetscape.	C7.3	Additions to an existing dwelling when viewed from the street shat complement the architectural style, form, colour and materials of the existing dwelling. In the case that the existing dwelling is not an original dwelling, additions shall complement the architectural
07.4	The roof of new dwellings is to be consistent with the predominant roof form in the existing streetscape in terms of scale and		style, form, colour and materials of the prevailing streetscape.
07.5	pitch.	C7.4	The floor levels of new dwellings shall match or mediate between the floor levels of dwellings on either side of the proposed dwellings
O7.5	Each street facing window should have a style that suits the predominant character of the street and the architectural style of the proposed dwelling.	C7.5	The roof pitch of new dwellings or upper storey additions is to be between 30 degrees and 40 degrees.
		C7.6	Street facing windows shall have a height of at least 1.6 times thei width.
		C7.7	Windows to the front façade of an upper storey addition shall reflect the shape and configuration of the original dwellings' windows when viewed from the primary street.